APPENDED DOCUMENTS CONTAIN

TOPSECRET

CODEWORD MATERIAL

Declassified and approved for release by NSA on 02-13-2006 pursuant to E.O. 12958, as amended

NATIONAL SECURITY AGENCY
FORT GEORGE G. MEADE, MARYLAND

THIS DOCUMENT CONTAINS CODEWORD MATTERIAL

#### MEMORANDUM FOR THE RECORD

14 JANUARY 1965

SUBJECT: Chronology of Events of 18-20 September 1964 in the Gulf of Tonkin

- 1. The report forwarded herewith contains the events, in chronological order, surrounding the incident on 18 September involving the U. S. destroyers Edwards and Morton in the Gulf of Tonkin.
- 2. In-so-far as the SIGINT aspects of the actions are concerned, the report is as complete as the need for documentation of SIGINT involvement appeared to necessitate. Documentation presented by the non-SIGINT portions of this report is only as complete as DIRNSA's receipt of relevant messages allowed.

FOR THE CHIEF, B2:

DELMAR C. LANG LT. COL., USAF

CHIEF, B295

Copy to: DIR

D/DIR ADN

ADP

В

B2

B26

HQ NSAPAC

NSAPAC REP VIETNAM

NSAPAC REP JAPAN

SUSLO (M)

28 September 1964

# REVIEW OF THE DESOTO PATROL 16-20 September 1964

This report presents a resume' of intelligence developments and operational actions which were related to the Desoto Patrol in the Gulf of Tonkin,  $16-2\emptyset$  September 1964. A chronology of significant events is attached as an Appendix.

#### I. PLANNING

- A. CINCPAC-JCS Actions
- B. NSA Actions
- C. B2 In-House Actions

#### II. NORTH VIETNAMESE REACTION

- A. Summary and Background
- B. Surveillance

#### III. SIGINT SUPPORT

- A. Readiness Actions Implemented
- B. B2 Support to Washington Consumers

#### IV. OPERATIONAL PROBLEMS ENCOUNTERED

- A. Communications Outages
- B. Distribution of USN-467P Input

#### V. APPENDIX

Chronology of Significant Events

#### I. PLANNING

#### A. CINCPAC-JCS Actions

On 9 September, CINCPAC queried CINCPACFLT views regarding the resumption of the Desoto Patrol in the Gulf of Tonkin. CINCPACFLT responded with a proposed orbit for a five day, two destroyer patrol. CINCPAC forwarded this proposal to JCS recommending a three day patrol with an orbit no closer than 20 miles from the North Vietnamese coastline or 12 miles from the offshore islands. The JCS concurrence, to CINCPAC also established that in case of attack, both ships and aircraft were to fire upon the target(s) with intent to destroy; ships were authorized to pursue attacker(s) to within three miles of shore; aircraft were authorized hot pursuit of any target(s) they could firmly identify as having attacked the Desoto. Aircraft pursuits were authorized to overfly North Vietnam, Hainan Island and the Chinese Communist mainland, if necessary. The patrol was originally scheduled to commence on 14 September but was twice postponed due to adverse weather and the political crisis in South Vietnam and did not proceed from its first point (17-10N 107-43E) until 162336Z. The patrol was conducted by the USS Morton and the USS Edwards.

#### B. NSA Actions

On 11 September DIRNAVSECGRUPAC informed DIRNSA of plans for an intercept team, USN-467P, to be aboard the USS Morton. DIRNSA was also advised of those naval command which were to be included as addressees for SIGINT reports containing reactions to or reflections of the patrol.

Upon receipt of DIRNAVSECGRU's 11 September message, the Chief, B2O5 called a meeting of appropriate B2 and P2 personnel to discuss those actions which were necessary to ensure maximum SIGINT support to the Desoto patrol as well as to determine the desired SIGINT tasking. It was agreed that the problem would be approached in two phases: first, to provide SIGINT support to a routine patrol and second, to make preparations to permit prompt SIGINT reaction in the event of hostile actions against the patrol.

In the first phase, messages were released on 11 September alerting the appropriate field stations to the forthcoming patrol. The messages outlined priority intercept targets and provided additional routine technical support to such tasking. In addition, B2 drafted a message for P2 release to the JCS requesting action to provide Queen Bee Delta collection from an orbit in the Gulf of Tonkin during the

Desoto patrol. JCS concurr	ed in this proposal.	and
programs were	reviewed and it was conc	luded that all
planning information concer	ning these programs was	already being made
available to DIRNSA.		

DIRNSA requested that CINCPAC provide appropriate field stations with periodic position reports of the Desoto patrol in an effort to enhance SIGINT analytic efforts. However, CINCPAC was unable to comply in that the patrol was to be under EMCOM, a mode of radio silence.

In the second phase of DIRNSA support plans, in which the patrol was to be regarded as a potential target of hostile DRV or reactions, a 12 September message was sent to field stations reviewing the intercept/forwarding/reporting problems encountered during the 2/4 August Gulf incident. In this, B205 advised of operational and reporting procedures to be followed and also informed field stations of the latest available information on the track the Desoto patrol was to follow.

#### C. <u>In-House Actions</u>

In anticipation of a possible incident in the Gulf of Tonkin, B205 took numerous in-house actions in an effort to attain a posture of optimum preparedness. All technical, reporting and administrative data was assembled in a central location and the B2 Conference Room was readied for immediate conversion into an operational watch area. A stand-by crew, including analytic personnel, was placed on 24 hour alert and all appropriate personnel were briefed as to their duties should the necessity arise. Messages were prepared to cover any SIGINT Readiness condition that might be called-leaving only the date to be filled in, a signature, and the concurrence of ADP before release. B205 instituted a skeleton watch during the critical hours of the first evening of the patrol (16/17 September, local).

#### II. NORTH VIETNAMESE REACTIONS

#### A. Summary/Background

The patrol vessels arrived at point Alfa (17-10N 107-43E) at 162336Z (morning of 17 September, Gulf of Tonkin time) and then proceeded on a northerly track along the DRV coast. The vessels continued on course without incident but under sporadic tracking surveillance by shorebased DRV radar elements and/or visual observation by DRV naval/shipping/fishing entities. On the morning of

18 September, the patrol returned on track in the vicinity of point Delta (18-42N 107- E) and continued along their northerly track until the evening when the vessels retired some 50 mile seaward to their night steaming area. Later that evening (181220Z), in the vicinity of 18-35N 107-50E and again at 181337Z near 18-30N 106-52N, the patrol vessels took unidentified radar targets under fire. Following the shelling and early on the morning of 19 September the patrol vessels and fighter aircraft searched the area unsuccessfully for debris or other evidence of the previous night's action prior to continuing their patrol from approximately point Echo (19-23N 106-10E) southward to point Alfa.

In response to urgent JCS/CINCPAC queries the vessels reported their fire had been prompted by five radar targets which were closing despite warning shots. No visual observation of the "targets" was made, nor was there any evidence that any rounds or torpedoes were expended against the U.S. vessels. Again based on radar surveillance the U.S. vessels claimed hits on three of the targets.

#### B. Surveillance

The Desoto vessels arrived at point Alfa (17-10N 107-43E) at 162336Z and then proceeded on a northerly track along the DRV coast. The initial reflection of DRV awareness of the presence of U.S. ships in the Gulf of Tonkin was at 170045Z when Northern Fleet Headquarters, Port Wallut, reported that the U.S. Seventh Fleet's intentions were to move into the area close to the shore for the purpose of provoking the DRV.

The Desoto vessels came under radar surveillance at least as early as 170300Z. DRV Naval Radar tracking entities were noted at a moderately increased state of readiness during the period 17-19 September with some 327 messages noted, approximately 98 of which reflected the Desoto mission. Although two messages from Haiphong gave orders to "report continuously" on the enemy destroyers, tracking was both sporadic and erratic when compared to activity noted during the August patrol. Comparison of the patrol's known position with available tracking indicates that although discrepancies up to ten nautical miles were observed in some reports, overall, the September trackings appear to be somewhat more accurate than the August patrol.

Available messages indicate that throughout the	NSA25X3
patrol DRV naval entities were keenly aware and fairly accurately	
informed of the presence of the Desoto vessels. Fearing a South	

Vietnamese incursion and expecting a U.S. provocation, the DRV Navy was geared to repulse the "intruders". To this end, DRV Naval authorities continually admonished subordinate units to effect a high level of defensive preparedness, to institute alert condition one, and to camouflage their locations. There were no firm SIGINT reflections of hostile intent such as were observed during the August patrol.

#### III. SIGINT SUPPORT

NSA25X3

#### A. Readiness Actions Implemented

Approximately one hour and fifteen minutes after the USS Morton opened fire on closing targets, and approximately thirty minutes subsequent to B2O5's receipt of the CRITIC from COMNAVFORJAPAN, DIRNSA declared SIGINT READINESS BRAVO "OUTBOARD" at NSA and appropriate field stations covering the North Vietnamese problem. Within this same thirty minute span, the B2 operations center was fully operational.

	During the early morning hours of 19 September (local),
i	SIGINT reflected the movement of at least six jet fighters and a
·	transport aircraft from
1	
Z	In consideration of this and other unusual
	communications activity, DIRNSA extended SIGINT READINESS BRAVO
	"OUTBOARD" to additional field stations

Upon the termination of the patrol and when it became apparent that there were no firm indications of DRV/CHICOM actions, DIRNSA cancelled SIGINT READINESS BRAVO at 1805Z on 20 September.

#### B. <u>Washington Area Consumer Support</u>

Early in the morning on 18 September, prior to the USS Morton's shelling, DIA levied a telephonic requirement on B2 for a summary of DRV reactions to the Desoto patrol on 16-17 September. This information had been requested by General Wheeler. DIA requested response by 1500 local time. Despite the insuing activity, B2 met this requirement by both cable and SIGINT product prior to 1700 hours. The information was updated, per DIA request, the following morning.

At approximately 1045 on 18 September, a request was received from the Secretary of Defense for elaboration of certain SIGINT information relating to the incident. The Chief, B205 was

immediately dispatched to the Pentagon where he briefed the Director, DIA and his staff and later assisted in drafting a memorandum for the Secretary of Defense. From there he went to CIA where he briefed General Carter on his activities at the Pentagon.

Throughout the period of 18-20 September the B2 Operations Center was in almost constant telephone contact with both DIA, JCS, JRC and the SECDEF Watch officer, responding to queries and apprising them of all SIGINT developments as they occurred. All requirements which necessitated written responses were prepared in the most expeditious manner possible and disseminated to the requestor by message or by courier. Where practicable, these responses were immediately followed-up with serialized product to the community.

In addition, throughout 18-20 September B2 maintained senior analysts and linguists on board at all times to monitor field translations, technical data, etc. with an eye toward accuracy and presentation and to ensure further dissemination to appropriate consumers if required.

The prompt NSA reaction that this effort permitted is well evidenced in the following example. On 20 September, USN-27 issued a CRITIC to the effect that an attack by DRV naval elements upon the Desoto patrol was possible that evening. Within two hours of the time of intercept, the B2 Operations Center had received the relevant technical data, retranslated and interpreted it and issued an amplifying product to the intelligence community which clarified the original CRITIC pointing out that the DRV concern pointed equally as well to the possibility of an attack on South Vietnamese "raiders" as it did to an attack on the Desoto patrol.

#### IV. OPERATIONAL DEVELOPMENTS ENCOUNTERED

#### A. Communications Outages

SIGINT Readiness Bravo Outboard was implemented during a period when CRITICOM circuits were overloaded and a backlog existed at several stations. The additional load of high precedence traffic, equipment failure, and poor atmospheric conditions resulted in unusually difficult communications problems.

Throughout the period of the Readiness, B2 was plauged with non-receipt of or excessive delays in the arrival of badly needed product and technical material. Washington Consumers were also

concerned about the lack of timely SIGINT input. In some instances IMMEDIATE items took as long as 27 hours to reach Washington and FLASH items took 6-7 hours.

In exploring the problem, B2 contacted the T1 Duty Officer and was informed of the general deterioration of communications. With the details then available, B2 was in a position to advise local consumers on the matter on a continuing basis. In addition, B2 brought the situation to the attention of the Director and ADP. Subsequent action resulted in the declaration of a "minimize" condition in an attempt to alleviate the situation.

#### B. <u>Distribution of USN-467P Input</u>

The manner in which USN-467P reported significant intelligence gleaned from their intercept has caused considerable concern. The problem lies in the fact that while the platform had no SIGINT reporting responsibilities per se it did forward certain intelligence items to selected consumers, i. e., DIA, JCS and Naval commands. While the items reported were relevant to the platform's role of direct support of the patrol vessel, and were therefore of direct interest to the addressees selected, it prompted CIA and the White House to form the opinion that DIA was getting information they weren't.

Fortunately the case in point was explainable because of the communications difficulties, however, future platforms must have more definitive reporting instructions and the necessary mechanics clearly established to avoid any further instances of this nature.

#### INTRODUCTION

The following report presents a chronological summary of the events surrounding the 18-20 September Desoto Patrol incident involving two U. S. destroyers, the U.S.S. Edwards and the U.S.S. Morton, on patrol in the Gulf of Tonkin.

Desoto Patrols, accomplished to assert the right of U. S. vessels to patrol in international waters and for the purpose of collecting intelligence, were established in April 1962 and have operated since in waters off the China and North Vietnam coastlines.

In this instance, the U.S.S. Morton had a SIGINT collection team aboard
designated USN-467P. The team included one manual Morse position. one radio-
telephone position, and one combined manual Morse/radio-telephone
position. The personnel complement included both Chinese and Vietnamese linguists.
The team's primary mission was to provide immediate support to the patrol itself,
and secondarily to intercept PRV communications in accordance with tasking
provided by DIRNSA.
NSA25X3
DIDNIGA - 1 A A

DIRNSA plans for support of the Desoto Patrol were in two phases. One phase delt with the patrol under routine circumstances, provided relevant SIGINT tasking instructions and necessary procedures for continued technical support for the period when the patrol would be in progress. The other phase regarded the patrol as a potential target for hostile North Vietnamese or actions. To cover that contingency, instructions were issued which specified the intercept, forwarding and reporting procedures to be implemented in the event of an incident.

In reading the following report it may be helpful to bear in mind that messages originated by CTF 77 were from the task force commander of the Seventh Fleet; those messages from the patrol were designated CTG 77.6.6. USN-414T, indicated as the originator on some messages, was a Marine contingent at USM-626J (Phu Bai, South Vietnam) charged, in conjunction with USM-626J, with the collection, processing and reporting of North Vietnamese naval communications. It should also be borne in mind that, aside from the SIGINT information which is as complete as the purpose of this report appeared to require, this report is based solely on that information available to NSA and does not purport to contain all relevant non-SIGINT information.

HANDLE VIA COMINT CHANNELS ONLY

#### CHRONOLOGY - SEPTEMBER 1964 DESOTO PATROL IN THE GULF OF TONKIN

Ø9Ø429Z CINCPACFLT submitted a proposal to CINCPAC for a two-destroyer Descto Patrol in the Gulf of Tonkin. (Tab 1) Ø922Ø9Z CINCPAC concurred with JCS proposal to resume Desoto Patrol. (Tab 2) JCS authorized a three day patrol, giving rules of engagement . (Tab 3) 1Ø2339Z 11ø354Z DIRNAVSECGRUPAC informed DIRNSA that a SIGINT support element, designated as USN-467P, would embark aboard the USS Morton and gave navigational reference points for the patrol. (Tab 4) DIRNSA informed appropriate field stations of the forthcoming patrol. 112117Z (Tab 5) 121733Z DIRNSA sent a message to JCS (JRC) requesting QUEEN BEE DELTA collection from Gulf of Tonkin orbit stressing the importance of VHF communications from airfields in and the DRV. (Tab 6) NSA25X3 1219452 DIRNSA passed collection guidance for USN-467P. (Tab 7) 121951Z DIRNSA issued reporting guidance to the appropriate field stations to be implemented in the event of hostile reactions to the Desoto Patrol. (Tab 8) 122020Z DIRNSA requested CINCPAC to provide periodic position reports of the Desoto vessels to enhance SIGINT support to the patrol itself as well as to the intelligence community. (Tab 9) 1312Ø3Z DIRNSA informed appropriate field stations, of revised track, for the patrol. (Tab 10) 131836Z Chairman, JCS implemented positive control over the patrol to ensure immediate withdrawal if required due to political unrest in South Viet-(Tab 11) 14ø623Z CINCPAC informed DIRNSA that hourly position reports for the vessels was not feasible since the patrol would be under EMCOM (a mode of radio silence). (Tab 12) 141952Z JCS advised of decision to proceed with Desoto Patrol with a 24 hour delay in execution. (Tab 13) USS Morton advised that the Desoto Patrol was virtually ready and that 151155Z she intended to cross Latitude 17 at 160600H. (Tab 14)

191121Z	DIRNSA summarizes current movement of fighter aircraft (Tab 67)
191131Z	DIRNSA published a recap of SIGINT observations relating to 2/4 August and 18 September, Gulf of Tonkin Naval engagement. (Tab 68)
191412Z	Morton issued a further recap of events. (Tab 69)
191522Z	USN-27J reported that an element of DRV Navy to change from Grade-One to Grade-Three alert. (Tab 70)
191528Z 191548Z	USN-27 issued a CRITIC, "the Desoto will be attacked tonight". (Tab 71)
1916øøZ	DIRNSA issued a message to DIA updating the info passed the day before in reponse to the Chairman JCS requirement, see Tab 53. (Tab 72)
1916ø82	DIRNSA issued a further report clarifying information of a reported increase in volume of messages (Tab 73)
1917ø4Z	DIRNSA issued a follow-up to USN-27 CRITIC concluding that DRV concern apt to be over South Vietnamese vessels as well as U. S. destroyers see Tab 71. (Tab 74)
191821Z	JCS deferred Desoto Patrol. (Tab 75)
192000Z	DIRNSA advised appropriate field stations of suspension of the Descto Patrol. (Tab 76)
200225Z	Desoto Patrol and strike posture cancelled. (Tab 77)
201200 <b>Z</b>	USN-27J reported a message that all DRV stations were to beware of the Seventh Fleet south of the Demarcation Line. (Tab 78)
2018ø5Z	DIRWSA terminated SIGINT READINESS BRAVO OUTBOARD. (Tab 79)
201819Z	DIRNSA issued report to all relevant field stations terminating SIGINT READINESS BRAVO OUTBOARD. (Tab $80$ )
23ø436Z	USN-27 relayed a message originated by USN-467P in reply to a DIRNSA query providing a list of the SIGINT products received by the USS Morton prior to 18 September. (Tab 81)
25ø326Z	USN-27 advised that USN-467P was deactivated as of 232359Z. (Tab 82)

1518Ø8Z DIRNSA provided additional guidance to USN-467P and appropriate field stations. (Tab 15) 1522ØØZ DIRNSA provided second day Patrol schedule to appropriate field stations. (Tab 16) 1617**02Z** DIRNSA passed additional evaluation instructions to appropriate field stations. (Tab 17) 16181øZ DIRNSA furnished technical aid to USN-467P and appropriate field stations. (Tab 18) 161917Z DIRNSA provided further technical support. (Tab 19) USN-27J reported possible alert of DRV Naval Forces. 17Ø315Z 17ø336Z USN-27 reported that the Desoto Patrol had commenced at 170736H. (Tab 21) 17Ø515Z USN-27J reported DRV establishment of "alert rank 1". (Tab 22) A DRV Naval message reported the movement of the Descto Patrol. (Tab 23) 17Ø722Z 17Ø83ØZ USN-27J reported on further details of DRV alert. (Tab 24) 17ø845Z USN-467P reported that DRV Naval Sub-Unit Six received orders "to postpone the Battle". (Tab 25) 17111øZ USN-27 reported that DRV radar placed the patrol at 1732N-105E (near point Bravo). (Tab 26) 171521Z Upon receipt of the message from USN-467P (Tab 25), DIRNSA asked USN-27 and USN-27J to confirm or deny the report from their own sources. (Tab 27) 17153ØZ USN-27 and USN-27J responded to DIRNSA's query (Tab 27). Intercept 171648Z indicated DRV maintaining defensive vice offensive posture. (Tab 28) 1716552 DIRNSA advised appropriate field stations to assure technical back-up on all serialized products. (Tab 29) USN-27 reported a DRV Naval Unit in vicinity of point Delta. (Tab 30) 17175ØZ 18ø247Z USN-467P reported that a DRV Naval vessel was preparing for "Battle". (Tab 31) USN-27 reported that DRV radar detected the presence of two (enemy) 18ø35øZ destroyers. (Tab 32)

18ø356Z USN-27 reported that DRV Naval vessels and shore stations were ordered to effect alert condition One. (Tab 33) USN-27 published a further resume of DRV message activity. (Tab 34) 18ø646Z 18ø92øZ USN-27J reported that the DRV Navy was to take precautions against South Vietnamese vessels attacking the shore. (Tab 35) 181256Z The Morton reported the situation well in hand, no need for additional aircraft overhead. (Tab 36) 1813Ø1Z COMNAVFORJAPAN released a CRITIC stating that "at 181233Z, USS Morton commenced firing on closing targets, request cover". (Tab 37) USN-27 reported that DRV shore stations were to increase the strength of 181338Z their areas, and be able to distinguish between American ships. DIRNSA declated SIGINT READINESS BRAVO, and provided reporting guidance 1813472 for appropriate field stations. (Tab 39) 1814ø8Z DIRNSA gave further translation on "Battle Postponement" -- see Tab 25. (Tab 40) 181426Z The Morton reported possibility of 3 hostile surface targets sunk. (Tab 41) 18144øZ USN-27J reported that radio stations are to promote dispersion, camouflage, and prepare the surface preparations. (Tab 42) 181542Z USS Morton recaps events of attack. (Tab 43) JCS queries CINCPAC for specific details of the attack. (Tab 44) 18155ØZ 181614Z USN-27 reported that DRV shipping communications reflected the presence of the Desoto Patrol. (Tab 45) DIRNSA asked NSAPAC REP VIETNAM (0) and USN-27 for specific details of 1817482 the attack. (Tab 46) 181749Z DIRNSA set forth procedures for field stations to follow in event of NSA25X3 weather reporting suggested a deployment of Vietnamese forces. (Tab 47) 181945Z USN-27J reported the presence of Desoto Patrol in vicinity of Hon Matt. (Tab 48) 181948Z DIRNSA reported the possibility that DRV Naval authorities fear actions

### TOP SECRET DINAR

by South Vietnamese vessels. (Tab 49)

18195øZ DIRNSA issued a Gulf of Tonkin report, gisting significant messages that preceded the attack on the U. S. Destroyers. (Tab 50) DIRNSA requested AFSSO SAC to forward daily forecasts of weather condi-182ø34Z tions for the Gulf of Tonkin. (Tab 51) 182ø38Z DIRNSA instituted a partial "minimize" on CRITICOM circuits in the European and Meditteranean Areas. (Tab 52) DIRNSA responded to a DIA request for SIGINT reflection of DRV surveil-182133Z lance of Desoto Patrol. (Tab 53) 182343Z USS Morton fired warning shots. (Tab 54) DIRNSA implemented CRITICOM "minimize" in Pacific Area. 19Ø134Z 19Ø152Z CINCPAC, in a message to CINCPACFLT, requested more concrete evidence that the Desoto destroyers were actually under attack. (Tab 56) 19Ø154Z CINCPAC advised the Patrol to be prepared to initiate or repeat patrol in accordance with original three day itinerary. (Tab 57) 19Ø227Z USN-27J reported that a message intercepted from a shore station stated that the enemy fired on the ship. (Tab 58) 1.9ø238Z DIRNSA requested NSAPAC REP VIETNAM (c) to establish communications with Phu Bai by CRITICOM or whatever means available. (Tab 59) NSA25X3 19ø3ø6Z DIRNSA released a report on communications anomalies noted on 18 and 19 September. NSAPAC REP VIETNAM (C) advised of continuing circuit outage between 19Ø41ØZ Saigon and Phu Bai. (Tab 61) 19Ø438Z The Morton advised she could find no evidence of debris to support the attack. (Tab 62) USN-27J reported that a DRV message stated that they (DRV) must execute 1905252 correctly alert grade ONE. (Tab 63) 1905422 DIRNSA published a report that the 18 September engagement in the Gulf of Tonkin revealed no preparation for initiation of an attack on U. S. destroyers. (Tab 64) DIRNSA published a report of the DRV Navy on Alert Conition ONE. (Tab 65) 1.9ø8ø3Z DIRNSA extends SIGINT READINESS BRAVO OUTBOARD. (Tab 66) 1910052

PP RUEPCR

DE RUEPCR 185 11/18172

P 111816Z

FM JCS

INFO RUEPWW/WHITE HOUSE

RUEPCR/DIRNSA

0 9994292

FM CINCPACELT

TO RUHPA/CINCPAC

INFO RUMFUL/COMSEVENTHFLT

BT

#### TOPSECRET

GULF OF TONKIN DESOTO PATROL (8)

- A. DISCUSSIONS YOUR CAPT O'CONNELL MY CAPT GIBSON PM 8 SEP.
- B. CINCPAC \$62317Z FEB 63
- C. CINCPAC 152334Z AUG 64
- 1. AS DISCUSSED IN REF A, A PROPOSAL IS HEREBY SUBMITTED TO CONDUCT A TWO DESTROYER DESOTO PATROL INTO THE GULF OF TONKIN IN THE LATTER PART OF SEP OR EARLY OCT FOR ABOUT A FIVE DAY PERIOD. INFO HERE CONFORMS TO THE FORMAT PRESCRIBED BY REF B.

#### PAGE 2 RUEPCR 185 TOPSECKET

- A. COMDESDIV 52 IN MORTON (DD 948) WITH ADDITIONAL DD TO BE DESIGNATED. MORTON WILL BE CONFIGURED WITH COMM BAN SIMILAR TO THAT PREVIOUSLY INSTALLED IN MADDOX.
- B. SHIPS ASSIGNED WILL DEPART EITHER SOUTH CHINA
  SEA OPERATION AREA, SUBIC OR KAOHSIUNG DEPENDENT ON THEIR LOCATION

WHEN PATROL IS ORDERED TO COMMENCE. PATROL CAN COMMENCE
ANYTIME DURING THE PERIOD 17 OCT--? OCT. 72 HOURS NOTIFICATION
REQUIRED.

C. PROPOSED ITINERARY IS AS FOLLOWS:

D DAY MINUS MAXIMUM THREE DAYS - DEPART FOR POINT ALFA.

D MINUS ONE - UNREP VICINITY 16N 11ØE.

D DAY - COMMENCE PATROL. PATROL BETWEEN POINTS

ALFA BRAVO, CHARLIE AND DELTA.

D DAY PLUS ONE - PATROL BETWEEN POINTS DELTA, ECHOE,

FOXTROT AND GOLF.

D DAY PLUS TWO - PATROL BETWEEN POINTS FOXTROT,

GOLF AND HOTEL.

D DAY PLUS THREE - PATROL BETWEEN POINTS GOLF, FOXTROT, ECHO AND DELTA.

PAGE 3 RUEPCR 185 TOPSECRET

D DAY PLUS FOUR - PATROL BETWEEN POINTS DELTA, CHARLIE BRAVO AND ALFA. WITHDRAW FROM GULF OF TONKIN AND TERMINATE PATROL ON COMPLETION.

- D. TO BE DETERMINED.
- 2. NAVIGATION REFERENCE POINTS:

ALFA 17-10N 107-43E

BRAVO 17-54N 196-54E

CHARLIE 18-10N 106-43E

DELTA 18-42N 106-11E

ECHO 19-23N 1Ø6-1ØE

FOXTROT 19-50N 106-30E

GOLF

2Ø-Ø8N 1Ø7-ØØE

HOTEL

2Ø-26N 1Ø7-3ØE

3. IN ORDER TO PROVIDE OPERATIONAL FLEXIBILITY FOR CARRYING OUT THE MARITIME AND INTELLIGENCE OBJECTIVE OF THE PATROL, THE DESOTO COMMANDER WILL BE AUTHORIZED TO CONDUCT RANDOM PATROL AT MODERATE SPEEDS ALONG THE DESIGNATED SEGMENT OF THE TRACK EACH DAY. THE PATROL GROUP WILL COMMENCE THE COASTAL PATROL DAILY ONE HOUR AFTER SUNRISE, RETIRING TO SEAWARD ONE HOUR BEFORE

PAGE 4 RUEPCR 185 TOPSECRET

SUNSET AND DURING PERIODS OF REDUCED VISIBILITY.

- 4. THE PATROL GROUP WILL REMAIN AT LEAST TWENTY MILES

  OFF THE NVN MAINLAND AND TWELVE MILES OFF NVN ISLANDS THROUGH
  OUT THE PATROL EXCEPT AS DISCUSSED IN PARA SEVEN FOLLOWING.
- 5. AIR COVER WILL BE PROVIDED BY THE YANKEE TEAM CVA.
  A SUBMARINE CAN BE STATIONED IN THE GULF OF TONKIN FOR
  SAR IF NECESSARY.
- 6. THE DESOTO COMMANDER WILL BE UNDER THE OPCON OF CTG 77.X IN THE CVA FOR THIS PATROL.
- 7. IN THE EVENT OF HOSTILE ATTACK, PATROL SHIPS AND AIRCRAFT WILL COMPLY WITH RULES OF ENGAGEMENT CONTAINED IN REF (C).

  GP-ONE

BT

ZCZCTCC379ZKZK PP ZLA ZSL AOH HII DE

SFS781

EUH54Ø

PP RUEPCR

DE RUEPCR 184 11/18152

P 1118142

FM JCS

INFO RUEPWW/WHITE HOUSE

RUEPCR/DIRNSA

P (1922/192

FM CINCPAC

TO JCS/ZEN

INFO CINCPACELT

ADMINO CINCPAC

COMSEVENTREELT

CUMUSMACV

BT

TANGO THREE FOR ADMINO CINCPAC

DESOTO PATROL - GULF OF TONKIN (S)

- A. CINCPAC FLT Ø9Ø429Z PASEP
- 1. IN VIEW OF TIME FACTOR REF (A) IS PASSED DIRECT.
  CINCPAC CONCURS WITH PROPOSAL AS OUTLINED SUBJECT
  TO FOL COMMENTS:
- A, RECOMMEND FOLLOWING RULES OF ENGAGEMENT:

  IN THE EVENT OF HOSTILE ATTACK, THE PATROL

  SHIPS AND AIRCRAFT ARE DIRECTED TO FIRE UPON THE HOSTILE

  ATTACKER WITH THE OBJECTIVE OF INSURING DESTRUCTION.

PAGE 2 RUEPCR 184 T O P S E C R E T

SHIPS ARE AUTHORIZED TO PURSUE THE ENEMY TO THE RECOGNIZED THREE MILE TERRITORIAL LIMIT: AIRCRAFT ARE AUTHORIZED HOT PURSUIT INSIDE TERRITORIAL WATERS (THREE MILES) AGAINST SURFACE VESSELS AND INTO HOSTILE AIRSPACE (INCLUDES DRV, HAINAN ISLAND AND MAINLAND CHINA) AGAINST ATTACKING AIRCRAFT WHEN NECESSARY TO ACHIEVE DESTRUCTION OF IDENTIFIED ATTACK FORCES. SHIPS AND AIRCRAFT WILL CONFINE THEIR ACTIONS TO THE ATTACKING SHIPS AND/OR AIRCRAFT.

OF REF A, SAR WOULD BE PROVIDED BY OTC OF CVA TG HAVING OPCON OVER DESOTO UNITS. IAW SOP FOR SAR OTC OF NAVAL FORCE MAY CALL ON OTHER SAR FACILITIES IN AREA FOR ASSISTANCE, E.G. 2ND AIR DIV WHICH HAS AMPHIBIAN RESCUE ACFT IN DANANG AREA. ADDITIONALLY CVA TG OPERATING IN VICINITY OF PT YANKEE WOULD HAVE OTHER DE'S AVAILABLE PLUS ONE DD PROBABLY OR WATCH DO STATION APPROX VIC OF 17-20N USE DURING DESOTO OPERATION.

- 2. SUBJ TO FOREGOING RECOMMEND DESOTO PATROL PROPOSAL IN REF (A) BE APPROVED FOR EXECUTION ON D-DAY 17 SEP.
- 3. FOR CINCPACELT, WHEN PATROL APPROVED BY HIGHER AUTHORITY AND IN EVENT 34A MAROPS ARE AUTHORIZED FOR RESUMPTION, DIRLAUTH COMUSMACV TO AVOID MUTUAL INTERFERENCE AND COORDINATE INFORMATION. GP-3

ΒŤ

ZKZK OO ZLA AOH HII DE

OO RUEPCR

DE RUEPCR 143 11/1509Z

0 1115Ø8Z

FM JCS

INFO RUEPCR/DIRNSA

RUEPIA/CIA

1Ø2339Z

FM JCS

TO CINCPAC

IMFO CNO

CINCPACFLT

COMUSMACY

COMSEVENTHFLT

WHITE HOUSE

SECDEF

STATE DEPT

BT

TOPSECRET JCS 8518 J3 SEND

SUBJ: DESOTO PATROL (U)

REF: A: CINCPACFLT MSG DTG Ø9Ø429Z (NOTAL) PASEP

- B. CINCPAC MSG DTG \$922\$9Z (NOTAL)
- 1. YOU ARE AUTHORIZED TO EXECUTE MISSION PROPOSED BY REFERENCE A FOR A PERIOD OF 3 DAYS. D-DAY IS 15 SEPT SAIGON TIME.
- 2. THE FOLLOWING RULES OF ENGAGEMENT ARE APPROVED FOR THIS PATROL:

IN THE EVENT OF HOSTILE ATTACK, THE PATROL SHIPS AND AIRCRAFT ARE DIRECTED TO FIRE UPON THE HOSTILE ATTACKER WITH THE OBJECTIVE OF INSURING DESTRUCTION. SHIPS ARE AUTHORIZED TO PURSUE THE ENEMY TO THE RECOGNIZED THREE ILL TERRITORIAL LIMIT. AIRCRAFT ARE AUTHORIZED HOT PURSUIT INSIDE TERRITORIAL WATERS (THREE MILES) AGAINST SURFACE VESSELS AND INTO HOSTILE AIRSPACE (INCLUDES DRV, HAINAN ISLAND AND MAINLAND CHINA) AGAINST ATTACKING AIRCRAFT WHEN NECESSARY TO ACHIEVE DESTRUCTION OF IDENTIFIED ATTACK FORCES. SHIPS AND AIRCRAFT WILL CONFINE THEIR ACTIONS TO THE ATTACKING SHIPS AND/OR AIRCRAFT. GP. 5

NSA FORM N2288 REV AU (Supercedes N2288 REV ju to be used until exhausted)	288 REV JUN 61		COPY NR.
ACTION PRECEDENCE	INFO PRECEDENCE	RITY CLASSIFICATION . SPECIAL HANDLING	
PRIORITY	ROUTINE	COMINT CHANNELS	DISTRIBUTION
DIRNAVSEC	GRUPAC	DATE: 11 SEPT 64 ACT: INFO:	B2 B
TO: DIRNSA	B22 B23		
INFO: DIRNAVSEO USN-27	HQ NSAPAC USN-27J	NSA25X3	B26 D31 PØ4 PØ5 PØ55
ECRET <del>COMI</del>	NT CHANNELS		P2
DESOTO PATROL (C	2)		T1 DRF
A. CINCPACELT 1	02103Z NOTAL GENSERV		ADNSG
	99429Z NOTAL GENSERV		
1. REF B, AS AM	PLIFIED BY REF A, PROF	POSES A TWO DESTROYER DESOTO	
PATROL IN GULF O	F TONKIN, COMMENCING F	TROM POINT ALFA (LISTED BELOW)	
15 SEP AND CONTI	NUING FOR ABOUT THREE	DAYS. PATROL SHIPS NOT	
DEFINITELY DESIG	TO DATE. NAVSECGRUDE	T (DESIG USN 467P) WILL BE	
PARKED IN ONE	PATROL SHIP TO PROVIDE	SIGINT DIRECT SUPPORT TO	
PATROL UNITS AND	CONDUCT SIGINT COLLEC	TION OPERATIONS.	
2. REF A PROVID	ES FOL NAVIGATION REFE	RENCE POINTS FOR PATROL:	
ALFA 17-10	N 107-43E		
BRAVO 17-54	N 196-54E		
CHARLIE 18-29	N 106-42E		
DELTA 18-42	N 196-11E		
ECHO 19-23	n 106–10E		
ORAFTER	( RE	LEASING OFFICER	RELEASED AT (ZULU)
WMF/RC/11-3-39			Z PAGE PAGES
DOCUMENT MARKING	<del></del>		1 or 2
			AGI NR. 54434
			AGO NR.
REFERS TO MESSAGE		GURITY CLASSIFICATION	DTG
<b>•</b>	*******	IA COMINT CHANNELS ONLY	1103542
AGI DTG			
SUSPENSE		<del>-SECRET</del>	

(unc	lassi	fied	until	fille	ed
			BEV	A 116 4	

CECD ET

(Supersedes N2288 REV JUN 61 to be used until exhausted)	SECURITY CLASS	<del></del>	•
ACTION PRECEDENCE		PECIAL HANDLING	
<b>.</b>	DATE		DISTRIBUTION
<b>to.</b> Foxtrot 19–5 <b>0</b> N 1 <b>0</b> 6	3 <b>/h</b> E		
GOLF 20-98N 197			
	·		
HOTEL 20-26N 107		<b>_</b>	NSA25X3
	E ONE EA MM, RT, AND MM/R		
AND GRI KWR-37 BCST R	ECEIVE TERMINAL. PATROL	SHIPS' ELINT COLLECTION	N
CAPABILITY WILL BE AU	GMENTED BY USN 467P ELINT	OPER. WILL	
COORDINATE SIGINT COL	LECTION TASKS FOR USN 467	P AND, UNLESS OTHER-	
WISE ADVISED, WILL BE	GUIDED BY AUG DESOTO COL	LECTION ASSIGNMENTS.	
4. REQUEST APPROPRIA	TE SIGINT STAS BE TASKED	TO SUPPORT DESCTO	
PATROL, ALL MSGS IN	SUPPORT OF DESOTO PATROL	SHOULD BE ADDRESSED	
TO USN 467P USING	AS CRITICOMM ROUTING	INDICATOR AND	P.L. 86
FLGED "DESOTO SUPPO	RT" IN ADDITION TO USN 46	7P, ENSURE ALL	
SIGINT PRODUCT CONTAI	NING REFLECTIONS/REACTION	S TO DESOTO PATROL	
INCLUDE CINCPACFLT, C	OMSEVENTHFLT, CTF 77, COM	NAVFORJAPAN AND	
COMNAVPHIL AS ADEES.			
	1		
QRAFTER	RELEASING OF	FICER	RELEASED AT (ZULU)
DOCUMENT MARKING			PAGE PAGES
DOCUMENT MARKING			2 of 2
			Slab3b
REFERS TO MESSAGE	SECURITY CL)	SSIFICATION	1103547
AG		COMINT CHANNELS ONLY	1 1 1 1 1 1 1 1 1 1 1 1 1 1 1 1 1 1 1 1
DTG SUSPENSE	- SECI	<del>RET</del>	

NSA FORM N2288 REV AUG 63 Supersedes N2288 REV JUN 61 to be used until exhausted)	TC	P SECRET	COPY NR.
ACTION PRECEDENCE PRIORITY	ROUTINE	SPECIAL HANDLING	WIT C
DIRNSA	1 10011113	DATE: 11 SEP 64	P2 NSA25
O1		USN-27J	P21 P212
USA -32		USN_27	P214
		and the second s	PØ4. PØ5
			B
	and the second seco		82
· · · · · · · · · · · · · · · · · · ·			B21 B22
			B23
		USN=467P	B24
		USM-626J	B25 B26
			C15
NFO: DIRNAVSECGRU DIRNAVSECGRUP	kc	NSAPAC REP PHIL	D31 D32
ASSTDIRNAVSEC		SUSLO (M)	D33
CCUSASA		NSAPAC REP VIETNAM (C)	ADNSG
PACSCTYRGN		CH ASAPAC	AFSS FM ASALNGP
		CINCPAC	AUSLO
THE NORTH		ONI	DRF
		CINCPACFLT COMSEVENTHFLT	OP-922¥1
USAFSS		CTF 77	
AFSS FM (COUR	IER)	COMNAVPHIL	
OPSECRET 60			
<b>214/</b> Ø353			
URFACE SURVEILLANCE	(DESOTO PATROL)		P.L. 86-36
. THIS MSG TO ADVI	SE PLANS FOR SURF	ACE SURVEILLANCE OPERATION	TN TO THE TOTAL PROPERTY OF THE TOTAL PROPER
		CONDUCTED BY USS MORTON (DI	
		and the second s	
	and the second s	TROYER DIV 52 EMBARKED. PA	
RAFTER	RI	LEASING OFFICER	RELEASED AT (20LU)
P214, 4687S		CH P214, 4688	112122 PAGES
IARKING			1 of 3
			AGO NR.
REFERS TO MESSAGE	··	ECURITY CLASSIFICATION	Ø927Ø/11
			1121172
AGI	HANDLE V	IA COMINT CHANNELS ONLY	1
DTG BUSPENSE		OP SECRET	1

SUSPENSE

NSA FORM N2288 REV AUG 63

SUSPENSE

(Supersedes N2288 REV JUN 61 to he used until exhausted)	SECURITY CLA	ASSIFICATION	
ACTION PRECEDENCE	INFO PRECEDENCE	SPECIAL HANDLING	
. ROM:	DATE		DISTRIBUTION
TO:			
- <del>-</del>	SEPTEMBER (SAIGON TIME).	COMINT COLLECTION TEAM	
USN-467P WILL BE EMBA	ARKED. 2. AREA OF OPER	RATION. MORTON WILL	
CONDUCT RANDOM PATROL	. ALONG FOLLOWING TRACK:	•	
POINT LOC	ATION		
ALFA 17.	1¢N 1¢7.43E		
BRAVO 17.	54N 106.54E		
CHARLIE 18.	20N 106.43E		
DELTA 18.	42N 106.11E		
ЕСНО 19.	23N 106.10E		
FOXTROT 19.	50N 106.30E		
GOLF 20.	Ø8N 1 <b>07.0ØE</b>		
JTEL 20.	26N 107.3ØE		
PATROL WILL MOVE INTO	COASTAL TRACK ONE HOUR	AFTER SUNRISE AND RETURN	i
TO SEA ONE HOUR BEFOR	E SUNSET AND DURING PER	CIODS OF REDUCED VISIBILIT	<b>y</b> .
PATROL WILL REMAIN 20	NM OFF NORTH VIETNAMES	SE MAINLAND AND 12 NM FROM	
OFFSHORE ISLANDS. AI	R COVERAGE WILL BE PROV	TDED BY U.S. CARRIERS.	
3. ANTICIPATE THIS P	ATROL MAY GENERATE	VIETNAMESE COMMUNIST	NSA25X3
REACTIONS. IN THIS R	EGARD, U.S. ACTION ADDE	ES FORWARD: SIGINT	
REPORTS CONTAINING:	A. ALL SIGNIFICANT REF	LECTIONS/REACTIONS TO	
DRAFTER	RELEASING	OFFICER	RELEASED AT (ZULU)
DOCUMENT MARKING			PAGE PAGES
DOCUMEN! MARKING			AGI NR.
			AGO NR.
REFERS TO MESSAGE	QE CHÉTÝ V	CLASSIFICATION	27Ø/11
30			<u></u>
AGI	HANDLE VIA COMI	NT CHANNELS ONLY	
DTG	TOP :	SECRET	

NSA FORM N2288 REV AUG 63 (Supersedes N2288 REV JUN 61 to be used until exhausted)

# TOP SECRET

ACTION PRECEDENCE	INFO PRECEDENCE	SPECIAL HANDLING	
			DISTRIBUTION
F ROM:	, DAT	<b>'Eı</b>	NSA25X3 NSA25X6
TO:			NSAZSX6
THIS OPERATION IN EST.	ABLISHED VEHICLES AT	APPROPRIATE PRECEDENCE	;* 
ENSURING THAT ONI, CI	NCPAC, CINCPACFLT, CO	MSEVENTHFLT, USN-467P,	
CTF 77, COMNAVPHIL,	AJ	VD COMNAVFOR JAPAN ARE	
AMONG ADDEES (WILL AD	D CTF 77 TO TECHINS 4	903 LATER). USE	
ROUTING INDICATOR FOR	USN-467P. B. ANY RO	DUTINE TECH SUPPORT DATA	
FOR EMBARKED TEAM (AF	TER PATROL HAS COMMEN	CED), BY APPROPRIATE PREC	
TO USN-467P USING	AS CRITICOMM ROUT	ING INDICATOR. KEEP MSG	
VOLUME TO ESSENTIAL M	INIMUM AND FLAG ALL MS	SGS QTE DESOTO SUPPORT	
UNQTE, AND INFOR DIRNS	SA. AND OTHER ADI	DEES AS APPROPRIATE.	
4. FOR REQUEST		ECTIONS AS ABOVE	
4. Portnagonor	FORWARD REPLA	SOLIONS ON SHOOTS	P.L. 86-36
PONCUR:		SHOWN TO	1.11. 00 50
B2Ø4 P <b>Ø</b> 53	3 4 3	ADNSG	
PØ4	• • •		
D33 P2Ø4			
M/R: This message for		commitme HSS MODEON	
(DD-948) DESOTO patrol	L from 15 to 18 Septem	ber.	,
		i.	
		•	
DRAFTER	RELEASING	OFFICER	RELEASED AT (ZULU)
· · · · · · · · · · · · · · · · · · ·			PAGE PAGES
DOCUMENT MARKING			3 or 3
			AGI NR.
			AGO NR. 27Ø/11
REFERS TO MESSAGE	BEGURIN	CLASSIFICATION	DTG 2/V/II
C <sub>i</sub> o	- UANDI E VIA	-CONTRA CUANTIFIC ON V	
AGI DTG	UMADLE VIA	CEOD DO	
RIIRDEMEE	TOP	SECRET	1

### (uncrassified until filled)

NSA FORM N2288 REV AUG 63 (Supersodes N2288 REV JUN 61 to be used until exhausted)

### TOP SECRET

to be used until exhausted)	SECI	JRITY CLASSIFICATION		
ACTION PRECEDENCE PRIORITY	INFO PRECEDENCE NONE	SPECIAL HAN	COMTNT CHAN	NELS_
	<del></del>			DISTRIBUTION
FROM: DIRNSA		DATE: 12 SEP	64	ADN ADP
TO: JCS, JRC				P2
TOPSECRET COM:	THE CHANNET C			P21 P04
	INI OHANNELO			PØ5
P21/Ø354				B B2
ACRP/DESOTO PATROL				B23 B26
REF MY Ø92Ø4ØZ, P214/0	Ø332			D31 DRF
IN VIEW DESOTO PATROL	SCHEDULED IN GU	LF OF TONKIN 15	TO 18	Dig
SEPTEMBER, SUGGEST JC	S/JRC ACTION TO	PROVIDE QUEEN BE	E DELTA	
COLLECTION FROM (+ULF (	ORBIT (18TH TO 2	OTH PARALLELS) D	URING	
DESOTO OPERATIONS. J	USTIFICATION CON	TAINED IN REFERE	NCE	
PARTICULARLY PERTINENT	r during schedul	ED NAVAL PATROL.	VHF	NSA25X3
COMMUNICATIONS FROM A	IR ACTIVITIES IN			
ANOI AREAS, AS WI	ELL AS FROM	ACTI	VITIES,	1
POTENTIALLY VITAL DUR	ING THAT PERIOD.			
M/R: Reference contains the Gulf of Tonkin and communications from a and in North Viet Names significance during the action concurred in by	d stresses the in irfields in	mportance of VHF	e great	P.L. 86-36
DRAFTER	Ri	LEASING OFFICER		RELEASED AT (ZULU)
	1 pos 4 goss		USA/CHIEF.P21	PAGE PAGES
	B23/4793S		USA/CHILL PZI	1 or 1
				AGI NR.
				AGO NR.
REFERS TO MESSAGE		EQUALITY CLASSIFICATION	•10	Ø9ØØ9/12
O O				121733Z
AGI	HANDLE	<del>VIA COMINT CHAN</del> N	ELS ONLY	
DTG Suspense	<b>T</b>	OP SECRE	<del>T</del>	

(confidential NSA FORM N2281 (Supersedes N228 to be used until e	REV AUG 63	filled) .	CRET	KIME	<del>10</del> –	COPY NR.
ACTION PRECEI		INFO PRECEDENCE	ECURITY CLASS	PECIAL HAN	O ING	
IMMEDIATE		PRIORITY		COINE MAG	NONE	
Mom DI	RNSA		DATE:	12 SEP	•	B
	N-467F	PAC				B2 B21 B22 B23 B24 B25
USI INFO: DII ASI	v-626 v-626J RNAVSECCRU STDIRNAVSEC	GRU (COURIER)	AFS	CSCTRYRGN	1	B26 B27 P2 P21 ADNSG AFSS/FM ADP
HQ NS.	APAC REP VI NSAPAC APAC REP PH		USA , USA	A-32 N-27J		PØ5 AUSLO DRF ASALNGP
P214/\$355	T KIMBO IS COLLECTI PRIMARY T	ON GUIDANCE FOR	a usn-467 i	PAPA DESC	TO PATROL.	P.L. 86-36
1. Si	NORTH VIE	TNAMESE VOICE		and the second		
AREAS IN		NORTH VIETHE ABOVE BAND	INAM. AS N	MANY AS F	OUR	
DRAFTER			RELEASING OF			RELEASED AT (ZULU)
	- Dody A	4377s		lví	CA/CUTER DOT	PAGE PAG
DOCUMENT MAN	KING DZV4/	45//8		<u>lo</u>	SA/CHIEF P21	1 of 6 AGI NR.
REFERS TO ME	SAGE		SECURITY CLA	SSIFICATION		09014/12 121945Z
DTG SUSPENSE		<del>SE</del>	CRET	KIM	<del>80</del> -	

ISA FORM N2288 REV AUG 63 Superaedes N2288 REV JUN 62 o be used until exhausted)	SECRET	KIMBO	COPY NR.
CTION PRECEDENCE	INFO PREGEDENCE	SPECIAL HANDLING	
-OM	DAT		DISTRIBUTION
•	<b>5</b> 21		
PHUC YEN	NORTH VIETNAM (129.5	MCS)	
			NSA25
SPECIAL EMPHASIS ON	AIRCRAFT OPERATING ON	5.3, 1\$1.25, 118.1,	
125, 125 <b>.20, 129, 1</b> 2	9.5, 143.25 AND 143 MC	. PROBABLY ACTIVE	
BETWEEN 2300-1500Z (	VHTS 50106 APPLIES IN	PART).	
	HN NAVAL R/T (SHIP TO	_	
	LOY 607 (1.5 - 12 MC	-	we and
_	L EMPHASIS ON DRV NAVA		/
			/
•	G ON 131.20 AND 131.5		
	ISING TWO-PART PLACE N	-	
CALLING SONG CA). R	EFERENCES TO USE OF 5.	828 AND 125 MC HAVE A	LSO
BEEN NOTED. FISHING	FLEET TRAVLERS EMPLOY	HF VOICE IN 3 MC RANG	GE.
RAFTER	RELEASING	OFFICER	RELEASED AT (2014)
OCUMENT MARKING			PAGE PAGES
esemble: multillia			2 of 6
			ASO NR.
			Ø9Ø14/12

SECRET KIMBO

#### (confidential HVCCO until filled)

NSA FORM N2288 REV AUG 63

(Supersedes N2288 REV JUN 61 to be used until exhausted)		KEI	KIMBU		
ACTION PRECEDENCE	INFO PRECEDENCE	والمستجيد المستدان	SPECIAL H MOLING		
. ROM:	•	DATE		DISTRIBUTION	ON
TO:					
10.					NSA25X3
4. SEARCH 50 - 1	MC FOR GCI,	AIR WARN	ING AND AAA		
COMMUNICATIONS PROBAG	BLY ON SINGLE CH	HANNEL VO	ICE. POSSIBLE TH	AT /	ž.
SOME MULTICHANNEL ACT	PIVITY WILL BE F	iEARD. C	ALLSIGNS CAN BE		
CODE WORD OR TWO DIGI	ſT.	and the second			
B. NORTH VIETNAMESE	ANUAL M	ORSE		<i>\begin{align*}</i>	
l. VH NAVY		•			
VHNB 5Ø1Ø9 (NAVAI	TRACKING NET),	, FREQ RA	NGE 24ØØ-77ØØ KC.		
OBJECTIVE IS TO LOCAT	E OUTSTATIONS (	OPS AND	TRACKING STATIONS,		
2. AIR WARNING/D	EFENSE				
AAA - ASSOC (VHZE	3 5 <b>0113).</b> SUB-F	ILTER CE	nters to main film	rer	
ENTER (VHZB 50112).	MIL REGION FOU	JR (SOUTH	ERN DRV) RADAR TRA	ACKING	
FACILITIES (VHZB 5060		-			
, ,,,					
DRAFTER		RELEASING O		RELEASED	- 791117N
BRAFIER		IEEEASING O	FFICER		2
DOCUMENT MARKING			<del></del>	PAGE 3	or 6
				AGI NR.	
				400 NR.	14/12
REPERS TO MESSAGE		SECURITY CL	ABBIFICATION	DTG.	<del></del>
AGI	0=	on ===			
DTG Suspense	SEC	<del>JKĽľ</del>	KIMBO	İ	

NSA FORM N2288 REV AUG 63 (Supersedes N2288 REV JUN 61 to be used until exhausted)	SECRE	T KIMBO	COPY NR.
CTION PRECEDENCE	INFO PRECEDENCE	SPECIAL H INDLING	
ROM:	D	ATE:	DISTRIBUTION
	VOICE/MULTICHANNEL CES UNITS EMPLOY BOY	TH HV/VHF R/T.  SPECIAL  SYED BY AAA UNITS IN RED	
PRAFTER	RELEAS	ING OFFICER	RELEASED AT (SULU)
			PAGE PAGE
DOCUMENT MARKING			4 OF 6
			69014/12
REFERS TO MESSAGE	SEGURI	TY CLASSIFICATION	BTG
30 AGI			

#### (confidential HVCCO until filled)

DTG SUSPENSE

to be used until exhausted) SECURITY CLASSIFICATION	
ACTION PRECEDENCE INFO PRECEDENCE SPECIAL H. MDLING	<del></del>
ROM: DATE:	ISTRIBUTION
TO: RIVER DELTA (APPROX 19:30N TO 20:30N). MAY USE R109 (21 - 28.5 MC	
FM) WITH MORSE STANDBY COMMUNICATIONS.  2. SEARCH FOR LOW LEVEL DRV AND VC VOICE 2Ø - 88 MC (FM).	
3. VH	NSA25X3
THESE TRANSMISSIONS ARE BELIEVED TO BE EMANATING FROM AT LEAST	
THE SOUTHERN PORTION OF NORTH VIETNAM AND POSSIBLY VINH LINH.	
PART THREE: ELINT	
1. CONDUCT GENERAL SEARCH THROUGHOUT FREQUENCY RANGE 50 - 10,	
750 MC: RECORD ANY NEW OR UNUSUAL SIGNALS AT HIGHEST SPEED	
AVAILABLE.	
2. SEARCH FOR TRANSMISSIONS 595 - 625 MC.	
BQØ9 TRANSMISSIONS FROM PROBABLY WERE INTERCEPTED	
BY AN AIRBORNE COMMUNICATION RECONNAISSANCE PLATFORM ON 8/11	
SEPTEMBER.	
3. REQUEST COMINT ALERT ELINT WHEN COP'S NOTED PASSING	
SIGHTING REPORTS TO DETERMINE TYPES OF RADARS UTILIZED TO TRACK	
TARGETS OR WHEN VESSELS OBSERVED IN VICINITY OF DESOTO.	
PART FOUR: TECH SUPPORT TO BE SENT DIRECTLY TO USN-467P (USE	
DRAFTER RELEASING OFFICER R	ELEASED AT (SULU)
DOCUMENT MARKING	AGE PAGES
	5 OF 6
	460 NR.
REPERS TO MESSAGE SECURITY CLASSIFICATION :-	Ø9Ø14/12
10	

SECRET KIMBO

#### (confidential HVCCO until filled)

NSA FORM N2288 REV AUG 63 (Supersedes N2288 REV JUN 61 to be used until exhausted)	SECRET SECURITY CL	KIMBO	COPY NR.
ACTION PRECEDENCE	INFO PRECEDENCE	SPECIAL H. NOLING	
ROM:	DAT	E:	DISTRIBUTION
TO: ROUTINE INDICATOR	AS FOLLOWS:		P.L.
1. FOR	PROVIDE TECH SUPPORT		86-36
2, FOR	PROVIDE TECH SUPPORT O	N VHN TARGETS TO INCLU	DE
VHNB TEXTA AND	CRYPTO SYSTE	M DATA. ALSO PASS	
LOCATIONS OF SURFACE	SEARCH RADAR TRACKING	COP'S FOR EMPHASIS ON	NSA25X3
ELINT COLLECTION.			
3. FOR	REQUEST PROVIDE NECESS	ARY TECH SUPPORT	
SPECIFICALLY INCLUDIN	IG VHTS/VHZB/VHAB TEXTA	•	
PART FIVE:	•		
INSTRUCTIONS FOR FORW	VARDING/EVALUATING OF A	BOVE INTERCEPT TO	
FOLLOW.			
	·		
DRAFTER	RELEASING	OFFICER	RELEASED AT (BULU)
			Z PAGE PAGES
DOCUMENT MARKING	· · · · · · · · · · · · · · · · · · ·		6 of 6
			490 NR.
REFERS TO MESSAGE	SECURITY	CLASSIFICATION	DYG.
AGI			
DTG	SECRET	KIMBO	İ

Supersodes	N2288 REV AUG 63 N2288 REV JUN 61 Intil exhausted)		ET KIMBO	COPY NR.
	ECEDENCE	INFO PRECEDENCE	SPECIAL HANDLING	
raic	ETTY	ROUTINE	NONE	DISTRIBUTION
KUM.	DIRNSA		DATE: 12 SEP 64	ADP
	DIMOR		12 DEI 04	PØ5
):	USN-27			PØ4
	USN-27J _USA-32			B
	(VUB ~ )Z			B2 B21
	***************************************			B22
	NSAPAC REP V	ETNAM (e)	•	B23
		•		B24
				B25
				B27 NSA25X3
INPO	HQ NSAPAC	DIF	RNAVSECGRUPAC	DRF
	KSAPAC REP PE	TTI.		ADŅŠG
	(3   1   2	The state of the s		
	DIHNAVSECGRU ASSTDIRNAVSEC	:GRII		$\mathcal{X}$
	PACSECRGN	, ditto		
	ÜSASAPÄC			
SEC	R E T KIMBO			
				P.L. 86-36
B2Ø5/3	10/4-64			i
)BJEC	TO REPORTING	OF COMMUNIST BEACT	TIONS TO FORTHCOMING	
			70.10.10.10.10.10.10.10.10.10.10.10.10.10	
	F TONKIN DESOT			
REF P2	214/Ø353/112117	72	/	
1.	CANNOT, OF C	COURSE, PREDICT	PRV REACTION TO	
FORTHO	OMING DESOTO F	PATROL IN GULF OF T	CONKIN, BUT, ASSUMING	
SITUAT	TON SIMILAR TO	2-4 AUGUST PATROL	COULD ARISE, WISH TO	
TAKE A	DVANTAGE OF EX	PERIENCE GAINED DU	RING THAT CRISIS.	
RAFTER	<del></del>	RELE	EASING OFFICER	RELEASED AT (ZULU)
. C. L	ANG/Lt Col/Ch	B2Ø5/5174s DELM	MAR C. LANG/Lt Col/ChB2Ø5	1~1717
CUMENT	MARKING	-, , , , -, -, -, -, -, -, -, -, -, -, -	, , , , , , , , , , , , , , , , , , , ,	1 or 5
				AGI NR.
				AGO NR.
				Ø9Ø15/12
EFERS T	O MESSAGE	SEC	URITY CLASSIFICATION	1219512
GI				
TG		-CECI	RET KIMBO	

NSA FORM N2288 REV AUG 63 (Supersedes N2288 REV JUN 61 to be used until exhausted)	SECRE	T KIMBO	COPY NR.
ACTION PRECEDENCE	INFO PRECEDENCE	Special Handling	
Fnotte		\TE	DISTRIBUTION
<b>70</b> ;			
2. FOR USN-27J:	REQUEST YOU ACCOMP	LISH COMINT PRODUCT	
REPORTING IAW ESTABL	ished procedures. Du	oring crisis usn-414T	
issued multitude of	MESSAGE EXTRA	ACTS WHICH WOULD HAVE	NSA25X
SERVED INTELLIGENCE	COMMUNITITES NEEDS BE	STIER HAD THEY BEEN	
REDUCED/CONVERTED TO	NORMAL PRODUCT. SIG	FINT PRODUCERS NEEDS	
BEST MET THEN BY ELE	CTRICAL FORWARDING OF	ACTUAL MESSAGES AS	
TECHNICAL FOLLOW-UPS	TO SERIALIZED PRODUC	T REPORTS. NOT	
CERTAIN BUT BELIEVE	USN-414T ACTION MAY H	IAVE BEEN DUE TO	
THEIR BELIEF SUCH FO	RWARDING NECESSARY IN	SUPPORT OF SSG/SOG	
KITKAT RESPONSIBILIT	ies. Do not believe	REFLECTIONS/REACTIONS	
TO DESOTO PATROL REQ	UIRE REPORTING IN KIT	KAT CHANNELS. NEEDS	
REP VIETNAM AND C	OMUSMACV FOR THESE RE	FLECTIONS/REACTIONS CA	NT
		T REPORTING. REQUEST	
	ONFIRM THIS BY RETURN		
3. FOR		T BE MADE TO PROVIDE	
	ORWARDING POSSIBLE OF		
	T ACCOMPLISHED BY QUE		
	ERAL PERIOD OF LAST G		
BARTIES, POLLING GER	MAD THETOD OF HADI G	on or lower outbid	
DRAFTER	/ BELEASIN	e officer	IRELEASED AT (50/60)
			3
DOCUMENT MARKING	<u> </u>	<del></del>	2 OF 5
			AGI NR.
			AGO NR. Ø9Ø15/12
REPERS TO MESSAGE	SECURITY	CLASSIFICATION	·DTG.
AGI	0000 T	m v/11/200	······································
DTG Buspense	SECRE	T KIMBO	

SUSPENSE

NSA FORM N2288 REV AUG 63 (Supersedes N2288 REV JUN 61 to be used until exhausted) COPY NR. ACTION PRECEDENCE Canal Index DATE NSA25X3 QUEEN BEE DELTA HEARD BASED FIGHTERS ACTIVE ON VHF AT SAME TIME RADAR TRACKING REPORTS SUGGESTED FIGHTERS WERE MOVING INTO NORTH VIETNAM. RECEIPT BY SIGINT PRODUCERS OF FULL TEXT TRANSCRIPT THIS FIGHTER VOICE ACTIVITY WITH MINIMUM DELAY WOULD HAVE MATERIALLY ENHANCED OUR CAPABILITY TO ACCURATELY REPORT RAPIDLY DEVELOPING EVENTS. REQUEST ALL TRANSCRIPTS WHEN ELECTRICALLY FORWARDED INCLUDE DIRNSA (DDI IOH AND ZAD), USA-32 AND S ADDEES. PRECEDENCE OF FORWARDING AT YOUR DISCRETION BASED ON CRITICALITY OF SITUATION/ DEVELOPMENTS. IF SIGINT PRODUCT ISSUED BY YOU FORWARD TRANSCRIPTS BY AT LEAST SAME PRECEDENCE AS USED FOR PRODUCT REPORT. 4. FOR USN-27: REQUEST YOU RESUME ISSUANCE OF DAILY CHICOM/DRV DIGEST - DESOTO PATROL (PØ5/1018/131606Z AUG APPLIES). 5. FOR IN THE EVENT OF ADDITIONAL FIGHTER MOVEMENTS FROM CHINA INTO NORTH VIETNAM DRAFTER RELEASING OFFICER RELEASED AT (SULU) DOCUMENT MARKING OF 5 AGI NR. AGO NR. Ø9Ø15/12 REPERS TO MESSAGE SECURITY CLASSIFICATION SECRET KIMBO

NSA FORM N2288 REV AUG 63 (Supercedes N2288 REV JUN 61 to be used until exhausted)

### SECRET KIMBO

COPY NR.

ACTION PRECEDENCE SISTRIBUTION . .. 014 DATE TO: HOPEFUL MORE RAPID RESOLUTION OF MOVEMENTS/"FALSE" MOVEMENTS POSSIBLE THAN WAS SOMETIMES THE CASE DURING LAST CRISIS. NSA25X3 RAPID MOVEMENTS OF RELEVANT TECHNICAL DATA TO FOR ALL INDICATIONS APPARENT IN VH AIR MATERIAL AND TO ALL INDICATIONS APPARENT IN AIR MATERIAL IS. OF COURSE. ESSENTIAL (REQUEST DIRNSA DDI IOH, AOH BE ADDEE ALL FORWARDING). DECAR FOR VH AIR PROBLEM AS ESTABLISHED MY B205/303-64 SHOULD BE MOST HELPFUL IN THIS REGARD BUT IN EXTREMELY TENSE AND FAST MOVING SITUATION VERY TIMELY TECH FOLLOW-UP REPORTING TO SERIALIZED PRODUCT REPORTING ESSENTIAL WITH DFCAR. IN THIS SITUATION. PROVIDING ROUTINE DAILY WRAP-UP OF TECH DATA AND ACTY IN ESTABLISHED, FORMATTED REPORT. SUGGEST WHERE RESOLUTION OF ACTY REQUIRES TECHNICAL JUDC MENT BASED ON BOTH VH AND AIR ACTIVITY MAXIMUM USE BE MADE BY OF TELECON EXCHANGES. NSA WILL DO ALL POSSIBLE TO ASSIST IN THIS REGARD. 6. FOR ALL ADDRES: IN DISTRIBUTION OF SIGINT PRODUCT CONTAINING REFLECTIONS/REACTIONS TO DESOTO PATROL ESSENTIAL TO ASSURE THAT FOLLOWING ARE INCLUDED AS ADDRES (WRITING DRAFTER RELEASING OFFICER RELEASED AT (EULU) DAGE PAGES DOCUMENT MARKING OF AGI NR. AGO NR. **09015/12** REFERS TO MESSAGE SECRET KIMBO SUSPENSE

### (confidential HVCCO until filled) NSA FORM N2288 REV AUG 63 (Supersodes N2288 REV JUN 61 to be used until exhausted) COPY NR. SECRET ACTION PRECEDENCE **CISTRIBUTION** .· ROM DATE: TO: IN WHERE NECESSARY): P.L. USN-467 PAPA (USE ROUTING INDICATOR 86-36 CINCPACELT USN-27 COMSEVENTHELT NSA25X3 **CTF** 77 **COMNAVFORJAPAN** COMNAVPHIL ALL CVA NSG-DETS WESTPAC ADVISE ALL FIELD STATIONS NOT ADDEES OF REQUEST THIS MSG TO ASSURE INCLUSION THESE ADDRES IN ANY SIGIRT PRODUCT THEY MAY ISSUE RELATING TO DESOTO PATROL. ALL ÆSSAGES SENT IN SUPPORT OF DESOTO PATROL MUST BE SENT TO FLAGGED "DESOTO USN-467 PAPA (ROUTING INDICATOR) INCLUDE, AS INFO ADDEES ALL SUCH SUPPORT USN-27, MESSAGES: M/R: This message provides general reporting guidance to field units for forthcoming DeSoto Patrol in Gulf of Tonkin. DRAFTER RELEASING OFFICER RELEASED AT (SULU) PAGE DOCUMENT MARKING OF AGO NR. **Ø9Ø15/12** SECURITY CLASSIFICATION 60 AGI

SECRET KIMBO

DTG

SUSPENSE

	1
Ų	А
к	J

(Supersodes '	2268 REV AUG 63 N2288 REV JUN 61 til exhausted)	SECRE	F-KIMBO-	COPY NR.	
CTION PRE		INFO PRECEDENCE	SPECIAL H NOLING		
F1-	LIOHITY	PRIORITY	NONE	DISTRIBUTION	
ROM: :	DIRNSA	DA	ATE: 12 SEP 64	ADP	
	) INNOR		TZ SEF OH	PØ5	
ro: i	INCPAC			P <b>Ø</b> 4. B	
INFO (	INCPACPLT	usn-:	27	B2	
	Q NSAPAC	_US.1=	•	B22	
	SAPAC REP PHI			B23 B26	
	ISAPAC REP VIE	TNAM (C)		DRF P.L.	86-
<u> </u>				AUSLO	
1.	iknav secgrupa	C SUST	O(M)		
SECR	<del>ይ T KIMBO</del>				
				NSA25X3	
B205,139k	n-64			/ NSA25X6	
SUBJECT.	POSITION RE	PORTS FROM DESOTO PA	rrol		
1. OUR	SIGINT SUPPOR	T TO THE DESOTO PATRO	OL ITSELF, AND TO	A .	
THE INTE	CLLIGENCE COMM	UNITY AT LARGE, COUL	D BE SUBSTANTIALLY		
ENH ANCEI	BY RECEIPT O	F PERIODIC POSITION	REPORTS OF DESOTO		
PATROL V	ESSELS. IDEA	L WOULD BE HOURLY PO	SITION REPORTS FOR		
BOTH DES	STROYERS. IF	SELECTED FIELD STATIO	ONS COULD BE IN		
RECEIPT	SUCH REPORTS	ON TIMELY BASIS CORR	ELATION OF THIS		
		TING REPORTS PASSED			
		UNICATIONS COULD THE			
		IBLE TO KNOW WITH VI	•		
TUNI CON	PERMITSI STUTTI	NGS, AND INDICATED I	ATEMITON TO COONIEM		
THE SIGH	TED VESSEL, W	AS A REFERENCE TO TH	E DESOTO PATROL		
RAFTER		RELEASIN	6 OFFICER	RELEASED AT (ZULU)	
D. C. 14	NG/Lt Col/ChB	205/5174s DRIMAR (	C. LANG/Lt Col/Ch B2Ø5	122000 Z	
OCUMENT I	ARRING	APP PARTIE	or many no octyon supp	1 of 2	
				AGO NR.	
REFERS TO	MESSAGE	SEGURIT	VCLASSIFICATION	Ø9Ø17/12	
30				122Ø2ØZ	
GI		_			
TG		CECDE	<del>T KIMBO </del>	Į.	

NSA FORM N2288 REV AUG 63 (Supersedus N2288 REV JUN 61 to be used until exhausted)	SECR	ET KIMBO	COPY NR.
ACTION PRECEDENCE	INFO PRECEDENCE	SPECIAL H NOLING	
KOM		DATE:	DISTRIBUTION
TO:			
VESSELS AS OPPOSED T	O ANY/ALL OTHER		
VESSELS ON WHICH SIG	HTING REPORTS ARE R	COUTINELY PASSED AND	
intercepted.			
2. STATIONS/PROCESS	YNG CENTERS WITH TI	MELY NEED FOR THE	
INFORMATION ARE:	DIRNSA,	usn-27, usn-27J,	
, VSA-32,	ALTHO AT LEAS	T HOURLY	
POSITION REPORTS PRE	FERRED, REGULAR POS	BITION REPORTS AT	and the state of t
LONGER TIME INTERVAL	S WOULD BE HELPFUL	IF HOURLY REPORTS	NSA25X3

NSA25X6

3. IF YOU CONCUR, REQUEST NECESSARY ACTION TO PROVIDE COMMENCING WITH ARRIVAL AT BEGINNING OF TRACK ON 15 SEP.

TOO BURDENSOME OR OTHERWISE NOT POSSIBLE.

SUSPENSE

M/R: This message requests CINCPAC to arrange for hourly position reports on DeSoto Patrol vessels in order that maximum SIGINT support can be provided.

DRAFTER

RELEASING OFFICER

PAGE
PAGE
PAGES

2 OF 2
AGI NR.

AGO NR.

\$69\$17/12

REFERS TO MESSAGE
SECURITY CLASSIFICATION

OTG

SECURITY CLASSIFICATION

NSA FORM N (Supetsedes l	12288 REV AUG 63 N2288 REV JUN 61 N1288 REV JUN 61 Ntil exhausted)	TOP S	SECRET LASSIFICATION	COPY NR.
ACTION PRE	CEDENCE	INFO PRECEDENCE	SPECIAL HANDLING	
PRIOR	TTY	ROUTINE	HANDLE VIA COMINT CH	ANNELS ONLY
PROM:	DIRNSA	DAT	TE: 13 SEPTEMBER 1964	ADP
TO:				PØ5 PØ4
-	JSA-32	USM-626		P2
		USM-626J		P21 P212
				P214
			•	<b>B</b> NSA25X3
L	USA-57			B2 NSA25X6
	0SM-9			B23
				B26
INFO:	PACSCRYRGN	SUSLO (M)		ADNSG ASALNGP
201		NSAPAC REP VIETNAM	(e)	OP-922¥1
				AUSLO
	NSAPAC REP TA			DRF
TOP	SECRET/CO	MINT CHANNELS		P.L. 86-36
B205/3	IØ-64			
SUBJ::	15-18 SEPT DE	SOTO PATROL IN GULF O	F TONKIN	
OLLOW	ING ALTERS TRA	CK INDICATED IN MY P2	1 <b>4/0</b> 353 <b>/</b> 112117Z:	
PATROL	WILL BE CONDU	CTED IAW FOLLOWING IT	INERARY (TRACK AS	
STATED	IN P214/Ø353	EXCEPT FOR POINTS GOL	F AND HOTEL WHICH WILL	
NOT BE	USED):			
(1) D	DA! - 15 SEPT	: COMMENCE PATROL.	PATROL BETWEEN POINTS ALF	A,
Bravo,	CHARLIE AND D	ELTA.		
(2) C	DAY PLUS ONE:	PATROL BETWEEN POIN	TS DELTA, ECHO AND FOXTRO	r
(3) D	DAY PLUS TWO:	PATROL BETWEEN POIN	TS DELTA, CHARLIE, BRAVO	
DRAFTER		RELEASIN	G OFFICER	RELEASED AT (ZULU)
D. C.	LANG, LTCOL, 5	17/S D. C. T.	ANG, LTCOL USAF/CHB205	131155 PAGES
DÖĞUMENT	MARKING	1/40	MIG, HIGOD GMR/GIDEP)	1 of 2
				AGO NR. 09007/13
REFERS T	O MESSAGE	SECURIT	Y CLASSIFICATION	DTG
<b>.</b> .o				1312032
AGI			NT CHANNELS ONLY	
DTG SUSPENSE	•	TOP	SECRET	

#### (uncrassified until filled)

NSA FORM N2288 REV AUG 63 (Superandes N2288 REV JUN 61 to be used until exhausted)

## TOP SECRET

COPY NR.

DISTRIBUTION

ACTION PRECEDENCE

INFO PRECEDENCE

PECIAL HANDLING

PEDM

DATE

TO:

AND ALFA, WITHDRAW FROM GULF OF TONKIN AND TERMINATE PATROL.

PATROL IS TO BE ADJUSTED AT THE DISCRETION OF THE

PATROL COMMANDER IN ORDER TO EFFECT PATROL AS DESCRIBED ABOVE AND

YET ALLOW FOR MAXIMUM FLEXIBILITY TIMEWISE TOWARDS MAXIMUM ALL

SOURCE INTELLIGENCE COLLECTION.

M/R: Provides information needed by field stations and processing canters regarding track to be used by Gulf of Tonkin Desoto Patrol which is to commence on 15 September Saigon Time.

DRAFTER	RELEASING OFFICER	RELEASED AT (ZULU)
		2
		PAGE PAGES
DOCUMENT MARKING		2 or 2
		AGI NR.
		AGO NR.
		<b>Ø9ØØ7/13</b>
REFERS TO MESSAGE	SECURITY CLASSIFICATION	576
•		
AGI	HANDLE VIA COMINT CHANNELS ONLY	1
DTG	TOP SECRET	
SUSPENSE	I OI OLONGI	

ZSL DESPS139U253Ø

RUEPCR

DE RUEPCR Ø65 13/184ØZ

Z 131836Z ZFF3

FM JCS

TO RUHPA/CINCPAC

INFO ZEM/CNO

RUHPB/CINCPACFLT

RUATUL/COMSEVENTHFLT

RUEHCR/AMEMB SAIGON

RUEMCR/CTF 77

CUMCCR/CTG 77.6

RWEWCR/COMDESDIV P2

RUECCR/USS MORTON

RUECCR/USS RICHARD S EDWARDS

BT

TOPSECRET JCS 8609 CHAIRMAN SENDS

SUBJECT: DESOTO PATROL

REFERENCE: 8518-64 DTG 10/2339Z SEP (NOTAL)

- 1. AS RESULT OF HIGH LEVEL WASHINGTON CONFERENCE ON SITUATION SVN, IT IS DESIRED THAT CAPABILITY TO POST-PONE SCHEDULED DESOTO PATROL BE ESTABLISHED. DECISION TO PROCEED OR POSTPONE WILL BE TAKEN IN WASHINGTON BY 1800 HOURS EASTERN DAYLIGHT TIME 14 SEPTEMBER.
- 2. REQUEST YOU ESTABLISH POSITIVE CONTROL AND ADVISE LATEST TIME YOU MUST HAVE DECISION IN ORDER FOR PATROL TO WITHDRAW PRIOR TO REACHING POINT ALPHA. CP-3

  BT

### TOP SECRET

DE YHLANA 14/\$625Z SEP ZKZK PP SOA DE P 140623Z FM CINCPAC TO DIRNSA CINCPACFLT INFO DIRNAVSECGRUPAC NSA25X3 NSA25X6 NSAPAC REP VIETNAM (2) USN-27 USN-27J SUSLO (M) HQ NSAPAC NSAPAC REP PHIL P.L. 86-36 USA-32

SECRET KIMBO DESOTO PATROL - GULF OF TONKIN

A. DIRNSA B2Ø5/Ø6-64 DTG 122Ø2ØZ

ZEM

- 1. REF A SUGGESTED DESOTO PATROL MAKE HOURLY POSIT REPORTS

  IF POSSIBLE IN ORDER RELATE THEM WITH COMMUNIST SIGHTING REPORTS

  AND INDICATED INTENTIONS TO COUNTER SIGHTED VESSEL.
- 2. DESOTO PATROL WILL OPERATE UNDER EMCON CONDITIONS DURING
  SOME THASES OF PATROL NEGATING TRANSMISSION POSIT REPORTS DURING
  THESE PERIODS.

NSA25X3

3. DESOTO PATROL UNITS EMBARKED COMINT CAPABILITY PERMITS
RECEIPT OR VARIOUS SIGHTING REPORTS AND NVN INTENTIONS,
BASED CE THIS WOULD APPEAR THAT INFO DESIRED BY REF A COULD BE
FULFILLED AS FOLLOWS:
A. DESOTO PATROL UNIT RECEIVES NVI SIGHTING REPORTS
AND EQUATES THEM WITH HER POSIT.
B. IF SIGHTING REPORT AND RELATED ENEMY INTENTION TO
COUNTER MSG JIBES WITH DESOTO PATROL POSIT, DESOTO UNIT
WILL BREAK EMCON AND GIVE POSIT, COURSE, AND SPEED WITH
TIME TO ALCON PATRICULARLY ADDEES PROVIDING SIGINT SUPPORT.
C. IF SIGHTING REPORTS AND/OR NVN INTENTION TO
COUNTER MSGS DO NOT JIBE WITH DESOTO PATROL SHIP POSIT DESOTO
UNIT WILL REMAIN SILENT. FROM THIS SILENCE INTERESTED ADDRES
CAN DEDUCE THAT SIGHTING REPORT AND/OR NVN INTENTION
TO COUNTER DO NOT EQUATE WITH DESOTO.
D. WHENEVER DESOSO UNIT IS REQUIRED TO TRANSMIT SHE WILL
INCLUDE HER POSIT, COURSE, SPEED, AND TIME.
4. BELIEVE PROCEDURE OUTLINED IN PARA WILL MEET REQUIREMENT
IN REF A.
5. FOR CINCPACFLT. REQUEST DESOTO UNIT CARRY OUT INTENT OF PARA

ABOVE.

# **TOP SECRET**

DE RUEPCR Ø96 14/1955Z

Z 141952Z ZFF6

FM JCS

TO RUHPA/CINCPAC

INFO ZEN/CNO

RUHPB/CINCPACFLT

RUMSMA/COMUSMACV

RUATZL/COMSEVENTHFLT

RUEPCR/DIRNSA

RUEPIA/CIA

RUEHCR/AMEMB SAIGON

RUMFUI/CTG 77

RUMGCR/CTG 77.6

RUMGCR/COMDESDIV 52

RUMGCR/USS MORTON

RUMGCR/USS RICHARD S. EDWARDS

RUEPWW/WHITE HOUSE

ZEN/SECDEF

RUEHCR/STATE DEPT

BT

TOPSECRET JCS 8625 JCS SENDS.

SUBJECT: DESOTO PATROL (U) REF: JCS 86\$9 DTG 131836Z

DECISION IS TO PROCEED WITH EXECUTION OF DESOTO PATROL,
HOWEVER, YOU ARE AUTHORIZED DELAY EXECUTION OF PATROL UP

TO 24 HOURS. REQUEST YOU ADVISE JCS IF LONGER DELAY IS

REQUIRED AND WHEN PATROL COMMENCES. GP3.

BT

## TOP SECRET

### SECRET

DE RUEPCB 130 15/1855Z

0 151854Z

FM JCS

INFO RUEPWW/WHITE HOUSE

RUEPCR/NSA

RUEHCR/STATE

RUEPIA/CIA

0 151155Z

FM CTU 77.6.6

TO AIG 181

ZEN/CTF 77

ZEN/CTG 77.6

INFO ZEN/TU 77.6.6

ZEN/CTF 76

RUWDAF/MOPHOTO PAC

RUMSMA/COMUSMACV

ZEN/NAVCOMMSTA PHIL

RUMJIR/AMEMB SAIGON

BT

#### SECRET

DESOTO PATROL OPSUM (8)

- A. JCS 141952Z
- B. CINCPACFLT 132311Z
- C. COMSEVENTHFLT 120633Z
- 1. 1520000 POSIT 16-55N 108-23E. BOTH SHIPS FUELED BY CTG 77.6

  AND NOW HAVE 94 PER CENT ON BOARD. WEATHER AND SEA CONDITIONS

  MUCH IMPROVED.

# **SECRET**

# **SECRET**

2.	INTEND	SET	EMCON	AT	1524ØØН	EXCEPT	FOR	AND	SURFAC	E	 NSA25X3
RADA	AR NAVIO	GATI	ONAL ST	WEPS	5.						
PAGI	E 2 RUM	FCR 1	B <del>SE</del>	<del>C</del> 1	t e T						

3. UNITED CROSS LAT 17-ØØN AT 16Ø6ØØH AND COMMENCE ASSIGNED PATROL AT 16Ø74ØH IN CONSONANCE WITH REFS ALFA, BRAVO, CHARLIE.

<del>-- GP-3--</del>

BT

Ε

SUSPENSE

SUSPENSE

NSA FORM N2288 REV AUG 63 (Supersedes N2288 REV JUN 61 to be used until exhausted)	SECRE	T KIMBO	COPY NR.
ACTION PRECEDENCE	INFO PRECEDENCE	SPECIAL H. MOLING	
	0	PATE:	DISTRIBUTION
TO: 2. WHEN THE INSTALLA	TON OF SURFACE RAD	AR WAS BEING PLANNED IT	SEEMS THAT
			H VIETNAMESE
THE MILEAGE OF THE CO			
BORDER WAS DIVIDED BY	THE RELIABLE EFFECT	TIVE RANGE OF THE SURFAC	E RADAR
TO BE ERECTED. THIS	IS APPARENTLY CONFIR	RMED FROM THE DISTANCES	BETWEEN
KNOWN LOCATIONS OF TH	E SURFACE RADAR, VI	Z., THE DISTANCE BETWEEN	
VINH SON AND A SITE 1	N THE VICINITY OF CA	APE ST ANNE IS 70 MILES,	AND
FROM THIS SITE TO MY	DUC IS 70 MILES, FRO	OM MY DUC TO DO SON PENI	NSULA NSA25X3
IS 70 MILES WITH EACH	STATION OVERLAPPING	G THE ONE ON EITHER SIDE	or /
IT. THE RELIABLE EFF	ECTIVE RANGE FOR THE	IS TYPE OF RADAR IS APPRO	OXIMATELY
35 MILES. THE DISTAN	ICE FROM VINH SON TO	THE 17TH PARALLEL IS 70	MILES
BUT A SURFACE RADAR I	S NOT IN THIS AREA 1	EVEN THOUGH THE PATTERN (	OF
- .NOWN SURFACE RADAR S	STATION SITES SUGGEST	I'S THAT ONE SHOULD BE LO	CATED
		HERE MAY HAVE BEEN LEFT	
			Y Y
	·	NERABILITY TO ATTACK FROM	/1
	·	NOTHING IS KNOWN ABOUT	1
NORTH VIETNAMESE SURF	'ACE RADAR	·	ľ l
MOST INTERESTED IN CO	LLECTION OF ANY EMIS	SSIONS FROM ISLE DU KERS	AINT
21-22N 1Ø7-57E AND PE	RHAPS THE ISLAND OF	KAOTO 21-Ø1N 107-50E AND	D
DRAFTER	RELEAS	ING OFFICER	RELEASED AT (ZULU)
DOCUMENT MARKING			PAGE PAGES
			AGINR.
			AGO NR.
REFERS TO MESSAGE	SECURI	TY CLASSIFICATION	Ø82/15
30			
AGI DTG	SECRI	ET KIMBO	

NSA FORM N2288 REV AUG 63 (Supersedes N2288 REV JUN 61 to be used until exhausted)	SECRE	T KIMBO	COPY NR.
ACTION PRECEDENCE	INFO PRECEDENCE	SPECIAL H. UNDLING	
ROM₁		PATE:	DISTRIBUTION
TO:			
Shapak wan 20-57n 10	7 <b>–4</b> 6E.		
3. THERE ARE ADDITION	ONAL RADAR SITES OTH	ER THAN THOSE LISTED WHICH	H ARE
70 MILES APART, AND I	BECAUSE OF LAND MASS	ES BLOCKING THE LINE OF S	IGHT
A SUSPECTED SITE ON I	LONG CHAU (ISLE NORW	AY) IS LOGICAL BECAUSE TH	E
RADAR LINE OF SIGHT 1	from do son penínsul	A IS BLOCKED BY LAND FOR	SOME
SHIPS ENTERING HA LOI	NG BAY.		
		W VISUAL SIGHTING COPS BU	r there do
	•	ATION BY THE NORTH VIETNA	
FOLLOWING ARE TWO PRI	EVIOUSLY UNREPORTED	SURFACE RADAR LOCATIONS A	LONG
WITH THEIR TRANSMITT	ING CALLS:		
SOG1 POSSIBLY ON	N DO SON PENINSULA	2Ø-41N 1Ø6-47E	
ZSLH POSSIBLY OF	N ISLE NORWAY	2Ø-37N 1Ø7 <b>-</b> 1ØE	
5.			
			NSA25x
THE COPS TRA	ACK THEIR OWN PATROL	AND TORPEDO BOATS AS WELL	L A\$
ENEMY SHIPS. IT CAN	BE DETERMINED FROM	THE MESSAGES HOW MAY BOATS	S
	•		
DRAFTER	RELEAS	ING OFFICER	RELEASED AT (ZULU)
			<b>Z</b>

DRAFTER	( RELEASING OFFICER	RELEASED AT (ZULU)		
	ALLENING OFFICER	2		
		PAGE PAGE		
OCCUMENT MARKING		3 0 4		
		AGI NR.		
		AGO NR.		
		Ø82/15		
REFERS TO MESSAGE	SECURITY CLASSIFICATION	ъта.		
50				
NG!				
OTG .	<del>SECRET KIMBO</del>			
tiienruer !	OFOUR LIMIDO	l		

NSA FORM N2288 REV AUG 63 (Supersedes N2288 REV JUN 61 to be used until exhausted)

### SECRET KIMBO

COPY NR.

DISTRIBUTION

ACTION PRECEDENCE

INFO PRECEDENCE

SPECIAL H. INDLING

- ROM:

DATE:

TO:

ARE IN A GIVEN TARGET SIGHTING AND IF THE QUANTITY OF PATROL BOATS EXCEEDS THAT WHICH MIGHT BE CONSIDERED AS A ROUTINE SHADOWING OPERATION IT MAY INDICATE AN IMMINENT ATTACK. PRIOR TO THE ATTACK ON 2 AUGUST TRACKING MESSAGES GIVING THE MADDOX'S POSITION WERE IDENTIFIED WITH A DINOME OF 62 IN THE A2AB POSITION, THE DRV PT BOATS WERE IDENTIFIED WITH 58 AS A2AB, A GENERAL CATEGORIZATION OF NON WARSHIPS WAS IDENTIFIED WITH \$\phi\phi\phi\ \text{ AS A2AB}\$

M/R: Support to forthcoming DeSoto Patrol. Priority precedence employed due to need for timeliness in receipt of this information.

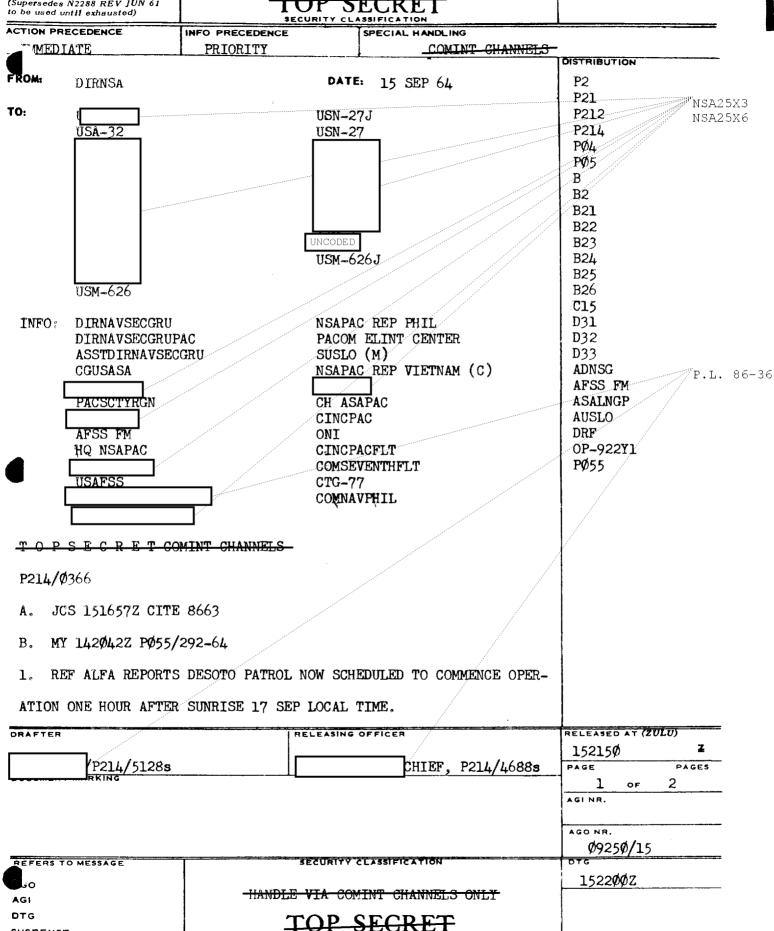
DRAFTER	RELEASING OFFICER	RELEASED AT (ZULU		
		PAGE	PAGES	
DOCUMENT MARKING		4 05	4	
		AGI NR.		
		AGO NR.		
		Ø82/I	L <b>5</b>	
REFERS TO MESSAGE	SECURITY CLASSIFICATION	DTG.		
GO				
AGI				
DTG	-SECRET KIMBO			
SUSPENSE	OECKEI KIMDO			

NS	A	FORM	N2288	REV	AUG	63
(S	upe	ersede	s N2288	REV	JUN	61
to	be	used	until e:	chausi	ted)	

SUSPENSE

### TOP SECRET

COPY NR.



#### (uncrassified until filled)

NSA FORM N2288 REV (Supersedes N2288 REV to be used until exhaust	JUN 61	TOP	SECRET	COPY NR.
ACTION PRECEDENCE		INFO PRECEDENCE	SPECIAL HANDLING	
FROM		1	DATE:	DISTRIBUTION
TO:				
2. PATROL WI	TLL BE CO	ONDUCTED ACCORDING	TO THE FOLLOWING SCHED	ULE:
	ARRIVE	DEPART		
POINT A	162348	Z		
POINT D		17 <b>¢</b> 95 <b>7</b> Z		
Point D	172344	Z		
POINT F		18 <b>¢</b> 955Z		
POINT D	182344			
POINT A		19Ø949Z		
DRAFTER		RELEA	SING OFFICER	RELEASED AT (ZULU)
DOCUMENT MARKING	<del></del>			PAGE PAGES
				2 OF 2
				AGO NR.
REFERS TO MESSAGE		SECUE	RITY CLASSIFICATION	250/15

REFERS TO MESSAGE

30

AGI

DTG

SUSPENSE

HANDLE VIA COMINT CHANNELS ONLY

TOP SECRET

NSA FORM N2288 REV AUG Supersedes N2288 REV JUN o be used until exhausted)	61 SECKI	ET KIMBO	COPY NR.
CTION PRECEDENCE	INFO PRECEDENCE	SPECIAL H JADLING	
ROUTINE	ROUTINE	NONE	Nerpini
ROM: DIRNSA		DATE: 16 STOP 61	P2
_		DATE: 16 SEPT 64	P21
o: usn-467P			P214 PØ4 NSA25
			PØ5 NSA25
INFO: DIRNAVSECCI	· · · · · · · · · · · · · · · · · · ·	CH ASAPAC	B
DIRNAVSECGI ASSTDIRNAV	RU F SECGRU (COURIER)	PEC	B2 B21
NSAPAC REP	VIETNAM (C)	JON-27	B22
HO NSAPAC		JSN-27J	B23
NSAPAC REP		JSA-32	B24 B25
TOTAL ON THE		JSA-57	B26
		$ \lambda$	B27 ADNSG
SUSLO (M)		<u>5M-9</u>	AFSS FM
USAFSS	U	JSM-626	ASALNGP
PACSCTYRGN AFSS FM (CO		JSM-626J	ADP AUSLO
·	_		DRF
SECRET KIMBO	,		P215
P214/Ø371			
•	74 mm 67		
SEPTEMBER DESOTO	PATROL		
FORWARDING/EVALUA	TION INSTRUCTIONS. FLA	AG ALL INTERCEPT DESOTO.	
A. MM DISTRIBUTIO			P.L. 86-36
			1/
(1) UNCODED COP	IES 1 AND 2 TO NSA, ATT	TN: B22.	
עסים	Y 3 TOUNCODED		A
	<u> </u>		/
СОР	Y 4 TO UNCODED		
COP	Y 5 TO USN-27.		
RET	AIN REMAINDER.		
BASTER		SING OFFICES	SELEVEN TO SELECT
RAFTER		SING OFFICER	RELEASED AT (ZULU)
P214, 468	878	CH., P214, 4688	BS PAGE PAGES
ARKING			1 of 4
			AGI NR.
			AGO NR.
REFERS TO MESSAGE	1	RITY CLASSIFICATION	Ø9Ø78/16
GO N	SECUI		1617027
			1466
GI ()	i .		l

NSA FORM N2288 REV AUG 63 Supersedes N2288 REV JUN 61 o be used until exhausted)	SECT	obolibi iliiibo	
CTION PRECEDENCE	INFO PRECEDENCE	SPECIAL H INDLING	
ROM:		DATE:	DISTRIBUTION
0:			
(2) WHE COPIES 1 AN	ND 2 TO NSA, ATTN:	B26,	
COPY 3 TO I	USM-626J		
COPF 4 TO	USM-9		NSA25
COPY 5 (VE	s/n) to usn-27		
COPT 6 TO 0	USN-AJA		
B. R/T MULTICHANNE	and the second s		
, and the second		OTNI, C	
· <u></u>		TN:	_
(2) VH: ALL	TO USM-626		·/
	IAL TO PACOM ELINT		
D. FOR ALL: FOR PO	URPOSES OF THIS PAT	TROL, REQUEST ANY ELECTRICA	T
CORRESPONDENCE WITH	NSA INCLUDE DDI'S	ZULU LIMA ALFA, ALFA OSCAR	1
HOTEL AND HOTEL IND	IA INDIA,		
E. EVALUATION INSTR	RUCTIONS:		
(1) FOR I	REQUEST YOU PROCESS	S ALL INTERCEPT	
IMMEDIATELY AFTER RI	ECEIPT AND PROVIDE	EVALUATION ELECTRICALLY TO	)
DIRNSA, ATTN: P21 A	ND B22, UPON COMPI	LETION TRANSCRIBING, FORWAR	D 2
COPIES OF TRANSCRIP	rs to dirnsa, attn:	B22, ONE COPY TRANSCRIPT	то
	,	,	
RAFTER	REL	EASING OFFICER	RELEASED AT (ZULU)
RAFTER	REL	EASING OFFICER	RELEASED AT (ZULU) Z PAGE PAGES

REFERS TO MESSAGE

JO

AGI

DTG

SUSPENSE

SECRET KIMBO

SECURITY CLASSIFICATION

460 NR. 78/16 DTG

COPY NR.

ACTION PRECEDENCE

INFO PRECEDENCE

SPECIAL H. WIDLING

		DISTRIBUTION
. ROM:	DATE:	
TO:		
(2) FOR USM-626J/USA	-32. UPON COMPLETION TRANSCRIBING, FORWARD	
GIST ELECTRICALLY AND	HARD COPIES OF TRANSCRIPTS TO DIRNSA, ATTN:	
B26; ONE COPY TO	ONE COPY TO USM-9; ONE COPY VHN/S TO	NSA25X3
USN-27; ONE COPY VHA/	T/V/Z TO USA-57. HOLD TAPES MINIMUM 90 DAYS	NSA25X6
BEFORE ERASURE.		
(3) FOR USM-626J: R.	EQUEST YOU PROVIDE EVALUATION VHM INTERCEPT	AS AS
	IBLE AFTER RECEIPT AND FORWARD ELECTRICALLY	A
	6 AND NSAPAC REP VIETNAM (C).	*
	UEST YOU PROVIDE EVALUATION VHA/T/V/Z INTERC	EPT
	OSSIBLE AFTER RECEIPT AND FORWARD ELECTRICAL	
	B26 AND NSAPAC REP VIETNAM (C).	
(5) FOR USN-27: REQ	UEST YOU PROVIDE EVALUATION VHN/S INTERCEPT	AS
EXPEDITIOUSLY AS POSS	IBLE AFTER RECEIPT AND FORWARD ELECTRICALLY	ro
DIRNSA, ATTN: P21, B2	6 AND NSAPAC REP VIETNAM (C).	
(6) FOR PACOM ELINT	CENTER: REQUEST EVALUATION DESOTO PATROL TAI	(E
UPON COMPLETION ANALY		
nsapac rep vietnam 🕊		'
DRAFTER	RELEASING OFFICER	RELEASED AT (SULU)
DOCUMENT MARKING		PAGE PAGES
		AGI NR.
		78/16
REFERS TO MESSAGE	SECURITY CLASSIFICATION	DT6.
<b>~</b> 30	<b>,</b>	
AGI DTG	SECRET KIMBO	
SUSPENSE	SECRET KINIDO	

### (confidential HVCCO until filled) NSA FORM N2288 REV AUG 63 (Supersedes N2288 REV JUN 61 to be used until exhausted) COPY NR. ACTION PRECEDENCE INFO PRECEDENCE SPECIAL H INDLING DISTRIBUTION DATE: TO: (7) FOR DIRNAVSECGRUPAC: REQUEST DIRNSA (P21, B22 AND B26) BE PROVIDED A COPY OF NAVSECGRUDET SIGINT OPERATIONS REPORT UPON COMPLETION OF PATROL P.L. 86-36 B2Ø4 P215 CONCUR: Tll (DDI's only) SHOWN TO: ADNSG This message provides forwarding and evaluation instruction for September DESOTO Patrol to units concerned. DRAFTER RELEASING OFFICER RELEASED AT (ZULU) PAGES PAGE DOCUMENT MARKING AGI NR. AGO NR.

REFERS TO MESSAGE

O AGI

DTG

SUSPENSE

SECRET KIMBO

SECURITY CLASSIFICATION

78/16

(Supersede	N N2288 REV AUG 63 ss N2288 REV JUN 61 until exhausted)		ET KIMBO	COPY NR.
	recedence ORITY	INFO PRECEDENCE PRIORITY	SPECIAL H. INDLING	
YOM:	DIRNSA		DATE: 16 SEPTEMBER 1964	DISTRIBUTION
ro:	USN-467P			B2 B22
INFO:	USN-27 USN-27J USM-626J			B26 PØ4 PØ5 NSA2
	HQ NSAPAC NSAPAC REP PH NSAPAC REP VII DIRNAVSECGRUP	ETNAM (C)		
<del>S B C</del> -	R E T KIMBO			
B261 <b>/</b> 5	- <del></del> 64\$/64			
SUBJ:	DESOTO SUPPOR'	Tr.		
				P.I 86-
COMEN	/B2Ø3/5214		CH/B261/5158s	161735 Z  PAGE PAGES 1 of 3
			*	AGI NR.
FFFD4 T	O MESSAGE		RITY CLASSIFICATION	Ø9117/16
		SECUR	COLASSIFICATION	16181ØZ
so N	0	1		

NSA FORM N2288 REV AUG 63 (Supersedes N2288 REV JUN 61 to be used until exhausted)		ET KIMBO	COPY NR.		
ACTION PRECEDENCE	INFO PRECEDENCE	SPECIAL H. INDLING	:		
FROM:	· ·	DATE:	DISTRIBUTION		
·O:			NSA252	×2	
RAFTER	RELEA	SING OFFICER	RELEASED AT (ZULU,		
			PAGE	PAGE	
OCUMENT MARKING			2 of 3		
			AGO NR.		
EFERS TO MESSAGE	SECU	RITY CLASSIFICATION	117/16		
EFERS TO MESSAGE 30 GI TG		ET-KIMBO	117/10 bya.		

NSA FORM N2288 REV AUG 63 (Supersedes N2288 REV JUN 61 to be used until exhausted)	SECRET KIMI	BO COPY NR.
ACTION PRECEDENCE	INFO PRECEDENCE SPECIAL H. M	IDLING
FROM:		DISTRIBUTION
	DATE:	
<b>*************************************</b>		
REQ YOU INCL	UDE DATE-TIMES IN YOUR ELINT REPOR	T WHEN RADAR
	INTERCEPTED AND TIME OF SHUTDOWN.	THIS INFORMATION NSA25
WILL FACILITATE THE	PLACEMENT OF PRESENTLY UNLOCATED	NAVAL SURFACE
RADAR SITES		
w		
M/R: Furnishes tim	ely support to current DeSoto patr	ol. Priority
precednece employed	due to imminent commencement of p	patrol.
	•	
RAFTER	RELEASING OFFICER	RELEASED AT (ZULU)
		PAGE PAGES
OCUMENT MARKING		3 of 3
		AGI NR.
		AGO NR.
REFERS TO MESSAGE	SECURITY CLASSIFICATION	117/16
0		
AGI PTG	SECDET VIMI	PO
USDFNSE	SECRET KIMI	<del>DV </del>

SUSPENSE

	SEC	RET KIMBO	COPY NR.
ACTION PRECEDENCE	INFO PRECEDENCE	SPECIAL H INDLING	
PRIORITY	PRIORITY	NONE	DISTRIBUTION
ROM: DIRNSA		DATE: 16 SEPT 64	P2
ro: USA-32			P21 P214
USN-467P			B2
USA-37			B22 NSA25
TNEO	INTENTATION OF THE	PAC	AFSS FM NSA25
INFO: PACSCTYRGN	DIRNAVSECGRUP	nv	ADNSG
S E C R E T KIMBO			<i>A //</i>
DESOTO SUPPORT	T.		
			$\mathcal{X}$
P214/Ø376 (USA-37 PA	SS TO FOR	ACTION)	
RECENT VHF INTERCEPT	INDICATES	TORPEDO BOATS	
			71
USING		//	
	REQUEST	YOU MONITOR THESE FREQUENCIE	ES
Date: Name		/	
DURING FORTHCOMING D	ESOTO PATROL FOR	POSSIBLE NAVAL	
ACTIVITY		•	
· · ·			
J			
SHOWN TO: AFSS FM,			i
LIMI COIM TO TO THE		•	
ADNSG,			P.L. 86-36
ADNSG, (			
ADNSG,	rovides appropria	te field stations with furth	ner
ADNSG, 1 M/R. This message pr technical support for	r the DESOTO Patr	ol beginning on 17 September	ner
ADNSG, 1 M/R. This message pr technical support for	r the DESOTO Patron. No concurrence	te field stations with furth ol beginning on 17 September se necessary. Submitted by	ner
ADNSG, L M/R. This message pr technical support for in the Gulf of Tonkin	r the DESOTO Patron. No concurrence	ol beginning on 17 September	ner
ADNSG, L M/R. This message pr technical support for in the Gulf of Tonkin	r the DESOTO Patron. No concurrence	ol beginning on 17 September	ner
ADNSG, L M/R. This message potentical support for in the Gulf of Tonkin	r the DESOTO Patron. No concurrence	ol beginning on 17 September	ner
ADNSG, \( \begin{aligned} \text{M/R} & This message possible to the control of th	r the DESOTO Patron. No concurrence	ol beginning on 17 September	ner
ADNSG, L M/R. This message potentical support for in the Gulf of Tonkin	r the DESOTO Patron. No concurrence	ol beginning on 17 September	ner
ADNSG, L M/R. This message potentical support for in the Gulf of Tonkin	r the DESOTO Patron. No concurrence	ol beginning on 17 September	ner
ADNSG, 1 M/R. This message potentical support for in the Gulf of Tonkin B205	r the DESOTO Patron. No concurrence	rol beginning on 17 September e necessary. Submitted by	RELEASED AT (20LU) 16191Ø
ADNSG, Land ADNSG, ADNSG, ADNSG, ADNSG, ADNSG, Market Burner Books and Adns Adns Adns Adns Adns Adns Adns Ad	r the DESOTO Patron. No concurrence	rol beginning on 17 September e necessary. Submitted by	RELEASED AT (2010) 161910 Z PAGE PAGES
ADNSG, (M/R. This message patechnical support for in the Gulf of Tonkin B205)	r the DESOTO Patron. No concurrence	rol beginning on 17 September e necessary. Submitted by	RELEASED AT (ZULU)  161910 Z  PAGE PAGES  1 OF 1
ADNSG, 1  A/R. This message prechnical support for in the Gulf of Tonkin B205	r the DESOTO Patron. No concurrence	rol beginning on 17 September e necessary. Submitted by	RELEASED AT (ZULU) 16191Ø Z PAGE PAGES
ADNSG, (M/R. This message patechnical support for in the Gulf of Tonkin B205)	r the DESOTO Patron. No concurrence	rol beginning on 17 September e necessary. Submitted by	RELEASED AT (ZULU)  161910 Z  PAGE PAGES  1 OF 1  AGO NR.
ADNSG,	r the DESOTO Patron. No concurrence 1.	col beginning on 17 September to he necessary. Submitted by Ch., P214/4688s	RELEASED AT (ZULU)  161910 Z  PAGE PAGES  1 OF 1  AGO NR.  09178/16
ADNSG,	r the DESOTO Patron. No concurrence 1.	rol beginning on 17 September e necessary. Submitted by	RELEASED AT (ZULU)  161910 Z  PAGE PAGES  1 OF 1  AGO NR.  09178/16
ADNSG,  M/R. This message prechnical support for in the Gulf of Tonking B205.  B205.  B205.	r the DESOTO Patron. No concurrence 1.	col beginning on 17 September to he necessary. Submitted by Ch., P214/4688s	RELEASED AT (ZULU)  161910 Z  PAGE PAGES  1 OF 1  AGO NR.  09178/16
ADNSG,	r the DESOTO Patron. No concurrence 1.	col beginning on 17 September to he necessary. Submitted by Ch., P214/4688s	RELEASED AT (ZULU)  161910 Z  PAGE PAGES  1 OF 1  AGO NR.  09178/16

### 20

# **SECRET KIMBO**

ZZ		P.L.	86-3
DE17 17/Ø3152 SEP			
R 17Ø315Z			
FM USN-27J			
TO QUEBEC ONE/CHARLIE			
AFSSO SAC			
/AFSSO CONAD			
/AFSSO TAC			
COMNAVFORJAPAN			
/USN 467P			
COMNAVPHIL			
COMTAIWANDEFCOM/US			
CTG 77			

#### SECRETKIMBO

DESOTO SUPPORT

ZEM

2/Q1/VHN/RØ7-64 RPT 2/Q1/VHN/RØ7-64. ST 22Ø SPOT REPORT POSS ALERT OF DRV NAVAL FORCES

MESSAGES PASSED BY NORTHERN FLEET ACTY POSS BAI CHAY TO ALL STATIONS AND SHIPS FROM U/I ENTITY/PERSONALITY INTERCEPTED 170/2122, ALERTED AGAINST SHORELINE PROVOCATION AND CAUTIONED AGAINST ENEMY ATTACH BY AIR OR SEA.

Supersede	A N2288 REV AUG 63 es N2288 REV JUN 61 until exhausted)		SECRET	-	COPY NR.
CTION P	RECEDENCE	INFO PRECEDENCE	SPECIAL	HANDLING	
1MM!	EDIATE	NONE		NONE	DISTRIBUTION
ROM:	USN-27		DATE: 17-SE		1
O:	DIRNSA	//ADVANCE CO	PY TO SNOO//	INFO	);   B 
					B23
	<u> </u>				B26 NSA2
	USA-32				PØ4
	USA-57				PØ5   PØ55
a ila dan a	COLDINA COLD / /				P2
TROM:	CTU 77.6.6				DRF
ro:	A1G 181				
	CTF 77 CTG 77,6				
era sare ar					
INFO	CTU 77.6.6 CTF 76				
	MOPHOTOUPAC				
	COMUSMACV	T-9			
	NAVCOMMSTA PH	111.			
: F C	<del>R-E-P-</del>				
	-				
3010	PATROL OPSUM	(S)			
. cc	MSEVENTHFLT 12	Ø633 <b>Z</b>			
CC	MMENCED PATROI	. IN ACCORD PER	A. PASSED THRO	IICU DOTNIM ATEA	
		IN ACCOUNT ILLY	A, IAODED IIIIO	OGH TOTAL ALFA	
7 <b>0</b> 736	ъН.				
<del>p.</del>					
.23 NO	OTE: DTG 12Ø63	3Z IS NOT LOCAT	ED L23 OR T1		
RAFTE	R		RELEASING OFFICER		RELEASED AT (ZULU)
					2
EM/CA	E/ 17-2-27				PAGE PAGES
					AGINR.
	DOW	NGRADED AT 12 Y	EAR INTERVALS;	NOT -	55641
	<u> Tua</u>	OMATICALLY DECL	ASSIFIED.		AGO NR.
EFERS	TO MESSAGE		SECURITY CLASSIFIC	AYION	DTG
°					17Ø336Z
ĀGI Dtg			-SECRE	r	
SUSPENS	¢F	1	SECKE	Ļ	

· · · · · · · · · · · · · · · · · · ·
DE 29 17/Ø514Z SEP
ZKZK ZZ HHA NRL DE
Z 17Ø515Z ZYH
FM USN 27J
TO QUEBEC NE/CHARLIE
'AFSSO-SAC
AFSSO CONAD
AFSSO TAC
COMNAVFOR JAPAN
/USN 467P
COMN PHIL
COMTAIWANDEFCOM/US
CTF 77
ZEM
S E C R E T KIMBO
DESOTO SUPPORT
2/Q1/VHN/R1Ø-64 RPT 2/Q1/VHN/R1Ø-64 ST22Ø
FOLLOWUP NR Ø2 TO 2/Q1/VHN/RØ7-64, SPOT REPORT DTG 17Ø315Z
POSS ALERT OF DRV NAVAL FORCES
1. BADLY GARBLED MSG PASSED BY PORT GIANH AT 17\$\phi_4\$\phi_3Z\$ TO
SWATOW PGM-259 AND DET 2 (SOUTHERN FLEET ENTITIES) MAKES

REFERENCES TO:

QTE DIRECTION 99 ((DEGREES)) UNQTE, QTE SPEED 18 UNQTE, QTE

QTE DIRECTION 99 ((DEGREES)) UNQTE, QTE SPEED 18 UNQTE, QTE
ALERT RANK 1 UNQTE, QTE THAN LE (U/I, UNLOCATED) TO MOBILIZE AND
WAIT IN THE AREA UNQTE.

A MSG INTERCEPTED 1704202 TO NORTHERN FLEET SWATOW PGM, PGSS
T-142, FROM NORTHERN FLEET ACTY, PBNSHZR CHAZ MYMZTVTFD QTE
AQIT IN AREA, CAMOUFLAGE AND MUCFLNRE.I,153. ADDTL GARBLED EXTRACTS
AS FOLLOWS: THE ENEMY HAS ((1GRU)) PROVOKED LF ATTACK US BY SEA
AND AIR. ((1GRU)) DURING 17 AND 18 SEP

Ø722Z 17 SEP 64

NR 29 CK 62 17 SEP 1355G

TO SUB-UNIT 2, 253, (2grG), 259. AT PRESENT THERE ARE TWO DESTROYERS AT A DISTANCE OF 25 NAUTICAL MILES GOING VERY SLOW XGM HAVE 1 AIRCRAFT CARRIER.

NSA25X3

9AXZ/S2CI DE JI2U 3684M Ø722Z 17SEP

S2CI DE JI2U 3685M Ø724Z 17 SEP

DE 48 17/Ø832Z SEP	
ZKZK OO HHA DE	
0 17 <b>0</b> 8 <b>0</b> Z ZYH 1 <b>70</b> 83 <b>0</b> Z	
FM USN-27J	
TO QUEBEC ONE/CHARLIE	P.L. 86-3
AFSSO SAC	
AFSSO CONAD	
/AFSSO TAC	
COMNAVFORJAPAN	
USN 467P	
COMTAIWANDEFCOM/US	
CTF 77	
ZEM	
SECRET-KIMBO	
DESOTO SUPPORT	
2/Q1/VNH/R12-64 RPT 2/Q1VHN/R12-64	. ST22Ø

2/Q1/VNH/R12-64 RPT 2/Q1VHN/R12-64, ST22Ø

FOLLOWUP NR ONE TO 2/Q1/VHN/RØ7-64. Str Retprt dtc-17Ø315Z

POSS ALERT OF DRV NAVAL FORCES

- 1. MSG PASSED BY SOUTHERN FLEET NAVAL ACTY PORT GIANH TO DET 2, YP T-25 AND SWATOW PGM 259 AT \$\phi714\text{L}\$, DIRECTED ALL STATIONS TO QTE SET GRADE 1 ALERT UNQTE.
- 2. DRV SOUTHERN FLEET DET 6 AND 7 WERE ADVISED BY SOUTHERN FLEET ACTY, POSS BEN THUY, THAT 2 ENEMY DESTROYERS QTE APPEARED UNQTE 22NM OFF SON ZWONG ISLAND (18.06N 106.27E) AT 0452Z. ADDRESSEES WERE DIRECTED TO QTE REENFORCE ((1GR U)) -BE ALERT-FIERCELY STABLE. COMMUNICATE WITH K (U/I COMMAND AUTHORITY, PORT WALLUT) UNQTE. GARBLED PORTION SAME MSG CONTAINED QTE NORTH THERE ARE MANY SUPPORT AIRCRAFT UNQTE.

COMMENT: THE IDENTITY OF THE AIRCRAFT WAS NOT GIVEN.

25Ø

ZZ		P.L.	86-36
DE6- 17/12142 SEP			
ZKZK ZZ NRL SOA DE			
Z 17 <b>0</b> 845Z			
FM USN-467P			
TO DIA			
CNO			
CINCPAC			
CINCPACFLT			
COMUSTDC			
COMSEVENTHFLT			
COMNAVFORJAPAN			
CTF 72			
DIRNAVSECGRU			
DIRNAVSECGRUPAC			
DIRNSA	NSA25X3		
JCS	NSA25X6		
USN-27			
USN-27J			2
			Œ
ZEM			
S E C R E T KIMBO			

#### SPOT INTELLIGENCE ITEM

1. FOL PARTIALLY GARBLED MSG PASSED AT Ø81ØZ FROM VINH SON TO BEN THUY: QUOTE TO SUB UNIT SIX (ONE GRU GARBLED) RECEIVED ORDERS TO POSTPONE THE BATTLE UNQUOTE.

	125B 17/11Ø9Z SEP	P	.L.
		8	6-36
DE	125B 17/11Ø9Z SEP		

ZKZK OO HHA NNN NRL DE

0 17111ØZ ZYH

FM USN 27

TO DIST QUEBEC/MIKE

PLUS

NSA25X3

**USN 27** 

USN 467P

ZEM

### SECRETKIMBO

2/Q/VHN/R1ØØ-64 ST22Ø RPT 2/Q/VHN/R1ØØ-64 ST22Ø
FOLLOW-UP NR Ø1 TO USN 27 2/Q/VHN/RØ7-64 SPOT REPORT
POSSIBLE ALERT OF DRV NAVAL FORCES
SUBSEQUENT RELAY (TOI 17Ø923Z) OF PREVIOUSLY REPORTED MSG IDENTS
THE OBJECTS UNDER DRV SURVEILLANCE AS QTE TWO
DESTROYERS UNQTE AND INDICATES THE TIME OF SIGHTING AS
1Ø2ØG (Ø32ØZ). ALTHOUGH UNIDENTIFIED, THE OBSERVATION WAS
PROBABLY TAKEN BY VINH SON THUS LOCATING THE PATROL AT APPROXIMATELY 17-52N 1Ø5-5 (NEAR POINT BRAVO) AT
THE TIME OF SIGHTING.

COMMENTS: CURRENTLY AVAILABLE DRV NAVAL COMMUNICATIONS INTERCEPT
HAS REFLECTED KNOWLEDGE OF THE PATROL'S PRESENCE OFF THE
VIETNAMESE COAST. HOWEVER, EXCEPT FOR THE MESSAGE REPORTED
ABOVE WHICH WAS RELAYED ON NAVAL TRACKING FACILITIES, THE
TRACKING NET CONTINUES TO BE PRACTICALLY NIL HEARD. COMINT
TENDS TO INDICATE THAT THE DRV HAS ADOPTED A DEFENSIVE
RATHER THAN OFFENSIVE POSTURE BUT ARE "PREPARED FOR COMBAT" (B).

## SECRET KIMBO

<u>2</u>6

USN-27

USN-27J

SSO DIA

CINCPAC

COPY NR.

PØ4

**B23** 

В B2

(Supersedes N2288 REV JUN 61 to be used until exhausted)	SECRE		
ACTION PRECEDENCE	INFO PRECEDENCE	SPECIAL H INDLING	
<u>FLASH</u>	IMMEDIATE	NONE	1 Biomaio e e e
ROM: DIRNSA	ŧ	DATE: 17 SEPTEMBER 1964	ADP PØ5

NSAPAC REP VIETNAM

NSA25X3

B26 DRF PØ55

SECRET KIMBO

INFO: USN-467P

CNO

B2Ø5/318-64

TO:

REF USN-467P SPOT INTELLIGENCE ITEM DTG 170845Z. REQUEST IMMEDIATE ACTION TO CONFIRM/DENY Ø81ØZ INTERCEPT REPORTED CITED ITEM, FROM INTERCEPT ACCOMPLISHED YOUR STATION. ALSO REQUEST THOROUGH SEARCH ALL INTERCEPT FOR ANY RELATED/RELEVANT ITEMS. REPLY BY FLASH PRECEDENCE TO ADDEES USN-467P SPOT INTELL ITEM US COMUSMACV AND NSAREPVIETNAM. NEGATIVE REPLY REQUIRED.

COMUSMACV

	RELEASING OFFICER	RELEASED AT (ZULU)		
D. C. LANG, LT. COL., U		1715Ø5 <sup>2</sup>		
•		AGI NR.		
REFERS TO MESSAGE	SECURITY CLASSIFICATION	<u> </u>		
DTG	SECRET KIMBO	171521Z		
SUSPENSE				

ZKZK ZZ HHS DEZPC451	
ZZ	]
DE87 17/163ØZ SEP	
ZKZK ZZ NRL SOA DE	
Z 17163ØZ ZYH	
FM USN 27J	P.L. 86-36
TO /USN 467P	
DIA	
CNO	
CINCPAC	
CINCPACFLT	
COMUSTDC	
COMSEVENTHFLT	
COMNAVFORJAPAN	
CTF 72	
DIRNAVSECGRU	
DIRNAVSECGRUPAC	MICA OF VO
DIRNSA	NSA25X3
JCS	
	r.
USN 27	
COMUSMACV	
NSAPAC REP VIETNAM (C)	
ZEM	
SECRET KIMBO	

A. USN-467P SPOT INTEL ITEM 170845Z

- B. USN 27J FOLLOW-UP NR Ø5 TO 2/Q1/VHN/R DTG 17Ø853Z NOTAL
- C. DIRNSA B2Ø5/318-64 DTG 171521Z
- 1. MSG REPORTED INTERCEPTED REF ALFA WAS VERSION REF BRAVO INTERCEPTED THIS STA AT 170832Z.
- 2. REF BRAVO USES QTE INH UNQTE AS SIGNATURE. SEARCH CONFIRMED THIS PERSONALITY TO BE LINKED WITH SOUTHERN FLEET ACTIVITY IN THE PAST. BELIEVE USE OF QTE DINH UNQTE TO MEAN POSTPONE AS REPORTED REF ALFA INCORRECT IN THIS INSTANCE, DUE TO LOCATION IN SENTENCE STRUCTURE.
- 3. FOL IS USN 27J VERSION REPORTED REF BRAVO QTE: TO DETACHMENT 6 ((1GR U)) RECEIVE ORDER ((POSS TO FIGHT)) DINH ((U/I PERSONALITY)) COMMENT: UNRECOVERED GRP BELIEVED TO MEAN QTE HAVE NOT YET UNQTE.
- UNQTE.
- 4. NO RELATED ITEMS NOTED THIS MSG.

220

# **SECRET**

Z
DE 178B 17/1646Z P.L. 86-36
ZKZK ZZ AOH RNI NRL D
Z 171648Z ZYH
FM USN 27
TO DIRNSA
USN 27J
INFO DIA
CNO
CINCPAC
CINCPACFLT
COMUSTDC
COMSEVENTHFLT
COMNAVFORJAPAN
CTF 72
DIRNAVSECGRU
DIRNAVSECGRUPAC
JCS NSA25X3
USM 9
NSAPAC REP VIETNAM (C)
COMUSMACV
ZIOM
SECRET COMINI CHANNELS
A. DIRNSA B2Ø5/318-64 DTG 171521Z

1. RAW TFC INTERCEPT JUST RECEIVED USN-27J TOI 170832Z

SECRET

# **SECRET**

REAFFIRMS USN-467P SPOT INTELL ITEM WHEN AN UNIDENT SOUTHERN FLEET ENTITY STATED QTE SUB-UNIT 6 ACKNOWLEDGED THE ORDER TO POSTPONE THE BATTLE UNQTE.

- 2. ONLY OTHER RELATED ITEM MAKING MENTION OF BATTLE WAS INTERCEPTED ON SHIPPING COMMS REPORTED MY 2/Q/VHS/R44-64 DTG 170938Z RE-QUOTED FYI: AIR DEFENSE HQS SENDS ((2GR G)) ESPECIALLY REINFORCE THE BORDER IN ORDER TO DEFEND AGAINST ENEMY ACTIVITIES IN THE AIR AND ON THE OCEAN. BE PREPARED FOR COMBAT.
- 3. REMAINING INTERCEPT INDICATES DRV MAINTAINING DEFENSIVE VICE OFFENSIVE POSTURE.

unclass	ified until filled)			
Supers ede	N N N N N N N N N N N N N N N N N N N	Si	ECRET	COPY NR.
ACTION P	PRECEDENCE	INFO PRECEDENCE	SPECIAL HANDLING	
	IMMED	PRIORITY	— COMINT CHAN	VRT-S
<b>6</b>				DISTRIBUTION
MCOM:	DIRNSA		DATE: 17 SEPT 64	ADP
TO:	USN-27J			PØ5 B
	USA-32			B2
	USA-57		NSA25	D~0
	USM-626J			B23 B22
				B21
				DRF
INFO:	HQ NSAPAC	CGUSAS	SA.	ADNSG AFSS FM
1111 0 8	Ne Nem Ao	PACSEC		ASALNGP
	NSAPAC REP VIE		***************************************	
	DIRNAVSECGRU USAFSS	DIRNA	/SECGRUPAC	P.L.
	OBATOD			86-36
SEC	R E T COMINT CH	ANNELS		
B2Ø5/3	819_6 <i>L</i>			}
22000	· <b>1</b> / ·· <b>4</b>			
SUBJ:	TECH BACK-UP T	O REPORTING ON DESC	OTO PATROL	
FURTHE	TR MY B2Ø5/3 <b>Ø4-</b> 6	4/121951Z AND REF U	USN-467P SPOT INTELL ITEM	t
<b>DT</b> G 17	Ø845Z NOTAL.			
I. MU	IST AGAIN EMPHAS	IZE NEED FOR REPORT	ING, VIA TECH SUPPLEMENT	' TO
SERIAL	IZED PRODUCT, T	HE BASIS ON WHICH F	PRODUCT WAS FORMED.	
2. FO	R EXAMPLE: ALT	HO CANNOT ASK U.S.S	6. MORTON TO TRANSMIT TEC	н
BACK-U	P MATERIAL THE	DESIRABILITY OF US	SN-27J/USN-27/NSA POSSESS	SION,
on Mos	T TIMELY BASIS,	OF ACTUAL RAW TRAF	FIC FORMING BASIS FOR US	N-467P
SPOT I	NTELL ITEM IS O	BVIOUS, BY SAME TO	KEN USN-27/NSA POSSESSIO	n of
RAW TR	AFFIC (ACTUAL M	SGS ETC) FORMING BA	SIS FOR THE TWO USN-27J	SPOT
			UED ON CURRENT DESOTO PA	TROI.
DRAFTE	•	RELEA	ISING OFFICER	171630
D. C.	LANG, LTCOL, USAF	, CH_B2Ø5/5174D.C.L	ANG, LTCOL, USAF, CH B2Ø5/5	174s PAGE PAGE

SECURITY CLASSIFICATION

HANDLE VIA COMINT CHANNELS ONLY

REFERS TO MESSAGE

DTG SUSPENSE AGO NR.

Ø9Ø77/17

171655Z

### (unclassified until filled)

NSA FORM N2288 REV AUG 63 (Supersedes N2288 REV JUN 61 to be used until exhausted)

## SECRET

COPY NR.

DISTRIBUTION

ACTION PRECEDENCE

INFO PRECEDENCE

SPECIAL HANDLING



DATE:

TO:

SUSPENSE

IS ALSO OBVIOUS.

- 3. AGAIN URGENTLY RESTATE REQUIREMENTS FOR ALL PRODUCERS OF SIGINT PRODUCT RELATING TO CURRENT DESOTO PATROL TO FORWARD VIA SAME PRECEDENCE AS PRODUCT REPORT ITSELF THE REQUIRED TECHNICAL INFORMATION IN FORM OF TECH SUPPLEMENTS IAW SECTION IV, PARA 5 BRAVO OF TECHINS 4014.
- 4. FOR USN-27J: REQUEST YOU IMMEDIATELY FORWARD TECH SUPPLEMENTS
  FOR YOUR TWO SPOT REPORTS (AND SUPPLEMENTS) VIA IMMEDIATE PRECEDENCE
  IAW TECHINS 4014

M/R: Field stations have not been, and are not now, adhereing to e requirements of TECHINS 4014 in the forwarding of technical back-up reports to their serialized product.

***************************************		
DRAFTER	RELEASING OFFICER	RELEASED AT (ZULU)
		2
		PAGE PAGES
DOCUMENT MARKING		2 of 2
		AGI NR.
		AGO NR.
		Ø77/17
REFERS TO MESSAGE	SECURITY CLASSIFICATION	DIG
•	HANDLE VIA COMINT CHANNELS ONLY	
AGI DTG		{
513	<del>SECRET</del>	

00 DE 19ØB 17/1748Z SEP P.L. 86-36

ZKZK OO HHA NNN NRL DE

0 17175ØZ ZYHH

FM USN 27

TO DIST QUEBEC/MIKE

NSA25X3

USN 467P

ZEM

### SECRET KIMBO

2/Q/VHN/R1Ø1-64 ST22Ø RPT 2/Q/VHN/R1Ø1-64 ST22Ø FOLLOW UP NR Ø2 TO USN-27J 2/Q1/VHN/RØ7-64 SPOT REPORT POSS ALERT OF DRV NAVAL FORCES.

THERE ARE INDICATIONS OF A DRV NAVAL UNIT IN THE VICINITY OF 18-53N 105-34E. AT 170955Z AN UNIDENT STATION INFORMED A COMRADE THU AND SUB-UNIT SEVEN TO ALLOW THE UNIT TO GO UP TO YUAN ZUONG (18-53N 105-34E). THIS POSITION WAS POINTED OUT TO BE ALONG THE SOUTHERN BANK AND 2.7 NAUTICAL MILES FROM THE UNIT'S PRESENT POSITION.

COMMENT: THIS POSITION IS APPROX 30 MILES WNW OF ENTRY POINT DELTA (18-42N 106-11E) OF DESOTO VESSEL AT 172344Z.

2ØØ

ZZ	
DE 77B 18/Ø533Z SEP P. L.	
ZKZK ZZ SOA NRL DE 86-36	
Z 18Ø534Z <b>T</b> TH	
FM USN 27	
TO DIA	
CNO	
CINCPAC	
CINCPACFLT	
COMUSTDC	
COMSEVENTHFLT	
COMNAVFORJAPAN	
CTF 72	
DIRNAVSECGRU	
DIRNAVSECGRUPAC	
DIRNSA	
JCS	
USN 27	
USN 27J	NSA25X3
	NSA25X6
COMUSTDC	
CTG 77.6	
CTG 77.7	
CTF 77	
ZEM .	
Z 18 <b>024</b> 7Z ZYH	

FM USN 467P

TO USN 27

ZEM

### SECRET KIMBO

TITLE SPOT INTELLIGENCE

ITEM P1. FUP FOL PARTIALLY GARBLED MSG PASSED AT \$\phi 247Z\$ FROM UNIDENT VESSEL TO UNIDENT SHORE BASED SHIPPING NET CONTROL STATION ("CAN SEE CLEARLY NR 946) AND (95\$\phi\$. PREPARING FOR BATTLE. MET ANOTHER (X GRPS MISSED)1 -/975 1\$\phi \phi\$ METERS) AWAY (CAN SEE CLEARLY 946) AND (59\$\phi\$ PRESENTLY PREPARING TO (GARBLED) PLEASE INFORM THE DISTRICT OSCAR OSCAR PLEASE INFORM THE DISTRICT AND OSCAR OSCAR. DISTRICT 228\$\phi \phi\$."

PARA 2. USS EDWARDS DELTA DELTA 905 AND USS MORTON DELTA DELTA 948
AT TIME OF INTERCEPT PASSED TWO FISHING VESSELS DISTANCE TWO THOUSAND
YARDS. NO CRS CHANGES OR OVERT ACTIONS MADE.

OO YDRKDA YDRKDO YDRLDN YEKAXA YEKHDH

DE YMZDAH 55B 18/0348Z SEP

ZKZK OO HHA NNN NRL DE

0 18Ø35ØZ ZYH

FM USN 27

TO DIST QUEBEC/MIKE

NSA25X3

PLUS USN 467P

ZEM

### S-E-C-R-E-T-KIMBO

2/Q/VHN/R1Ø2-64 ST 22Ø RPT 2/Q/VHN/R1Ø2-64

FOLLOWUP NR Ø3 TO USN-27J 2/Q1/VHN/RØ7-64 SPOT REPORT

POSS ALERT OF DRV NAVAL FORCES

AT 18Ø254Z, HAIPHONG INFORMED THE RADAR SITE AT MY DUC

AND/94 THE SITE IN THE VICINITY OF HON NGU

OF THE PRESENCE OF TWO (ENEMY) DESTROYERS AT Ø83ØG AND

ORDERED THE STATION(S) TO REPORT CONTINUOUSLY BACK TO ((K)).

(HAIPHONG). THE VESSELS WERE REPORTED AT A RANGE OF 18 NM

FROM AN UNDETERMINED POINT.

THIS IS THE INITIAL REFLECTION OF THE DESOTO PATROL THUS

FAR NOTED ON DRV NAVAL NETS ON 18 SEPT.

### 33

# SECRET KIMBO

ZKZK PP HHS HII NRL DE

P 18Ø356Z

FM USN-27

TO QUEBEC/TANGO

USN 467P

CINCPAC

ZEM

NSA25X3

SECRET KIMBO

DRV ST 161, 229 RPT ST 161, 229

DRV FOR PERIOD 161700Z - 171659Z SEPT 64

### I. HIGHLIGHT:

A. AT 170203Z PORT WALLUT INFORMED ALL STATIONS AND SHIPS
THAT THE 7TH FLEET WAS ACTIVE FROM ZOI ((2 GR G)) TO KHANG
NGAI (UNLOCATED). ALL STATIONS AND SHIPS WERE FURTHER INFORMED
THAT HQS REALIZED THAT THE ENEMY COULD ENTER THE GULF AND
STEAM CLOSE TO THE SHORELINE THEREBY PROVOKING THE DRV. ALL
WERE ORDERED TO GUARD AGAINST A POSSIBLE ENEMY
ATTACK FROM THE AIR OR THE SEA AND OTHER POSSIBLE PROVOCATIONS.
AT 170714Z BEN THUY INFORMED THE T-259, T-253 AND SUB-UNIT
2 THAT AT 1000G 17 SEPTEMBER, THERE WERE TWO DESTROYERS
BEARING 99 DEGREES, RANGE 28.
NAUTICAL MILES, COURSE 309 DEGREES,

SPEED 18 KNOTS. ALTHOUGH NO POINT OF REFERENCE WAS MENTIONED
OBSERVING SITE WAS PROBABLY VINH SON. ALL SHIPS WERE ORDERED TO EFFECT
ALERT CONDITION 1 AND COMMENCE PATROLS, GUARDING AGAINST A POSSIBLE
ATTACK.

II. DRV NAVY, FLEET OPERATIONS:

### A. LEVEL OF ACTIVITY:

1. DRV NAVAL COMMUNICATIONS WERE NORMAL DURING THE REPORTING PERIOD WITH TEN VESSELS ACTIVE, INCLUDING: SO-1 CLASS SUBCHASERS T-227, T-231, SWATOW CLASS PGMS T-12Ø, T-134, T-142, T-146, ¢-259, YARD PATROL VESSEL T-253, UNIDENTIFIED T-31 UNIDENTIFIED T-26.

### B. MAINLINE NETS:

- 1. COMMAND NET UNOBSERVED. ON THE ADMIN NEES, DRV NAVAL HQS HAIPHONG WAS ACTIVE WITH NORTHERN FLEET HQS PORT WALLUT, SOUTHERN FLEET HQS BEN THUY, AND SUBORDINATE ACTIVITY QUANG KHE. REMAINING COMMAND/ADMIN NETS CONSIDERED NORMAL.
- 2. ROUTINE PREFLICHT MESSAGE WAS PASSED TO NORTHERN FLEET ELEMENTS.
  - C. NORTHERN FLEET AREA, PORT WALLUT:
- 1. NORTHERN FLEET MOBILE ACTIVITY INCLUDED: SO-1 SUBCHASERS T-227, T-231, SWATOWS T-120, T-134, T-142, T-146, SUB-UNITS 1, 2, AND 3.
- 2. AT 170014Z THE T-142 WAS ORDERED QTE NOT TO FIRE UNQTE.
  ALTHOUGH NOT SPECIFIED, THIS ORDER PROBABLY REFERS TO GUNNERY
  EXERCISES (SEE FOLLOWING).
- 3. AT 170046Z THE T-227 WAS INFORMED THAT ON THE MORNING OF 17 SEPTEMBER SHE WOULD TEST FIRE HER 20MM GUNS AT HANG DUAB (UNLOCATED).
- 4. AT 170231Z THE T-120 WAS INFORMED THAT SHE WOULD RETURN TO PORT AT 1 ((5G 18 SEPTEMBER TO TAKE ON WATER.
- 5. AT 17Ø3Ø5Z THE T-231 ANCHORED UNSPECIFIED AREA, AFTERNOON AND EVENING OF 17 SEPTEMBER.

- 6. AT 170420Z THE T-146 WAS INFORMED THAT THE "ENEMY HAS THE INTENTIONS OF PROVOKING AND POSSIBLY ATTACKING BY MEANS OF THE SEA AND AIR ROUTES" SHE WAS ORDERED TO CAMOUFLAGE, PREPARE FOR A POSSIBLE ATTACK AND AWAIT FURTHER ORDERS.
  - D. SOUTHERN FLEET AREA, BEN THUY:
- SOUTHERN FLEET MOBILE ACTIVITY INCLUDED: SWATOW T-1ØN
   YARD PATROL VESSEL T-253, UNIDENTIFIED T-326, UNIDENTIFIED T-26,
   SUB-UNITS 2, 6 AND 7.
- 2. AT 170830Z, UNIDENTIFIED SOUTHERN FLEET ACTIVITY
  REPORTED THAT SUB-UNIT 6 ACKNOWLEDGED THE ORDERS WHICH POSTPONED
  THE BATTLE. SIGNIFICANCE THIS ORDER UNDETERMINED, NO OTHER OFFENSIVE
  ACTIONS INDICATED DRY NAVY COMMS.
- 3. AT 1709552 AN UNIDENTIFIED ACTIVITY INFORMED COMRADE THU AND SUB-UNIT 7 THAT THE SUB-UNIT WAS TO GO AND REMAIN AT YUAN ZOUNG (18-53H 105-34E) (See 2/Q/VHN/R101-64).
- 4. 3-5 171213Z SUB-UNIT 2 WAS INFORMED THAT THE T-326 HAD A SMALL ENGINE FITTING OUT OF ORDER.

### E. TRACKING:

	1.	HAIPH	ONE, P	ORT WA	LLUT,	BEN	THUY	TRAC	KING	CONT	ROLS V	WERE	
ACTIVE	WITH	BACH	LONG V	I, DO	SON,	HON 1	TTAN	HONG	NGU	LN M	Y DUCI	H, VIN	H
SON, AN	ID FI	Æ UNI	DENTIF	TED OR	TSTAT	ONS	. FO	RTY T	HREE	MESS	ages i	WERE	
OBSERVE	D. I	DESOTO	PATRO	L PROB	ABLY	REFL	ECTED	IN O	NLY F	IVE	OF TR	ACKING	,
MESSAGE	s.			· •								NSA25	5X3
III. [		DESOTO PATROL PROBABLY REFLECTED IN ONLY FIVE OF TRACKING  ACTIVITY:  REFLECTIONS DESOTO PATROL NOTED IN AVAILABLE											
A.	WITH BACH LONG VI, DO SON, HON MATT, HONG NGU LN MY DUCH, VINH ND FIVE UNIDENTIFIED OUTSTATIONS. FORTY THREE MESSAGES WERE ED. DESOTO PATROL PROBABLY REFLECTED IN ONLY FIVE OF TRACKING ES.  ACTIVITY:												
INI	ERCE	PT.											

PP /	
DE 94B 18/Ø6432 SEP	P.L.
ZKZK PP HHA NNN NRL DE	86-36
P 18Ø646Z	
FM USN 27	
TO DIST QUEBEC/MIKE	
PLUS	
USN 27J	NSA25X3
USN 467P	
ZEM	

### SECRETKIMBO

2/Q/VHN/R1Ø3-64 ST 22Ø RPT 2/Q/VHN/R1Ø3-64 ST 22Ø FOLLOW UP NR Ø1 AND FINAL TO 2/Q/VHN/R99-64 SPOT REPORT.

- I. PROBABLE DRV REACTIONS TO PRESENCE OF DESOTO PATROL.
- 1. THROUGHOUT THE DAY OF 17 SEPTEMBER DRV NAVAL ENTITIES WERE AWARE OF THE PRESENCE OF THE DESOTO VESSELS. ALL INTERCEPT TENDS TO IMPLY THAT THE DRV NAVY ASSUMED A DEFENSIVE POSTURE AND WAS NOT PREPARING TO REACT OVERTLY AS EXPERIENCED ON 2 AND 4 AUGUST. THERE IS BUT ONE MSG OF UNDETERMINED SIGNIFICANCE WHICH STATED THAT SUB-UNIT 6 (A SOUTHERN FLEET ENTITY) ACKNOWLEDGED ORDERS WHICH POSSIBLY STATED THE BATTLE HAD BEEN POSTPONED.
- 2. AT 170054Z PORT WALLUT REPORTED THE PRESENCE OF THE QTE SEVENTH FLEET UNQTE TO ALL SHIPS AND STATIONS ((A)). THEY WERE DIRECTED TO DEFEND FORCIBLY IN THE GENERAL SOUTHERN AREA AND GUARD AGAINST ENEMY ATTACK BY SEA OR AIR. AT 170429Z PORT WALLUT INFORMED THE SWATOW T-146 THAT THE ENEMY HAD INTENTIONS

OF PROVOKING AND ATTACKING THE DRV ON 17 AND 18 SEPTEMBER. ((B))
PORT WALLUT AGAIN AT 170514Z ADMONISHED AN UNIDENT STATION TO
CAMOUFLAGE AND PREPARE FOR POSSIBLE ATTACKS. AT 170714Z BEN THUY
INFORMED THE SWATOW T-259, YP T-253, AND SUB-UNIT 2 THAT THE
1000G OBSERVATION FROM AN UNSPECIFIED LOCATION CONSISTED OF TWO
DESTROYERS BEARING 99 DEGREES, RANGE 28 NAUTICAL MILES, COURSE
309 DEGREES, SPEED 18 KNOTS. ((C)) ALL STATIONS WERE DIRECTED TO
ASSUME ALERT CONDITION ONE. THIS OBSERVATION WAS PROBABLY TAKEN
BY VINH SON RADAR SITE THUS LOCATING PATROL IN VICINITY 17-52N

E (NEAR POINT BRAVO) AT TIME OF SIGHTING. AGAIN AT 170920Z UNSPECIFIED (PROB VINH SON) STATION REPORTED THE SAME INFORMATION WITH A TIME OR SIGHTING OF 1020G. AT 170955Z COMRADE THU OF SUB-UNIT 7 WAS PERFITTED TO TAKE HIS UNIT TO XUAN ZUONG (18-53N 105-34E). THIS POSITION IS APPROX 30 MILES WNW OF DESOTO VESSELS ENTRY TO POINT DELTA (18-42N 106-11E). ((D)) PORT WALLUT REPORTED THE DESTROYERS POSITION AS 46 DEGREES APPROX RANGE 26 MILES. COURSE 328 DEGREES, SPEED 15 KNOTS FROM AN UNSPECIFIED POSITION. TIME OF OBSERVATION REPORTED AT 1430G AND ONCE AGAIN PROBABLY REPORTED FROM VINH SON.

3. DRV TRACKING FACILITIES OPERATED AT A NORMAL LEVEL ON 17 SEPTEMBER, PASSING APPROXIMATELY 75 MESSAGES, ONLY FIVE OF WHICH REFLECTED THE MOVEMENTS OF THE DESOTO PATROL. ALTHOUGH NOT OBSERVED ON THE TRACKING NET, THE RADAR SITE AT VINH SON (17-57N 106-30E) PROBABLY TRACKED THE VESSELS IN THE VICINITY OF POINT BRAVO AT APPROXIMATELY 170320Z. AT 170604Z, VINH SON REPORTED THE VESSELS TO BE AT 18-06N 106-53E. THE PATROL WAS SUBSEQUENTLY TRACKED BY HON MATT (18-47N 105-58E) FROM 170945Z AT 19-39N 106-22E ON A NORTHWESTERLY COURSE TO 18-43N 106-20E AT 171000Z,

THENCE NORTHEASTERLY TO 18-53N 106-32E AT 171135Z WHERE TRACKING CEASED.

- 4. THIS WILL BE A FINAL REPORT IN THIS SPOT REPORT SERIES.

  SUBSEQUENT REFLECTIONS OF DRV REACTION WILL BE PUBLISHED IN A

  NEW SPOT SERIES OR OTHER APPROPRIATE VEHICLE.
- ((A)) 2/Q/VHN/R99-64
- ((B)) 2/Q1/VHN/R1Ø-64
- ((C)) 2/Q1/VHN/R11-64
- ((D)) 2/Q1/VHN/R1Ø1-64

6Ø3

NNNN

00
DE51 18/Ø935Z
ZKZK OO HHA NRL DR
O 18Ø92ØZ ZYH
FM USN 27J
TO QUEBEC ONE/CHARLIE
/AFSSO SAC
/AFSSO CONAD
/AFSSO TAC
COMNAVFORJAPAN
1/USN 467P
COMNAVPHIL
COMTAIWANDEFCOM/US
NSA25X3
USN 39
ZEM
SECRET-KIMBO
DESOTO SUPPORT
2/Q1/VHN/R18-64 RPT 2/Q1/VHN/R18-64, ST 22Ø
FOLLOWUP NR 10 TO 2/Q1/VHN/R07-64, SPOT REPORT DTG 170315Z
POSS ALERT OF DRV NAVAL FORCES
1. MSG INTERCEPTED DIRECTING TO TAKE PRECAUTIONS
AGAINST SOUTH VIETNAMESE VESSELS TAKING ADVANTAGE OF AMERICAN
SHIPS AS PRESENCE TO ATTACK THE SHORE. RELY ON HEADQUARTERS TO
CONTROL THE SITUATION. PRECAUTIONS AGAINST AIR ATTACK ON
PORT GAINH WAS NOTED IN GARBLED MSG WHICH ALSO MADE  SECRET KIMBO

REFERENCE TO QTE AVOID PROVOCATION UNQTE AND QTE PROMOTE DISPERSION AND CAMOUFLAGE UNQTE.

2. FOL VESSEL MOVEMENTS DIRECTED:

2ØØ

SWATOW PGM T-255 AND T-259 RETURN PORT AT 181200Z AND REPORT SITUATION OF BACH ((1GR G)) TO GIANH RIVER AREA.

SWATOW PGM T-253 REMAIN QUANG LOC (U/L).

T-326 (UXI) RETURN PORT TONIGHT (18 SEP), FOSS PORT GIANH.

# TOP SECRET

ZKZK OO ZAD

ZKZK OO ZSL ZLA AOH HII DE

00 RUEPCR 378

DE RUMGUN 289 18/1256Z

Z 0 181256Z

FM CTG SEVEN SEVEN PT SIX

TO RUATUL/BVKG/COMSEVENTHFLT

RUHLHL/CINCPACFLT

INFO RUEKDA/JCS

RUECW/CNO

RUHLHQ/CINCPUCN

RUMFUI/ULKT/CTF SEVEN SEVEN

RUEPCR/WHITE HOUSE

RUEPCR/STATE DEPARTMENT

RUEKDA/SEC DEF

RUEPIA/CIA

RUEPCR/DIRNSA

RUMJIR/AMEMB SAIGON

RUMSMA/COMUSMACV

RUMFS/COMNAVPHIL

RUMFCR/CTU SEVEN SEVEN PT SIX PT SIX

RUMFKB/CTU SEVEN ZERO PT TWO PT ONE

RUEAHQ/DIA

BT

### TOPSECRET

TONKIN GULF DESOTO PATROL (S)

SITREP TWO

# TOP SECRET

# —TOP SECRET

A. COMSEVENTHFLT 120633Z

PT BOATS. FLARES INCLUDED

- B. MY 180001Z
- 1. 18123ØZ NAVY PEON POSIT IARRN OPERATE,
  REQUESTING AIR IMVER REPORTS FIRING ON CLOSING TGTS.
  BHR LAUNCHED 2 F8 18124ØZ. CONSTEL 2 F4B CTLD I.
  BOTH CVA HAVE 4A4/2 AIH COND I LOADED FOR
- 2. 181145Z WAVY PEON REPORTS QUOTE BELIEVE
  SITUATION IN HAND AT PRESENT. DO NOT
  REPEAT NOT REQUIRE ADDITIONAL ACFT. OVERHEAD UNQUOTE.
  GP-1

ΒT

# **CONFIDENTIAL**

... IC CRIVIS CRIVIC CRIMIC CRIMIC CRIMIC CRIMIC CRIVIC CRIMIC CR

ZZ YEKAAH

DE YADLKR

ZKZK ZZ ZZZ DE

ZYH

FM COMNAVFORJAPAN

TO DIRNSA

ZEM

### CONFIDENTIAL

FOLLOWING RECEIVED FROM CTG 77.6.6 OVER LIGON NET.

AT 181233Z AM FIRING ON CLOSING TARGET. REQUEST COVER

MSG WAS SENT TO USTDC FOR RELAY.

C FM 18/1301Z SEP DTG 181301Z

### 38

# SECRET KIMBO

P.L.

ZZ DE 174B 18/1337Z SEP

ZKZK ZZ SOA NNN NRL DE

Z 181338Z ZYH

FM USN 27

TO DIST QUEBEC/MIKE

ZEN USN 467P

ZEM

### SECRET KIMBO

2/Q/VHN/R1Ø5-64 ST 22Ø RPT 2/Q/VHN/R1Ø5-64 ST 22Ø
FOLLOWING MESSAGE PASSED FROM PORT WALLUT TO UNIDENTIFIED
ENTITY AT 181Ø38Z: //2 PART MESSAGE COMPLETE//
NR 32. TO ALL STATIONS. THE ENEMY IS CARRYING OUT PROVOCATIONS: ALL STATIONS WILL INCREASE THE STRENGTH OF ((THEIR))
AREAS; ((BE ABLE TO)) DISTINGUISH AMERICAN SHIPS; SOUTHERN
AREA. TRY YOUR BEST TO AVOID PROVOCATIONS; HOLD AGAIN THE
PROPOSAL OF NEW OPERATIONS OF KH 1ØØ ((A)); WARD OFF ENEMY
AIRCRAFT ATTACKS. ALL STATIONS PROMOTE DISPERSING ((1GRU))
PREPARE ALL TO BE READY. SUGGEST SHIPS IN THE SOUTHERN
AREA ((BEWARE)) U.S. ATTACK RAIDER SHIPS ENTERING INTO
SHORE. THANK
((A)) AS IN TEXT, MEANING UNKNOWN

Supersedes N2288 REV JUN 61 o be used until exhausted)	<u> </u>	ITY CLASSIFICATION	
ACTION PRECEDENCE FLASH	INFO PRECEDENCE IMMED	SPECIAL HANDLING NONE	
ROM: DIRNSA		DATE: 16 SEP 64	ADN ADP
ro: USN-27 USN-27J	USM-626J USM-9		PØ5 PØ4 D31 D32 B
USAFSS CUSASA  SUSLO (M) HQ NSAPAC ASSTDIRNAVSECGR	NSAPAC RE  CUSASAPAC  PACSECRGM  DIRNAVSEC  DIRNAVSEC	GRUPAC	B2 86-3 B22 B21 B23 B24 B26 AUSLO PØ55 ADNSG
TOPSECRET DINA	R.		/NsA25X3
B2Ø5/316-64			NSA25X6
SUBJECT: SIGINT READI	NESS		
1, IN VIEW OF RECENT	ACTIONS AGAINST T	HE DESOTO PATROL IN THE GULF	
TONKIN, SIGINT READ	DINESS BRAVO IS DE	CLARED AT ACTION	
ADDRESSEES THIS MESSAG	E. 2. REPORTING	TO BE ACCOMPLISHED IAW	\
FOLLOWING: A. ALL FI	ELD STATIONS REPO	RT DRV UNCODED REFLECTIONS/	
REACTIONS TO DESOTO PA	ATROL AS OBSERVED	IAW TECHTÜS 4014 AND 4019 AT	
PRECEDENCE APPROPRIATE	TO SIGNIFICANCE	OF ACTY. ASSURE THAT USN-46'	7.
(ROUTING DESIGNATOR	), CINCPAC, C	INCPACELT, COMSEVENTHELT,	P.L. 86-36
COMNAVPHIL, COMNAVFORJ	JAPAN, NSAPAC REP	vietnam (%), usn-27,	]
USN-39, AND ALL CVA DE	CTS WESTPAC ARE IN	NCLUDED AS RECIPIENTS ALL	
DRAFTER  D. W. TRITSCHLER, B205		LANG, LTCOL, USAF, CH B2Ø5, 517	RELEASED AT (2010)  181335  2  45 PAGE PAGES  1 OF 2
			AGO NR. Ø9Ø18/18
REFERS TO MESSAGE	SECI	URITY CLASSIFICATION	181347Z
AGI DTG SUSPENSE	TOP S	ECRET DINAR	

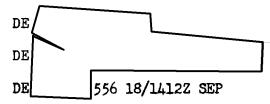
### (confidential HVCCO until filled) NSA FORM N2288 REV AUG 63 (Supersede's N2288 REV JUN 61 COPY NR. <del>SECRET</del> to be used until exhausted) ACTION PRECEDENCE SPECIAL HANDLING DISTRIBUTION ROM: DATE: TO: REPORTS, WRITING IN TO ESTABLISHED DISTRIBUTIONS AS REQUIRED. HOUR REPORTING NOT RPT NOT REQUIRED. IMPORTANT THAT TECH DATA FORMING BASIS ALL REPORTS BE FORWARDED SOONEST POSSIBLE TO DIRNSA AND FLAG ALL REPORTS SIGINT READINESS BRAVO OUTBOARD. NSA25X3 WILL PROVIDE TIMELY WRAP-UP REPORTING AS REQUIRED OF ALL В. NSA25X6 REFLECTIONS/REACTIONS. 3. FOR APPREC YOU ARRANGE SUCH PARTICIPATION AS YOU DEEM APPROPRIATE PØ5, Dr. Shinn PROPOSED BY: COMCUR: NSA25X6 B Group, ADP, R: Instructions to field units for reporting developments under SIGINT READINESS BRAVO OUTBOARD. This action approved by Chief, B2 and Chief, PØ5.

		1
DRAFTER	RELEASING OFFICER	RELEASED AT (ZULU)
		2
		PAGE PAGES
DOCUMENT MARKING		2 <sub>0F</sub> 2
		AGI NR.
		AGO NR. Ø18/18
REFERS TO MESSAGE	SECURITY CLASSIFICATION	DTG
30		

AGI DTG

SUSPENSE

TOP SECRET DINAR



"Р.L. 86-36

ZKZK RR RNI DE

0 1814Ø8Z ZYH

FM DIRNSA

TO OSCAR/VICTOR XRAY

USN 467P

ALL CVA NSG DETS WESTPAC

ZEM

SECRET KIMBO CHANGE 2 2/Q/VHN/R12-64

CHANGE 2

DRV NAVAL MESSAGE POSSIBLY REFERS TO "BATTLE POSTPONMENT"

1. CONTINUED ANALYSIS OF A DRV NAVAL MESSAGE PASSED AT 170834Z BY UNIDENTIFIED CORRESPONDENTS INDICATES THE MESSAGE SHOULD READ:

"SUB-UNIT 6((1)), (C VAL LET US KNOW) IF YOU HAVE RECEIVED ORDERS TO FIGHT. ((SIGNED)) DINH((2))

2. CHANGE TITLE TO READ: "DRV NAVAL MESSAGE POSSIBLY REFERS
TO "BATTLE ORDERS."

- ((1)) AN ELEMENT OF SOUTHERN FLEET AND PROBABLY COMPRISED OF THREE VESSELS.
- ((2)) PROBABLY THE INDIVIDUAL PREVIOUSLY IDENTIFIED AS DEPUTY COMMANDER OF SUB-UNIT AND SKIPPER OF SWATOW 495.

# TOP SECRET

ZKZK OO ZAD ZHA DECA837

ZKZK OO ONN ZSL DEDZB13Ø

CDA 435VV KCG489VV PHAHØ52B327VH068ØTFC681UN16Ø

OO RUEPCR RUEPIA

DE RUMGUN 315 18/1426Z

0 181426Z

FM CTG SEVEN SEVEN PT SIX

TO RUATUL/COMSEVENTHFLT

RUHLHL/CINCPACFLT

INFO RUEKA/JCS

RUECW/CNO

RUHLHQ/CINCPAC

RUMFUKDZU5KT/CTF SEVEN SEVEN

RUEPCR/WHITE HOUSE

RUEPCR/STATE DEPT

RUEKDA/SEC DEF

RUEPIA/CIA

RUEPCR/DIRNSA

RUMJIR/AMEMB SAIGON

RUMSMA/COMUSMACV

RUMFS/COMNAVPHIL

RUMFCR/-ØEV/CTU SEVEN SEVEN PT SIX PT SIX

RUAGFL/M3TC/CTU SEVEN ZERO PT TWO PT ONE

RUEAHQ/JCS

TOPSECRET

TONKIN GULF DESOTO PATROL (S)

SITREP FOUR

A. COMSEVENTHFLT 12Ø633Z

# TOP SECRET

# TOP SECRET

- B. MY 181337Z
- 1. 181355Z WAVY PEON REPORTS HE HAS
  HELD TOTAL OF FIVE HOSTILE SURF TGTS AND HAS XARED ON ALL GR
  REPORTS BELIEVE THREE TGTS SUNK.
- 2. NEGATIVE DAMAGE TO DESOTO SHIPS 181408Z.
- 3. 1814Ø8Z. WAVY PEON REPORTS PROCEEDING TO POINT NORTHEAST OF POINT ALFA GUND WILL AMPLIFY INFO SENT PREVIOUSLY. ALL QUIET AT PRESENT. GP-1

ZZ			**	
DE	77 18	3/4412	SEP	

P.L. 86-36

ZKZK ZZ HHA DE

Z 18144ØZ ZYH

FM USN 27J

TO USN 27

INFO DIRNSA

ZEM

SECRETKIMBO

DESOTO SUPPORT

- A. USN-27 181338Z
- 1. MESSAGE REPORTED REF A INTERCEPTED THIS STA AND REPORTED AS FOL:

RADIO STATIONS PROMOTE DISPERSION AND CAMOUFLAGE AND PREPARE THE SURFACE PREPARATIONS. TAKE PRECAUTIONS AGAINST THE SVN SHIPS TAKING ADVANTAGE OF THE AMERICAN SHIPS TO ATTACK AND RAID THE COAST. THANH NVN

2. CACS DAIR SUCQ TIDENSIPHAAF HANS NGUYJ TRANG CHUAANR BIJ
CACS MAWTJ SAWNR SANGF. DEEF PHOCGF TAUF MIEENF NAM LOWIJ
ZUNGJ TAUF MYX TAANS COONG BIEETJ KICHS VWOF BOWF. THANH
3. MSG INTERCEPTED AT 1001Z. TEXT ESSENTIALLY SAME AS MSG
INTERCEPTED AT 1004Z WITH ADD AS FOL: TAKE PRECAUTIONS AGAINST
ENEMY AIR ATTACK. DEEF PHONGF MAYS BUY DICHJ TAANS COONG

# SECRET

DE RUEPCR 194 18/2053Z

Z 182Ø52Z

INFO RUEPWW/WHITE HOUSE

RUEHCR/STATE DEPT

RUEPIA/CIA

RUEPCR/NSA

Z 181542Z

FM CTU 77.6.6

TO AIG 181

RUMSSA/COMUSMACV

ZEN/CTF 77

RUMFUAO/C70G/CTF 76

ZEN/CTG 77.7

ZEN/CTG 77.6

RUWDAF/MOPHOTOUPAC

ZEN/NAVCOMMSSA PHIL

BT

### SECRET

AMPLIFYING REPORT ON DESOTO 181327Z SITREP

- 1. SITREP FOLLOWS IN TWO PARTS FACTS AND OPINIONS .
- A. AT 181992H MORTON AND EDWARDS STEAMING IN COLUMN DISTANCE  $2\phi\phi\phi$  YDS COURSE 13 $\phi$  SPEED 2 $\phi$  KTS CONDITION OF READINESS THREE, AT LAT 15-48N LONG 1 $\phi$ 6-48.6E.
- B. MADE SURFACE RADAR CONTACT AT 181943H BRG 118 RANGE  $2\phi$ ,  $5\phi\phi$  YDS TRACKED ON COURSE 213 AT 17 KTS NO LIGHTS SHOWING. WATCHED CONTACT CLOSING UNTIL A 11,5 $\phi\phi$  YDS WITH A 15 $\phi$ -34 $\phi\phi$  YD CPA.

PAGE 2 RUMFCR 417 S E C R E T

-SECRET-

# - SECRET

- C. AT 181950H WITH TARGET AT APPROX 9500 YDS TURNED RIGHT 30 DEGREES AND INCREASED SPEED TO 25 KTS TO CLEAR CONTACT MORE. AT 2014 TURNED RIGHT 60 MORE DEGREES WHEN RANGE CONTINUED TO CLOSE CONTACT SIT TO 2 CONTACTS CAME RIGHT AND INCREASED SP TO 23 KNOTS. HEARD HYDROPHONE EFFECTS ON SAME BEARING. (NOTE: TRAINING OF SNARMEN CONDUCTED YESTERDAY.)
- D. 182000H SSS COND OF READINESS ONE BOTH SHIPS TURNED 60 DEGREES FURTHER RIGHT TO EVADE TORPEDOES IN CASE FIRED.
- E. 182006H MADE SURFACE CONTACT BRG 292 RANGE 11,200.
- F. 182008H CHANGED COURSE TO 160. AND SPEED TO 15 KNOTS TO PASS BETWEEN CONTACTS IN CASE FRIENDLY.
- G. NO CONTACTS SHOWED ANY LIGHTS.
- H. 1820154H DECIDED TO MOVE BETWEEN AND AWAY FROM TARGETS RAPIDLY.
- I. 182018H CONTACTS ON BOTH BOWS CLOSING TRACKED AT SPEEDS FROM 22-35 KNOTS.
- J. 182019H AT BEARING 7 RANGE MILES DIRECTED MORTON FIRED ONE WARNING SHOT AHEAD OF CONTACTS ON PORT BOW.
- K. 182020H WHEN TARGETS CONTINUED TO CLOSE RAPIDLY ORDERED MORTON TO OPEN FIRE.
- L. AT 182022H DIRECTED EDWARDS TO FIRE WARNING SHOT AHEAD OF CLOSING PAGE 3 RMFCR 417B S-E-C-R-E-T TARGET ON HIS SIDE.
- M. 182023H MORTON CEASED FIRE, HITS OBSERVED, ONE TARGET DISAPPEARED OTHER OPENED RAPIDLY TO SOUTHWEST.
- N. AT 182025Z DIRECTED EDWARDS TO OPEN FIRE ON TARGET CLOSING ON HIS SIDE. FOUR HITS OBSERVED BY EDWARD TARGET APPEARED AND CEASED FIRE AT 182032H.

# SECRET

# SECRET

- O. 182028H MORTON FIRED WARNING SHOT AT TARGET BEARING 145-45000 WITH HYDROPHONE EFFECTS OPENED FIRE AT 2026H. THREE HITS OBSERVED TARGET FADED.
- P. BOTH SHIPS FIRED ON TARGET AT \$679-85\$\$\$\$ AT 2136 ONE DIRECT HIT BY MORTON AND FIVE HITS OBSERVED BY EDWARD. TARGET DISAPPEARED.
- Q. 182137H CEASED ALL FIRING.
- R. NO TARGETS VISUALLY SIGHTED. NO DESCRIPTION POSSIBLE.

  TOTAL ROUNDS FIRED BY MORTON 56-5 INCH 128-3 INCH. BY EDWARDS

  205 INCH 6005 INCH NO KNOWN ROUNDS FIRED AT EITHER MORTON OR EDWARDS.
- S. NO KNOWN TORPEDOES FIRED AT EITHER SHIP.
- T. ALL CONTACTS RADAR
- 3. OPINIONS TYPE SHIP NOT KNOWN COULD BE SWATOWS OUTSIDE OF GUN RANGE. IF SWATOWS ONLY EXPLANATION FOR NOT USING ALL OF SPEED IS UNSURE OF DESTROYER POSITIONS.

GP-3

# TOP SECRET

Z 18155ØZ

FM JCS

TO UHPA/CINCPAC

INFO RUPB/CINCPACFLT

BT

### TOPSECRET JCS 8790

1. ANSWERS TO FOLLOWING QUESTIONS REQUIRED ASAP

### AT HIGHEST LEVELS:

- A. WAS IT INTENTIONAL ATTACK?
- B. WAS TARGET FIRING?
- C. WHAT WAS THE TARGET?
- D. WHAT MANEUVERS DID THEY MAKE?
- 2. REQUEST REPLY IN PARTS IF NECESSARY. OP-3

ZKZK OO DZI ZHA DELAA545LDA824ZDA327AHL6Ø5

DE 199B

ZKZK OO NOL NNN NSD NRL DE

86-36

0 181614Z ZYH

FM USN 27

TO DIST QUEBEC/INDIA

PLUS ALL CVA NSG DETS WESTPAC

USN 467P

USN 27J

ZEM

### SECRET KIMBO

2/Q/VHS/R46-64 ST22Ø FOR EVALUATION SIGINT READINESS BRAVO, OUTBOARD, REPORT NUMBER 2.

DRV SHIPPING COMMS REFLECT PRESENCE OF DESOTO PATROL.

AT 181419Z THE CARGO VESSEL THONG NHAT INFORMED HAIPHONG IN

A MULTI-SUBJECT MESSAGE THAT QTE THE ENEMY SHIP WAS SOUTHEAST

OF HON MATT AND AT 21Ø55 ((SIC)) ADDITIONAL ENEMY ((1GR U)).

UNITS PREPARE FOR BATTLE UNQTE.

IMMEDIATE

COPY NR.

DISTRIBUTION

(S	upe	rsede	s	N 2	288	REV	JUN	61
to	be	used	u	nt i 1	e xF	auste	d)	

ACTION PRECEDENCE INFO PRECEDENCE IMMEDIATE

NSAPAC REP VIETNAM (2)

NONE

ROM:

DIRNSA

DATE: 18 SEPTEMBER 1964

В B2

ADP

DRF

PØ5

B26

NSACC

TO:

USN-27 INFO: USN-27J

TOPSECRETDINAR

B26/405/64

SUSPENSE E

WS 53Ø

HAVE URGENT REQUIREMENT HIGH LEVEL SOURCE FOR ANY SIGINT

ANSWERS TO FOLLOWING QUESTIONS RELATING TO CURRENT DESOTO INCIDENT:

- A. WAS IT INTENTIONAL ATTACK?
- B. WAS TARGET FIRING?
- C. WHAT WAS THE TARGET?
- D, WHAT MANEUVERS DID THEY MAKE?

This action directed by Gen. Blake.

DRAFTER	RELEASING OFFICER	RELEASED AT (ZULU)
/B26 <b>Ø</b> 5/ <b>47</b> 18	/сн/в26/3:	18173Ø Z 24Ø PAGE PAGES 1 OF 1
	AGO NR	
REFERS TO MESSAGE	SECURITY CLASSIFICATION	DTG
60 N		1817482
AGI O	TOP SECRET DINAR	-

NSA FORM N2288 REV AUG 63 (Supersedes N2288 REV JUN 61 to be used until exhausted)	SECKI		COPY NR.
ACTION PRECEDENCE	INFO PRECEDENCE	SPECIAL H INDLING	
PRIORITY	PRIORITY	NONE (LIZ) (IOH	DISTRIBUTION
ROM: DIRNSA		DATE: 18 SEP 64	ADP A
TO:			DRF A2 2
USA32			A232 P. L. 5 86-36
			B2 B231
			PØ5 PØ55
INFO:			Til
NSAPACREP PH.		NSA25	х3
NSAPAC REP V			
AFSS/FM (COU	RIER)		
SECRET KIMBO			
<b>A2/</b> 3283			
1. DURING PERIOD OF	F SIGINT READINESS BR.	AVO OUTBOARD REQUIRE FOLI	.ow-
ING ACTIONS: REPORT	r (PRIORITY PRECEDENC	E) TO AND DIRNSA	
(DDI LIZ AND IOH) A	NY WEATHER REPORTING	THAT WOULD SUGGEST MOVEME	TVT
DEPLOYMENT OF VIETNA	AMESE/CHICOM FORCES.	GENERAL GUIDANCE PROVIDE	ZD
TECHINS 7002.	•		
• • • • • • • • • • • • • • • • • • • •	OUEST THE FOLLOWING F	ROM NORTH VIETNAMESE COMM	IINT
CATION ENTITIES:	gonor inn romowing in	TOTAL WOLLD VIDINGEDOUS CONT.	NONE -
	EARING ON DRV AIR DEF	ENSE (VHZ) AND VHA/VHV	
COMMUNICATIONS.			
B. ALL HALF-HOURLY	WEATHER APPEARING ON	ANY VHT ENTITIES AND ON	
CSTG 50201.	RELEA	SING OFFICER	RELEASED AT (ZULU)
T T IISN	, CH A232,5196s	CAPT USN, CH A2	181715 Z
NG ADI OCK	, on A2)2, 11708	ORIT ODN, OH RE	1 or 2
	P.L. 86-36		AGI NR.
			AGO NR. Ø9Ø97/18
REFERS TO MESSAGE	SECUR	HTY CLASSIFICATION	181749Z
GO AGI			
DTG SUSPENSE	SECR	<del>ET KIMBO</del>	

NSA FORM N2288 REV AUG 63 (Supersedes N2288 REV JUN 61 to be used until exhausted)	SECRET KIMBO	COPY NR.
CTION PRECEDENCE	INFO PRECEDENCE SPECIAL H INDLING	
KOW:	DATE: 18 SEP 64	DISTRIBUTION
O:		
. OTHER THAN NORMALL	y transmitted terminal air forecasts on v	HT
ntities and CSIB 5020		
. OUT OF AREA/COUNTS	Y WEATHER DATA REQUEST.	
. NORTH VIETNAMESE W	EATHER APPEARING ON ANY ENTITY.	
F. INTRODUCTION OF AN	Y ENCRYPTION SYSTEMS	
B23, B231,  4/R: Providing guidaralert conditions.	USAF  ace to field stations in reporting under p  CAPT, USAF/A2321/4207s	NSA25X3 P.L. 86-
DRAFTER DOCUMENT MARKING	RELEASING OFFICER	PAGE PAGES
		AGI NR.  AGO NR.  Ø97/18
REFERS TO MESSAGE	SECURITY CLASSIFICATION	DTG. WY//18
GO KGI DTG Kuspense	SECRET KIMBO	

DE L	
ZKZK ZZ HHA NRL DE	
H/W CORRECTED COPY DESTROY ALL OTHERS	
DE1Ø1	
ZKZK ZZ HHA BRL DE	
Z 181945Z ZYH	
	$\int$
FN USN-27J	NSA25X3 P.L. 86-36
TO QUEBEC ONE/CHARLIE	1.11. 00 30
/AFSSO SAC	
AFSSO CONAD	
AFSSO TAC	
COMNAVFORJAPAN	
(USN 467P	
COMNAVPHIL	
COMTAIWANDEFCOM/US	

### -SECRET-KIMBO-

ZEM

#### SECRETKIMBO

DESOTO SUPPORT

2/Q1/VHN/R2Ø-64 RPT 2/Q1/VHN/R2Ø-64 ST22Ø SPOT REPORT DRV PREPARATIONS AGAINST ATTACK.

1. IN A MESSAGE INTERCEPTED IN FOUR PARTS FROM 181719Z TO
181826Z FROM POSS BAI CHAY ADDRESSED TO ALL STATIONS AND THE
SWATOW PGM-S T-12Ø, T-134 AND THE SO-1 SUBCHASER T-227, TWO
AMERICAN DESTROYERS WERE REPORTED 4Ø NAUT MILES EAST OF HON MAT
(18-43N 1Ø5-57E). AN AREA DIRECTIVE WITHIN THE MESSAGE INDICATED
IT WAS PRIMARILY FOR NAVY AND AIR DEFENSE AND ALL STATIONS SHOULD
QUOTE COMPLETELY DISPERSE ((1GR U)) - REINFORCE AREAS - PREPARE MAINTAIN EXACTLY INTENTIONS ((1GR U)) ((MINHS-SIC)) ((1GR U)) HAS
JUST BEEN PUBLISIZED ((2GR U)) EXTERMINATE ENEMY UNQUOTE. THE
MESSAGE CONTINUED WITH A TONE THAT INDICATED FEAR ON AN ATTACK
AND INSTRUCTED THAT COMMUNICATIONS BE MAINTAINED IN THE AREA.
IT ENDED WITH QUOTE THE WARSHIP IS DOING EXACTLY WHAT ((1GR U))
SAID THAT IT WOULD UNQUOTE.

6\$4 18/1956Z SEP

P.L. 86-36

ZKZK OO RNI DE

0 181948Z ZYH

FM DIRNSA

TO OSCAR/VICTOR XRAY

USN-467P

ALL CVA NSG DETS WESTPAC

ZEM

SECRET KIMBO

2/0/VHN/R14-64 ST 22Ø

DRV ANTICIPATES ATTACK BY SOUTH VIETNAMESE VESSELS

FURTHER STUDY OF THE DRV NAVAL MESSAGE REPORTED IN 2/0/VHN/

B1Ø5-64 INDICATES THAT DRV NAVAL AUTHORITIES FEAR SOUTH VIETNAMESE

SHIPS MIGHT TAKE ADVANTAGE OF THE SITUATION IN THE GULF OF

TONKIN:

"NUMBER 32. TO ALL STATIONS: THE ENEMY IS ADVANCING TO PROVOKE ((US)). ALL STATIONS STRENGTHEN YOUR AREAS AND DISTINGUISH BETWEEN AMERICAN AND SOUTH VIETNAMESE SHIPS.

AVOID PROVOKING ((THEM)). ADOPT THE NEW OPERATIONAL GUIDELINES OF K-1 ((UNIDENTIFIED COMMAND AUTHORITY, NORTHERN FLEET AREA)). ALL STATIONS DISPERSE ((1 GR U)).

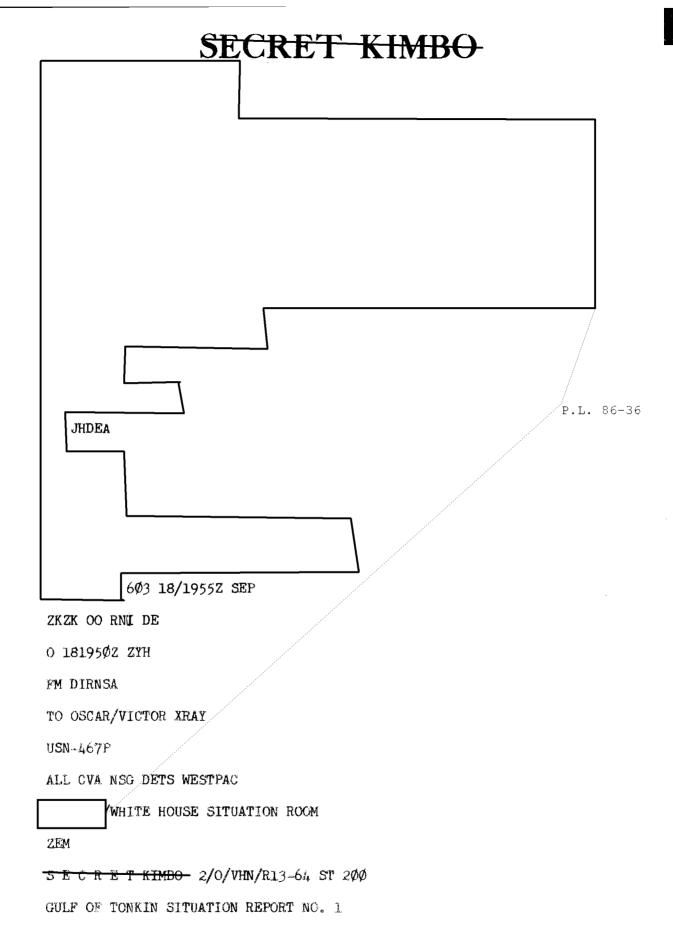
MAKE PREPARATIONS FOR EVERY POSSIBILITY AND BE READY TO DEFEND AGAINST SOUTH VIETNAMESE SHIPS TAKING ADVANTAGE OF THE ((PRESENCE OF)) U.S. SHIPS TO ATTACK THE SHORE.

((SIGNED))

THANH

COMMENT:

IN LIGHT OF THE ABOVE, IT APPEARS THAT THE DRV IS NOT ONLY APPREHENSIVE OF U.S. ACTIVITIES IN THE GULF OF TONKIN, BUT IS CONCERNED THAT THE SOUTH VIETNAMESE MAY LAUNCH RAIDS ALONG THE COAST OF THE DRV UNDER COVER OF ANY CONFUSION CAUSED BY THE PRESENCE OF U.S. SHIPS.



THROUGHOUT THE DAY OF 17 SEPTEMBER 1964, DRV NAVY MESSAGES INDICATED THAT THEY WERE AWARE OF THE PRESENCE OF U.S. DESTROYERS IN THE GULF OF TONKIN. THOUGH ONE MESSAGE ON THAT DAY ASKED A NAVAL ELEMENT IF IT HAD RECEIVED ORDERS TO FIGHT, THERE WERE NO FIRST INDICATIONS OF HOSTILE INTENT. MOST MESSAGES ALERTED FLEET ELEMENTS TO THE PRESENCE OF HOSTILE SHIPS AND ADVISED THEM TO GUARD AGAINST POSSIBLE ATTACK.

THE U.S. DESTROYERS BEGAN THE PATROL AT 2336Z, 16 SEPTEMBER. THEY FIRST CAME UNDER RADAR SURVEILLANCE AT \$\phi6\phi4\text{2}\$, 17 SEPTEMBER WHEN AN INDENTIFIED STATION PASSED A TRACKING ORIGINATED BY THE RADAR FACILITY AT WINH SON (17-57N 1\$\phi6-3\$\phie). NO FURTHER TRACKINGS WERE OBSERVED UNTIL \$\phi945Z\$, 17 SEPTEMBER WHEN HON MATT (18-48N 1\$\phi5-58E) BEGAN TO CONTINUOUSLY TRACK THE DESTROYERS THROUGH 1133Z; A SINGLE TRACKING WAS LATER OBSERVED AT 233\$\phiZ\$. VINH SON, WHICH ORIGINATED THE FIRST TRACKING AT \$\phi6\phi4Z\$, 17 SEPTEMBER DID NOT COMMENCE CONTINUOUS TRACKING UNTIL 2116Z\$, THAT DAY; ITS LAST TRACKING WAS NOTED AT 2227Z\$.

THE USS MORTON REPORTED THAT IT WAS FIRING ON A CLOSING TARGET AT 1233Z, 18 SEPTEMBER.

FOLLOWING ARE GISTS OF THE MORE SIGNIFICANT MESSAGES WHICH PRECEDED THE ATTACK ON THE U.S. DESTROYERS:

1702032: PORT WALLUT INFORMED ALL STATIONS AND SHIPS THAT THE SEVENTH FLEET WAS ACTIVE. ALL STATIONS AND SHIPS WERE FURTHER INFORMED THAT HEADQUARTERS REALIZED THAT THE ENEMY COULD ENTER THE GULF AND STEAM CLOSE TO THE SHORELINE THEREBY PROVOKING THE DRV. ALL SHIPS AND STATIONS WERE ORDERED TO GUARD AGAINST A POSSIBLE ENEMY ATTACK FROM THE AIR OR THE SEA AND OTHER

#### POSSIBLE PROVOCATIONS.

170418-

1710252: MESSAGE INTERCEPTED REPORTED TWO ENEMY DESTROYERS UNDER
OBSERVATION. DESTROYERS WERE THEN SHADOWED BY T-520
UNTIL 171550Z.

1704202: THE T-146 WAS INFORMED THAT THE "ENEMY HAS THE INTENTIONS
OF PROVOKING AND POSSIBLY ATTACKING BY MEANS OF THE
SEA AND AIR ROUTE." SHE WAS ORDERED TO CAMOUFLAGE,
PREPARE FOR A POSSIBLE ATTACK AND AWAIT FURTHER ORDERS.

170526Z: MESSAGE TO ALL STATIONS AND ALL VESSELS STATED THAT
RADAR CONTACT HAD BEEN MADE WITH THE TWO (DESTROYERS).

1707142: BEN THUY INFORMED THE T-259, T-253 AND SUB-UNIT 2 THAT,
AT 1000G ON 17 SEPTEMBER THERE WERE TWO DESTROYERS
BEARING 99 DEGREES, RANGE 28 NAUTICAL MILES, COURSE
390 DEGREES, SPEED 18 KNOTS. THE OBSERVING SITE WAS
POSSIBLY VINH SON. ALL SHIPS WERE ORDERED TO EFFECT
ALERT CONDITION 1 AND COMMENCE PATROLS, GUARDING
AGAINST A POSSIBLE ATTACK.

1707222: MESSAGE TO DET 2, 253 AND 259: "AT PRESENT HAVE TWO
DESTROYERS TO THE NORTHWEST 25 NAUTICAL MILES GOING
SLOWLY TO THE SOUTH. 90 MILES FROM DONG HOI ((THERE IS))
ONE AIRCRAFT CARRIER.

170830Z: AN UNIDENTIFIED FLEET ACTIVITY ASKED SUB-UNIT 6 IF IT
HAS RECEIVED ORDERS TO FIGHT. THE SIGNIFICANCE OF
THIS ORDER IS UNDETERMINED.

172115Z: TRACKING REPORTS FROM VINH SON PLACED TARGET(S) AT
APPROXIMATE POSITION OF 18-33N 106-46E, COURSE 299.

172338Z: MESSAGE STATED THAT "TWO ENEMY DESTROYERS OBSERVED AT

1118 AT 1725. LOST THE TARGET - TURNED OVER SHADOWING RESPONSIBILITY TO THE 520."

1802472: A MESSAGE PASSED FROM AN UNIDENTIFIED VESSEL TO AN UNIDENTIFIED SHORE BASED SHIPPING NET CONTROL STATION STATED: "CAN SEE CLEARLY NUMBER 946 AND 950. PREPARING FOR BATTLE." THE NUMBER OF THE USS EDWARDS DD IS 950 AND THE USS MORTON DD IS 948. AT THE TIME OF INTERCEPT THE TWO U.S. DESTROYERS PASSED TWO FISHING VESSELS AT A DISTANCE OF 2,000 YDS.

180255Z: MESSAGE STATED POSITION OF TWO DESTROYERS.

180418Z: THE CARGO VESSEL THONG-NNAT INFORMED HAIPHONG THAT THE ENEMY SHIP WAS HEADING FROM THE SOUTH ON A NORTHERLY COURSE.

1810382: MESSAGE TO ALL STATIONS WARNING THEM OF THE ENEMY
ADVANCING TO PROVOKE THEM. STATIONS ARE ORDERED TO
STRENGTHEN THEIR AREAS, DISTINGUISH BETWEEN U.S. AND
SOUTH VIETNAMESE SHIPS, AND AVOID PROVOKING THEM.
MESSAGE ALSO WARNED AGAINST SOUTH VIETNAMESE SHIPS
TAKING ADVANTAGE OF THE PRESENCE OF U.S. SHIPS TO
ATTACK THE SHORE.

	es N2288 REV JUN 61 1 until exhausted)	SECRE	T KIMBO	COPY NR.
	PRECEDENCE	INFO PRECEDENCE PRIORITY	SPECIAL H. NOLING NONE	
<u> </u>	RICRITY	raioaii.	NONE.	DISTRIBUTION
₩0M1	DIRNSA	DA	ATE: 18 SEP 64	A 2 2
O:	AFSSO SAC			A234 5 AFNICC(FM)
INFO	AFSSO AWS AFNICC (COURIED NSA REP SAC	R)		PØ4 PØ5 ADP DRF
S E U	HET KIMBO			B2 B23
2/328	7			
LFSSO	SAU PASS TO SIO	DET 1, 3WW		
LFSSO	AWS PASS TO SIO	AWS		
ran er er	eki: jiro ji girji kasi: gibiyoshoshoshoka e efte	n An Language a Antonomic	ባእየው ውስ <u>ው ለሚያቸው ለ</u> ው መሳ <u></u> እየወገድ	
.ಗಾಲಿಗಾರ್	I UELLI FUREGAS	I Or WEMITER CONDITIE	ONS FOR GULF OF TONKIN	
				1
	COLOR DE 1985 AND ALLY COLOR THE THE PART OF THE BETT SHEW HAS A SHEW COLOR	and the second s	and view view view (are not not not not not not not not not not	r MED BALL (UNID comp after comp
CONCUR	:			
, 01(11 01)	B23 ,			<u> </u>
	20.7			P.L. 86-36
	´ <u> </u>			P.L. 86-36
Dã ::	´ <u> </u>	 ffort during SIGINT A	Alert Readiness BRAVO Ou	
Qã :	´ <u> </u>		Alert Readiness BRAVO Ou	
Ä:	´ <u> </u>		Alert Readiness BRAVO Ou	
jā :	´ <u> </u>	ffort during SIGINT A	Alert Readiness BRAVO Ou	
Ä:	´ <u> </u>		Alert Readiness BRAVO Ou	
Â:	´ <u> </u>		Alert Readiness BRAVO Ou	
Ā:	´ <u> </u>		Alert Readiness BRAVO Ou	
Â:	´ <u> </u>		Alert Readiness BRAVO Ou	
<b>P</b> A:	´ <u> </u>		Alert Readiness BRAVO Ou	
Å:	´ <u> </u>		Alert Readiness BRAVO Ou	
A :	´ <u> </u>		Alert Readiness BRAVO Ou	
À:	´ <u> </u>		Alert Readiness BRAVO Ou	tboard.
	To support B2 e		Alert Readiness BRAVO Ou	RELEASED AT (2014)
·	To support B2 e	#234/4933s	NG OFFICER	RELEASED AT (20LU) 181955
·	To support B2 e			RELEASED AT (20LU) 181955
	To support B2 e	#234/4933s	NG OFFICER	RELEASED AT (2010) 181955 24707 PAGE PAGE
	To support B2 e	#234/4933s	NG OFFICER	RELEASED AT (20LU) 181955 2 4707 PAGE PAGE 1 OF 1 AGINR.
	To support B2 e	#234/4933s	NG OFFICER	RELEASED AT (ZULU) 181955 24707 PAGE PAGE 1 OF 1 AGINR.
DRAFTE!	To support B2 e	F, CH A234 4933s	NG OFFICER	RELEASED AT (20LU) 181955 24707 PAGE PAGE 1 OF 1 AGO NR. 49234/18
DRAFTE!	To support B2 e	F, CH A234 4933s	NG OFFICER CAPT, USN, CHA2,	RELEASED AT (20LU) 181955 24707 PAGE PAGE 1 OF 1 AGINR. 49234/18
ORA FTE	To support B2 e	F. CH A234 4933s	NG OFFICER CAPT, USN, CHA2,	RELEASED AT (20LU) 181955 24707 PAGE PAGE 1 OF 1 AGO NR. 49234/18

DTG SUSPENSE

NA FORM N2288 REV AUG 63 (Supersede's N2288 REV JUN 61 to be used until exhausted)	TOP SECRET DINAR	COPY NR.	
			maginamik Madin (n. 15.) pomodel a semina 18. 1 m
		PA	Z AGES
		AGO NR.	
REFERS TO MESSAGE	SECURITY CLASSIFICATION	Ø9238/18 BTS 182Ø38Z	
AGI		τοκήλου	

Supersedes N2288 REV JUN 61 o be used until exhausted)		RET DINA	TK	COPY NR.	
CTION PRECEDENCE	INFO PRECEDENCE	SPECIAL HANDLING			
			· · · · · · · · · · · · · · · · · · ·	DISTRIBUTION	
20H-		ATF.			
RAFTER	RELEA	ING OFFICER		RELEASED AT (	
RAFTER	RELEA	SING OFFICER			
	RELEA	IING OFFICER		PAGE	PAG
	RELEAS	IING OFFICER			
	RELEAS	SING OFFICER		PAGE 2 OF AGINR.	PAG
	RELEAS	SING OFFICER		PAGE  2 OF  AGI HR.	PAG 4
OCUMENT MARKING				PAGE 2 OF AGI NR. AGO NR. 238	PAG
OCUMENT MARKING		SING OFFICER		PAGE  2 OF  AGI HR.	PAG 4
OCUMENT MARKING REFERS TO MESSAGE				PAGE 2 OF AGI NR. AGO NR. 238	PAG 4
RAFTER DOCUMENT MARKING REFERS TO MESSAGE  J AGI	SECUR		AR	PAGE 2 OF AGI NR. AGO NR. 238	PAG 4

NSA FORM N2288 REV AUG 63
(Supersede s N2288 REV JUN 61
to be used until exhausted)

### TOP SECRET DINAR

COPY NR.

to be used until exhausted)	SECURITY CLASSIFICATION	
ACTION PRECEDENCE	INFO PRECEDENCE SPECIAL HANDLING	
		DISTRIBUTION
FROM:	DATE:	DISTRIBUTION
PROM	DATE	ł
		İ
		·
		ļ
		RELEASED AT (ZULU)
		7
		PAGE PAGES
DOCUMENT MARKING	<u> </u>	3 of 4
		AGI NR.
		AGO NR.
		238/18
REFERS TO MESSAGE	SECURITY CLASSIFICATION	DYG
၁		
AGI		
DTG	TOP SECRET DINAR	
SUSPENSE	1	I

NSA FORM N2288 REV AUG 63 (Supersede s N2288 REV JUN 61 to be used until exhausted) COPY NR. ACTION PRECEDENCE INFO PRECEDENCE SPECIAL HANDLING Non - Responsive DISTRIBUTION FROM: DATE: TO: DRAFTER RELEASING OFFICER RELEASED AT (ZULU) Z PAGE PAGES DOCUMENT MARKING 4 OF AGI NR. AGO NR. 238/18 REFERS TO MESSAGE SECURITY CLASSIFICATION 0 AGI TOP SECRET DINAR DTG SUSPENSE

COPY NR.

ACTION PRECEDENCE
IMMEDIATE

INFO PRECEDENCE NONE

DIA/ISIC (CIIC) ATTN COL GASPARD

JCS J3 (JRC CDE FITZWATER)

SPECIAL H. INDLING

NONE

ROM:

TO:

DIRNSA

DATE: 18 SEPTEMBER 1964

DRF ADP

DISTRIBUTION

В

B2 B26

B21

B22

B23

PØ5 NSACC

SECRET KIMBO

B2Ø5/323/64

SUBJECT: DESOTO SURVEILLANCE

- 1. PURSUANT TO TELEPHONIC REQUIREMENT THIS DATE FOLLOWING INFORMATION IS SUPPLIED. INFORMATION ALSO RELEASED AS 2/0/VHN/R13-64 18195ØZ.
- 2. THROUGHOUT THE DAY OF 17 SEPTEMBER 1964, DRV NAVY MESSAGES INDI-CATED THAT THEY WERE AWARE OF THE PRESENCE OF U.S. DESTROYERS IN THE GULF OF TONKIN. THOUGH ONE MESSAGE ON THAT DAY ASKED A NAVAL ELEMENT IF IT HAD RECEIVED ORDERS TO FIGHT, THERE WERE NO FIRM INDICATIONS OF HOSTILE INTENT. MOST MESSAGES ALERTED FLEET ELEMENTS TO THE PRESENCE

F HOSTILE SHIPS AND ADVISED THEM TO GUARD AGAINST POSSIBLE ATTACK.

THE U.S. DESTROYERS BEGAN THE PATROL AT 2336Z, 16 SEPTEMBER.

THEY FIRST CAME UNDER RADAR SURVEILLANCE AT \$\phi6\phi4\text{Z}\$, 17 SEPTEMBER WHEN

AN UNIDENTIFIED STATION PASSED A TRACKING ORIGINATED BY THE RADAR

FACILITY AT VINH SON (17-57N 1\$\phi6-3\$\phi\$E). NO FURTHER TRACKINGS WERE

OBSERVED UNTIL \$\phi945Z\$, 17 SEPTEMBER WHEN HON MATT (18-48N 1\$\phi5-58E)

BEGAN TO CONTINUOUSLY TRACK THE DESTROYERS THROUGH 1135Z;

DRAFTER	RELEASIN	G OFFICER	RELEASED AT (ZULU)
CH B2Ø51/5	18213Ø Z PAGE PAGES  1 of 5 AGINR.		
Ρ.	AGO NR. Ø9294/18		
REFERS TO MESSAGE	SECURIT	Y CLASSIFICATION	182133Z
DTG Suspense	SECRE	T KIMBO	

NSA FORM N2288 REV AUG 63 (Supersedes N2288 REV JUN 61 to be used until exhausted)

### SECRET KIMBO

COPY NR.

DISTRIBUTION

ACTION PRECEDENCE

INFO PRECEDENCE

SPECIAL H. INDLING

ROM

DATE:

TO

A SINGLE TRACKING WAS LATER OBSERVED AT 2330Z. VINH SON, WHICH ORIGINATED THE FIRST TRACKING AT 0604Z, 17 SEPTEMBER DID NOT COMMENCE CONTINUOUS TRACKING UNTIL 2116Z, THAT DAY; ITS LAST TRACKING WAS NOTED AT 2227Z.

THE USS MORTON REPORTED THAT IT WAS FIRING ON A CLOSING TARGET AT 1233Z, 18 SEPTEMBER.

FOLLOWING ARE GISTS OF THE MORE SIGNIFICANT MESSAGES WHICH PRECEDED THE ATTACK ON THE U.S. DESTROYERS:

170203Z: PORT WALLUT INFORMED ALL STATIONS AND SHIPS THAT THE
SEVENTH FLEET WAS ACTIVE. ALL STATIONS AND SHIPS WERE
FURTHER INFORMED THAT HEADQUARTERS REALIZED THAT THE
ENEMY COULD ENTER THE GULF AND STEAM CLOSE TO THE
SHORELINE THEREBY PROVOKING THE DRV. ALL SHIPS AND
STATIONS WERE ORDERED TO GUARD AGAINST A POSSIBLE
ENEMY ATTACK FROM THE AIR OR THE SEA AND OTHER POSSIBLE
PROVOCATIONS.

170418-

171Ø252: MESSAGE INTERCEPTED REPORTED TWO ENEMY DESTROYERS UNDER
OBSERVATION. DESTROYERS WERE THEN SHADOWED BY T-52Ø

DRAFTER	RELEASING OFFICER	RELEASED AT (ZULU)
DOCUMENT MARKING		PAGE PAGES
DOCUMEN! MARKING		2 OF 5
		AGI NR.
		AGO NR.
		294/18
REFERS TO MESSAGE	SECURITY CLASSIFICATION	DTG.
10		
AGI		
DTG	SECRET KIMBO	
SUSPENSE	SECKET KINDO	

NSA FORM N2288 REV AUG 63 (Supersedes N2288 REV JUN 61 to be used until exhausted)		SE	CRET	KIMBO		COPY NR.
ACTION PREC	EDENCE	INFO PRECEDENCE		SPECIAL HANDLING		
«OM:			DATE	1		DISTRIBUTION
TO:						
	UNTIL 171559	øz.				
1 <b>7</b> Ø42ØZ:	THE T-146 W	as informed th	IAT THE QTI	E ENEMY HAS THE	INTENTION	5
	OF PROVOKING	AND POSSIBLY	ATTACKING	BY MEANS OF T	HE SEA	
	AND AIR ROUT	re. unqte she	WAS ORDER	RED TO CAMOUFLA	GE, PREPAR	 
	FOR A POSSI	BLE ATTACK AND	AWAIT FUE	RTHER ORDERS.		
1 <b>7Ø</b> 526 <b>Z</b> :	MESSAGE TO	ALL STATIONS A	ND ALL VES	SSELS STATED TH	AT RADAR	
	CONTACT HAS	BEEN MADE WIT	THE TWO	(DESTROYERS).		
17 <b>Ø</b> 714Z:	BEN THUY IN	FORMED THE T-2	25 <b>9, T-</b> 253	AND SUB-UNIT 2	THAT,	
A	at 1000G on	17 SEPTEMBER	THERE WERE	two destroyer	S BEARING	
	99 DEGREES,	RANGE 28 NAUT	CICAL MILES	s, course 39ø d	ECREES,	
_	SPEED 18 KNO	ots. The obse	RVING SITE	WAS POSSIBLY	VINH SON.	
	ALL SHIPS WE	ERE ORDERED TO	EFFECT AI	LERT CONDITION	l AND	
	COMMENCE PAT	ROLS, GUARDIN	IG AGAINST	A POSSIBLE ATT	ACK.	
17Ø722Z:	MESSAGE TO I	DET 2, 253 AND	259: QTI	AT PRESENT HA	ve two	
	DESTROYERS 1	O THE NORTHWE	est 25 naut	rical miles goi	NG SLOWLY	
	TO THE SOUTH	. 90 MILES F	ROM DONG I	HOI (THERE IS)	ONE	
	AIRCRAFT CAF	RIER UNQUOTE.	,			
<b>17Ø83ØZ</b> :	AN UNIDENTIE	FIED FLEET ACT	CIVITY ASKI	CO SUB-UNIT 6 I	F IT HAD	
DRAFTER	·	·	RELEASING O	FFICER	•	RELEASED AT (BULU)
						Z PAGE PAGES
DOCUMENT MA	ARKING	· · · · · · · · · · · · · · · · · · ·	L	<del></del>	·	7.00

DRAFTER	RELEASING OFFICER	RELEASED AT (EULU)
		PAGE PAGES
DOCUMENT MARKING		3 0 5
		AGI NR.
		AGO NR.
		294/18
D D D D D D D D D D D D D D D D D D D	SECURITY CLASSIFICATION	DYG.
AGI DTG	SECRET KIMBO	
SUSPENSE	ODCICET KIMBO	İ

NSA FORM N2288 REV AUG 63 (Supersedes N2288 REV JUN 61 to be used until exhausted)

COPY NR.

INFO PRECEDENCE

SPECIAL HANDLING

ACTION PRECEDENCE DISTRIBUTION · .cOMe DATE TO: RECEIVED ORDERS TO FIGHT. THE SIGNIFICANCE OF THIS ORDER IS UNDETERMINED. 172115Z: TRACKING REPORTS FROM VINH SON PLACED TARGET(S) AT APPROXIMATE POSITION OF 18-33N 106-46E, COURSE 299. 172338Z: MESSAGE STATED THAT QTE TWO ENEMY DESTROYERS OBSERVED AT 1118 AT 1725. LOST THE TARGET-TURNED OVER SHADOWING RESPONSIBILITY TO THE 520 UNQUOTE. 1802472: A MESSAGE PASSED FROM AN UNIDENTIFIED VESSEL TO AN UNIDENTIFIED SHORE BASED SHIPPING NET CONTROL STATION STATED: QTE CAN SEE CLEARLY NUMBER 946 AND 950. PREPARING FOR BATTLE UNQTE. THE NUMBER OF THE USS EDWARDS DD IS 950 AND THE USS MORTON DD IS 948. AT THE TIME OF INTERCEPT THE TWO U.S. DESTROYERS PASSED TWO FISHING VESSELS AT A DISTANCE OF 2.000 YDS. 1802552: MESSAGE STATED POSITION OF TWO DESTROYERS. 18**0418**Z: THE CARGO VESSEL THONG-NHAT INFORMED HAIPHONG THAT THE ENEMY SHIP WAS HEADING FROM THE SOUTH ON A NORTHERLY COURSE.

DRAFTER	RELEASING OFFICER	RELEASED AT (ZULU)	
DOCUMENT MARKING		PAGE PAGES	
		AGI NR.	
		294/18	
REFERS TO MESSAGE	SECURITY CLASSIFICATION	Бте.	
AGI			
DTG	SECRET KIMBO	!	
SUSPENSE	SECRET KINIDO	1	

NSA FORM N2288 REV AUG 63 (Supersedes N2288 REV JUN 61 to be used until exhausted)

### SECRET KIMBO

COPY NR.

DISTRIBUTION

ACTION PRECEDENCE

INFO PRECEDENCE

SPECIAL HANDLING

. AOM

DATE:

TO:

181Ø38Z: MESSAGE TO ALL STATIONS WARNING THEM OF THE ENEMY
ADVANCING TO PROVOKE THEM. STATIONS ARE ORDERED TO
STRENGTHEN THEIR AREAS, DISTINGUISH BETWEEN U.S. AND
SOUTH VIETNAMESE SHIPS, AND AVOID PROVOKING THEM.
MESSAGE ALSO WARNED AGAINST SOUTH VIETNAMESE SHIPS
TAKING ADVANTAGE OF THE PRESENCE OF U.S. SHIPS TO ATTACK
THE SHORE.

M/R: Response to DIA request for SIGINT reflections of DRV surveillance of Desoto Patrol. This satisfied PROD Requirement 562-64.

DRAFTER	RELEASING OFFICER	RELEASED AT (ZULU)		
		2		
		PAGE PAGES		
DOCUMENT MARKING		ς ο# 5		
		AGI NR.		
		AGO NR.		
		294/18		
REFERS TO MESSAGE	SECURITY CLASSIFICATION	отс		
D				
AGI				
DTG	-SECRET KIMBO	ł		
SUSPENSE	ODCINET KINIDO	i		

## TOP SECRET

ZKZK MO ZSL ZLA AOH HII DE

SPS 497

OO RUEPCR

DE RUEFCR 8Ø 18/Ø31ØZ

0 1903092

FM JCS

RUEPCR/WHITE WHITE

RUEHCR/STATE DEPT

RUEPIA/CIA

RUEPCR/NSA

P 182343Z

FM CINCPAC

TO AIG 929

INFO RUHPHR/CINCUSARPAC

RUHPM/CINCPACFLT

RUHLKM/CINCPACAF

RUMSMA/COMUSMACV

RUAMC/COMUSKOREA

RUAGFL/COMUSTDC

RUAUAZ/COMUSJAPAN

RUMFS/CINCPACREP PHIL

RUKDAG/CINCAL

RUWGALB/CINCNORAD

RUFLC/USCINCEUR

RUAPAL/USCINCSO

RUCJHK/CINCSTRIKE

RUECBAC/CINCLANT

RUHPCR/CINCSAC

## TOP SECRET

54

## TOP SECRET

RUHPHK/CINCPAC ADV RUMGO/CINCPAC ACC

BT

#### TOPSECRET

TONKIN GULF (U)

SITREP 1 THROUGH 181200Z

1. AT 181143Z GULF OF TONKIN DESOTO PATROL CONSISTING OF DD'S MORTON AND EDWARDS MADE RADAR CONTACT WITH SURFACE TARGETS CLOSING AT SPEEDS FROOM 22-35 KNOTS. WARNING SHOTS FIRED, TARGETS CONTINUED CLOSING. TARGETS ENGAGED DURING PERIOD 18112ØZ TO 181337Z. ESTIMATED FOUR TO FIVE TARGETS TAKEN UNDER FIRE.

NO TARGETS VISUALLY SIGHTED. NO KNOWN ROUND OR

PAGE REPCR 80 TOPSECRET

TORPEDOES FIRED AT EITHER DD.

- 2. AREA TO BE SEARCHED AT DAYLIGHT FOR EVIDENCE. PREPARATIONS
  BEING MADE FOR POSSIBLE RETALIATORY ACTION BY PACFLT AND
  PACAF UNITS.
- 3. RESUMPTION OF DESOTO PATROL AWAITING JCS APPROVAL.
- 4. 20 F-100'S DIRECTED PROCEED CLARK AND DANANG.
- 5. NO OTHER ACTIONS ORDERED. GP 3

BT

### TOP SECRET

### (unclassified until filled)

NSA FORM N2288 REV AUG 63 (Supersedes N2288 REV JUN 61 to be used until exhausted)

### SECRET

COPY NR.

to be used until exhausted)  SECURITY CLASSIFICATION			
ACTION PRECEDENCE	INFO PRECEDENCE	SPECIAL HANDLING	
IMMEDIATE	IMMEDIATE	-COMENT CHAI	ANTELS :
		Y Y2464 Y Y114N	INCLS IDISTRIBUTION
			•
			7 <u>LU)</u>
			<u> </u>
			PAGES
			<u>1</u>
			AGI NR.
			AGO NR.
REFERS TO MESSAGE	6871161	TY CLASSIFICATION	Ø9ØØ2/19
	Jecon	Candor ton tron	1
<b>5</b> 0			19Ø134Z
AGI	FANDLE VIA CO	OMINT CHANNELS ONLY	
DTG	- <del>S</del>	ECRET	
SUSPENSE	1		

ZIZI PP ZLA HII AOH ZAD DE

PP RUEPCR

DE RUEPCR 95 19/0537Z

P 19Ø536Z

FM JCS

INFO RUEPWW/WHITE HOUSE

RUEHCR/STATE DEPT

RUEPIA/CIA

RUEPCR/NSA

1901522

FM CINCPAC

TO TUHLHL/CINCPACFLT

INFO RUMFCR/COMSEVENTHFLT

RUMFCR/CTF 77

RUMFCR/CTG 77.6

RUMFCR/CTG 77.6

RUMFCR/CTU 77.6.6

RUEKDA/JCS

BT

#### SECRET

DESOTO INCIDENT (U)

1. I APPRECIATE THE EFFORTS OF ALL COMMANDS CONCERNED IN THEIR EFFORTS TO KEEP ME AND HIGHER AUTHORITY INFORMED AS EVENTS UNFOLDED IN THE LATEST TONKIN GULF INCIDENT OF 18 SEP. NEVERTHELESS, THE INFORMATION RECEIVED WAS NEITHER SUFFICIENTLY COMPLETE NOR SUFFICIENTLY TIMELY TO MAKE A RAPID AND FACTUAL ANALYSIS OF THE OCCURRENCE IN ORDER TO DETERMINE THE PROPER COURSE OF ACTION. IN THIS INSTANT, THROUGH POSSIBLY NO FAULT OF YOUR OWN, THERE IS STILL NO CONCRETE EVIDENCE THAT

## **SECRET**

THE DESOTO PATROL DESTROYERS WERE ACTUALLY UNDER ATTACK. THIS IS

PAGE 2 RUHLHQ 3202 SECRET

A VITAL PIECE OF INFORMATION DIRECTLY BEARING ON FUTURE ACTIONS. THE POSITIVE TO NEGATIVE VERIFICATION OF THIS INFORMATION IS STILL LACKING SOME 13 HOURS AFTER THE INCIDENT.

2. I WANT TO FULLY IMPRESS UPON ALL CONCERNED THE VERY GREAT
NEED FOR MINUTELY DETAILED INFORMATION TO BE TRANSMITTED TO ME AND
HIGHER AUTHORITY BY THE FASTEST MEANS POSSIBLE. EACH AND EVERY
OFFICER IN COMMAND AUTHORITY IS RESPONSIBLE FOR ENSURING THAT
THE FLOW OF INFO FROM ON-THE-SCENE IS PROMPT, CONTINUOUS AND DETAILED.



ZKZK PP ZAD DEAN

ZKZK PP ZSL ZLA AOH HII DE

PP RUEPCR

DE RUEPCR 104 19/06412

P 19Ø64ØZ

FM JCS

INFO RUEPWW/WHITE HOUSE

RUEHCR/STATE

RUEPIA/CIA

RUEPCR/NSA

19Ø1542

FM CINCPAC

TO RUHLHL/CINCPACFLT

INFO RUMSMA/COMUSMACV

RUEKDA/JCS

RUMFSS/COMSEVENTHFLT

BT

SECRET

DESOSO (U)

- A. MY QOPPRUZ
- B. JCS 8838 DTG 182358Z
- 1. REF A DIRECTED COMPLIANCE REF B FOR COMPLETION THIRD DAY DESOTO PATROL 19 SEPT HOTEL.
- 2. BE PREPARED ON 20 SEPT HOTEL TIME TO INITIATE OR REPEAT PATROL IN ACCORDANCE WITH ORIGINAL THREE DAY ITINERARY.

  DO NOT INITIATE UNTIL DIRECTED BY GINCPAC.

### SECRET

3. OPLAN 34A MAROPS WILL NOT BE INITIATED UNTIL COMPLETION DESOTO PLUS 24 HOURS. GP

# **SECRET**

ZKZK OO NRL HOL HHA DE

DE YADNHV 1Ø 19/Ø23ØZ SEP
ZKZK OO RNI NRT NOL HHA DE
0 19Ø227Z ZYH
FM USN 27J
TO QUEBEC ONE ALFA
AFSSO CONAD
AFSSO SAC
AFSSO TAC
PLUS USN 467P
COMNAVPHIL
ALL CVA DETS WESTPAC

#### SECRET KIMBO

ZEM

2/Q1/VHN/R22-64 ST22Ø SIGINT READINESS BRAVO, OUTBOARD REPORT NUMBER 1

INITIAL REFLECTION THIS STA NAVAL ACTION/ENGAGEMENT NOTED DRV COMMS FROM SOUTHERN FLEET ACTY, POSS BEN THUY, INTCPTD  $19\phi\phi5\phi$ Z STATING QTE THE ENEMY FIRED AT THE SHIP AND ONLY THEN WAS ABLE TO FIRE AGAIN UNQTE.

COMMENT: THE STATEMENT PROBREFERS TO THE FIRING OF WARNING SHOTS
BY THE US SHIPS AND WHEN NO ATTEMPT TO ALTER COURSE TAKEN THEM
THE US SHIPS JUSTIFIED IN FIRING FOR EFFECT

### (uncrassified until filled)

NSA FORM N2288 REV AUG 63

DTG SUSPENSE

### CONFIDENTIAL

COPY NR.

to be used until exhau				ENTIAL		
ACTION PRECEDENCE	CE	INFO PRECEDENCE		SPECIAL HANDLING		<u> </u>
FLASH		IMMEDIATE		HANDLE VIA	COMINT CHA	UNTLS ONLY
Prom: DIRNSA To: NSAPAC	REP VIET	tnam (o)	DATE	: 19 SEPTEMBER	1964	DIR ADN ADP
INFO: HQ NSA		·				PØ5 PØ55 D31
CONFIDE	NTIA	L COMINT CHANNE	us.			D32 B
B2Ø5/324		537				B2 B26
		COMPLETE BREAKI				Tl
		DELSEWHERE IN Y			VIEW	
		ESS BRAVO OUTBOA		•		
		NECESSARY STEPS				
		COM OR WHATEVER				
		URGENCY OF THIS		.1.		
		COMMUNICATIONS F			21	
	FT. KESI	PONSE REQUESTED	BI THE	DIRECTUR		
CONCUR: GEN						
		steps being take message intende				
DRAFTER		R	ELEASING C	FFICER	<del></del>	190233
	WATCH	OFFICER B2		LTCOL USAF	, CHB2Ø5	PAGE PAGE
	***************************************	_				1 OF 1
		P.L. 86-36				AGO NR. Ø9ØØ6/19
REFERS TO MESSA	GΕ		SECURITY C	LASSIFICATION		19Ø238Z
AGI O		HANDLE VI	EA COMIN	T CHANNELS ONL	<u> </u>	1742,004

SPOT REPORT 19 SEPTEMBER 1964 DIST: O/VX PLUS NSA25X3 ALL CVA NSG DETS WESTPAC ST 16Ø 18 AND 19 SEPTEMBER

SECRET KIMBO

ලිට

## CONFIDENTIAL

DE

ZKZK ZZ RNI DE

P.L. 86-36

ZEL

EE 17 19/0411Z SEP

ZKZK ZZ RNI DE

Z 190410Z ZYH

FM NSAPAC REP VIETNAM (C)

TO DIRNSA (ATTN DIRECTOR AND T1)

INFO HQ NSAPAC

ZEM

#### CONFIDENTIAL COMINT CHANNELS

CITE: F46/2954 SW 6Ø3 SH 2Ø26

PRESENT STATUS OF COMMUNICATIONS CRS SAIGON

- 1. PRESENTLY ONE CIRCUIT IS OPERATIONAL FROM CRS SAIGON. ALFA
  CIRCUIT BECAME OPERATIONAL AT Ø8ØØ LOCAL. CIRCUIT WAS IN AND OUT

  BROM 133Ø LOCAL 18 SEP TO Ø8ØØ LOCAL 19 SEP. BRAVO CIRCUIT STILL OUT.
- A. BACKLOG AT PHU BAI FOR CRS SAIGON:

IMMEDIATE - NONE

PRIORITY - Ø FOR 626 AND 4Ø FOR USM-9

B. BACKLOG CRS SAIGON TO PHU BAI:

IMMEDIATE - 20

PRIORITY - 20

- C. ZVA BACKLOG IMMED 40 PRIORITY 20
- 2. CIRCUIT OUTAGE DDNC 1962 AND 1H16.

AT \$\phi 53 \phi Z\$ 18 SEPT 1964 CRITICOMM CIRCUITS DDNC 1962 AND 1H16 WERE LOGGED OUT THIS STATION BECAUSE OF EQUIPMENT TROUBLES BETWEEN HUE AND PHU BAI (BIRD DOG VHF) AT \$\phi 8 \phi \phi Z\$ 18 SEPT 1964 THIS STATION NOTIFIED HAT VOA WAS \$\phi VER RIDING THE FREQUENCY USED ON DDNC 1962 AND 1H16.

## CONFIDENTIAL

### **CONFIDENTIAL**

THIS PROBLEM WAS ELIMINATED AT 1215Z 18 SEPT 1964. AT THIS IMX FREQUENCIES WERE AVAILABLE BUT THE TCC~2Ø'S WERE STILL INOPERABLE. THE CONDITIONS EXISTING WERE PASSED ON TO ADVON OLL TEST FOR CORRECTION. 39TH SIGNAL BN. (ADVON TOL TEST) IS THE RESPONSIBLE AGENCY FOR THESE TWO UP COUNTRY CIRCUITS.

BY 2372Z 18 SEPT 1964, THE CONFIGURATION OF DDNC 1962 WAS CHANGED TO ONE USING TH-5'S AND THE AN/GRC-10.

2358Z 18 SEPTEMBER 1964. DDNC 1962 WAS FULLY OPERATIONAL AND AVAILABLE FOR TRAFFIC.

THIS STATION NOTIFIED THAT REPAIRS WERE ON THEIR WAY TO HUE TO

ATTEMPT REPAIRS ON TCCAWP'S. UNTIL SUCH REPAIRS ARE ACCOMPLISHED THIS

STATION HAS ONLY ONE (1) CIRCUIT AVAILABLE. AN RVN CIRCUIT HAS BEEN

PRE-EMPTED FOR DDN: 1962.

OUTAGES ON DDNC 1962 AND 1H16

180530 - 180800Z - TCC-20

180800 - 181215Z - TCC-20 AND VOA

18125 - 182312Z - CCAWP

182312 - 182358Z - RESTATED SSNCH CIRCUIT ALIGNMENT.

- 3. MACV STAFF, J6, 39TH SIGNAL, 3RD RRU PROVIDING EVERY EFFORT AVAILABLE TO RESTORE COMM.
- 4. STANDING BY FOR APPROVAL OF ALRERAGE PLAN CO. MOVE LEASTED

  AS SUGGESTED IF SITUATION DOES NOT IMPROVE.

### **CONFIDENTIAL**

## TOP SECRET

ZKZK OO ZAD DE

ZKZK OO ZSL ZLA AOH HII DE

OO RUEPCR

TO NSA

RUMGUN 116 19/0438Z

Z 19Ø438Z

FM CTG SEVEN SEVEN PT SIX

TO RUATUD/BVKG/COMSEVENTHFLT

-RUHLHL/CINCPACFLT

INFO RUEKDA/JCS

RUECW/CNO

RUHLHQ/CINCPAC

RUMFUI/74KT/CTF SEVEN SEVEN

RUEPCR/WHITE HOUSE

RUEPCR/STATE DEPT

RUEKDA/SEC DEF

RUEPIA/CIA

RUEPCR/DIRNSA

RUMJIR/AMEMB SAIGON

RUMSMA/COMUSMACV

RUMFS/COMNAVPHIL

RUMFCR/CTU SEVEN SEVEN PT SIX PT SIX

RUMSJB/M3TC/CTU SEVEN ZERO PT TWO PT ONE

RUEAHQ/DIA

BT

TOPSECRET \_\_

TONKIN GULF DESOTO PATROL (S)

SITREP EIGHT

### TOP SECRET

## TOP SECRET

- A. COMSEVENTHFLT 120633Z
- B. MY 18211ØZ

QMV AIR SEARCH IN PROGRESS CONTINUOUSLY FOR ATTACK

EVIDENCE SINCE LAST REPORT. ALH AND ELB SEARCH ACFT

AUGMENTED BY A3B ACFT FIRST LIGHT SEARCH CONCENTRATED AREA BOUNDED

BY FOL COORDINATES:

PAGE TWO RGUN 116 T O P S E C R E T

19-ØØN, 1Ø6-ØØE/19-ØØN, 1Ø6-15E

19-Ø5N, 1Ø6-53E/18-35N, 1Ø7-2ØE

- 2. VISUAL SEARCH SOMEWHAT HAMPERED BY 5-600 FT CEILINGS
  3NM (EST) VISIBILITY: HOWEVEROTS EST COMPLETE
  VISUAL AND RADAR COVERAGE, NO, RPT NO SURE CONTACTS AND NO
  DEBRIS OR OTHER ATTACK EVIDENCE LOCATED OR DETECTED.
- 3. GAST TWO SEARCH AlH DUE LAND CONSTEL 190630Z.

  NEGATIVE SEARCH RESULTS REPORTED WHILE AIRBORNE.
- 4. USS COLUMBUS PROCEEDING RDVU WITH AND REFUEL USS MORTON/EDWARDS POSIT 17N, 108E ABT 191100Z.
- 5, STRIKE PREPARATIONS IN PROGRESS.

GF-1

### 63

### SECRET KIMBO

DE22_19/Ø53ØZ	
ZKZK OO RNI NRL NOL HHA DE	
0 <b>19Ø</b> 525 <b>Z ZY</b> H	
FM USN 27J	
TO QUEBEC ONE/ALFA	P.L. 86-36
ZMDOZKC/AFSSO CONAD	1.1. 00 00
AFSSO SAC	
/AFSSO TAC	
USN 467P	
COMNAVPHIL	
ALL CVA DETS WESTPAC	
ZEM	

#### SECRETKIMBO

2/Q1/VHN/R3-64 ST22Ø SIGINT READINESS BRAVO, OUTBOARD, REPORT NUMBER 2

- 1. HEADQUARTERS ((ADVISORY)) FROM PORT GIANH TO DETACHMENT 2
  AND TWO U/I VESSELS T-253 AND T-259 RELATED THAT AT \$\phi\phi\_52G\$ THE
  AMERICAN DEPARTMENT OF STATE MET AND MADE PUBLIC THAT AMERICAN
  SHIPS WERE ATTACKED ON NIGHT OF 18 SEPT. ALL STATIONS ARE TO
  QUOTE EXECUTE CORRECTLY ALERS GRADE ONE UNQUOTE. GARBLED
  PORTION OF TEXT STATED QUOTE ((2GR U)) HAVE ORDERED AN ALERS
  OF ((2 GR U)) IN THE PHILIPPINES. HONOLULU IYWF PREPARING.
  UNQUOTE.
- 2. COMMENT: FROM APPEARANCE THEN THE STATEMENT OF ALERT IN THE PHILIPPINES POSSIBLY WAS USED TO REFER TO THE STATUS OF UCVS. MILITARY PERSONNEL STATIONED THERE.

P.L. 86-36

### SECRET KIMBO

ZKZK ZZ RNI DE

Z 19Ø542Z ZYH

FM DIRNSA

TO OSCAR/VICTOR XRAY

ALL CVA NSG DETS WESTPAC

USN-467P

ZEM

S E C R E T KIMBO 2/0/VHN/R15-64

DRV NAVY APPEARS TO BE TAKING DEFENSIVE ACTIONS.

A PRELIMINTARY FIELD STATION REPORT INDICATES THAT THE COMMUNICATIONS OF THE NORTH VIETNAMESE NAVAL FORCES PASSED SUBSEQUENT TO THE 18 SEPTEMBER ENGAGEMENT IN THE GULF OF TONKIN REVEALS NO PREPARATIONS FOR INITIATION OF AN ATTACK ON THE U.S. DESTROYERS MORTON AND EDWARDS.

AS OF 19 $\phi$ 145Z SIGINT GLEANED FROM A SPARSE AMOUNT OF INTERCEPT SUGGESTS THAT DEFENSIVE PREPARATIONS ONLY ARE BEING MADE.

### රීව්

NSA25X3 P.L. 86-36

## SECRET KIMBO

(B VAL)

MS 27,

19 SEP 1964 ØØ5ØZ

ZKZK OO RNI DE	
0 <b>19100</b> 52 <b>ZY</b> H	
FM DIRNSA	
TO USM-626	
-	NSA25X3 P.L. 86-36
HQ NSAPAC	. //
NSAPAC REP VIETNAM	(C)
NSAPAC REP JAPAN	<del></del>
NSAPAC REP PHIL	
USN-27	
USN-27J	

USAFSS	
CGUSASA	
SUSLO (M)	
USA-32	
USM-626J	
USM-9	
ASSTDIRNAVSECGRU	
CUSASAPAC	
PACSECRGN	
DIRNAVSECCRU NSA25X3 NSA25X6	
DIRNAVSECGRUPAC	36
ZEM	
TOPSECRET DINAR B2Ø5/326-64	
SUBJECT: READINESS OUTBOARD EXTENDED	
A. IN VIEW OF REACTIONS/REFLECTIONS TO RECENT DESOTO INCI-	
DENT IN GULF OF TONKIN ACTION (BRAVO) READINESS OUTBOARD IS EXTEND-	
ED TO INCLUDE ACTION ADDEES THIS MESSAGE. ALL FIELD STATIONS REPORT	ŀ
DRV REFLECTIONS/REACTIONS TO DESOTO PATROL AS OBSERVED IAW	
TECHINS 4014 AND 4019 AT PRECEDENCE APPROPRIATE TO SIGNIFICANCE.	
USN-467P (ROUTINE DESIGNATOR , CINCPAC, CINCPACFLT,	
COMSEVENTHELT, COMNAVPHIL, COMNAVFORJAPAN, NSAPAC REP VIETNAM (C),	
USN-27, AND ALL CVA DETS WESTPAC TO BE INCLUDED AS	
RECIPIENTS OF ALL REPORTS. WRITE IN TO ESTABLISHED DISTRIBUTION	
AS REQUIRED. SIX HOUR REPORTING NOT RPT NOT REQUIRED. URGENT NEED	

FOR	ALL	TECH	DATA	ON	WHICH	REPORT	IS	BASED	ASAP	TO	DIRNSA,	 NSA25X3
AND		] FL	AG ALI	_ R1	EPORTS	SIGINT	RE	ADINES:	S BRA	VO (	OUTBOARD.	NSA25X6

	1
ZKZK OO RNI DE	
0 191121Z ZYH	
FM DIRNSA	
TO OSCAR/VICTOR XRAY	
ALL CVA NSG DETS WESTPAC	
USN-467P	
SSO FT RICHIE	NSA25X3 P.L. 86-36
ADDEUR	
ZEM	
SECRET KIMBO	ST 175, 225
EXTENSION OF SIGINT READINESS BRA	AVO "OUTBOARD":
IN VIEW OF	ACTIVITIES BEING REFLECTED
IN SIGINT, THE SIGINT READINESS I	BRAVO "OUTBOARD" DECLARED BY
DIRNSA AT 181348Z SEPT IS EXTENDE	ED TO INCLUDE THE FOLLOWING
STATIONS:	
THE CURRENT MOVEMENT OF FIGHT	ER AIRCRAFT FROM
/	DUPLED WITH FIFTEEN MINUTE
WEATHER REPORTING BEING OBSERVED	ON FIGHTER
OPERATIONS COMMUNICATIONS, SUGGES	STS THE POSSIBILITY THAT THESE
PICUMEDS ARE RETING TO AN SEPTEMBER	AT TUOTICU

# **SECRET KIMBO**

ا ق

NSA25X3

A RELATIONSHIP BETWEEN THIS ACTIVITY, AS WITH

ACTIVITY PREVIOUSLY REPORTED, AND THE EVENTS IN

THE GULF OF TONKIN IS NOT YET EVIDENT IN SIGINT THE COINCIDENCE
IN TIMING DOES NOT ALLOW THIS POSSIBILITY TO BE OVERLOOKED.

ADDITIONAL REPORTING ON THESE, AND ALL OTHER DEVELOPMENTS,

WILL BE ACCOMPLISHED AS THE EVENTS ARE OBSERVED.

86-36

ZKZK OO RNI DE

0 191131Z ZYH

FM DIRNSA

TO OSCAR/VICTOR XRAY

ALL NSG DETS WESTPAC

USN-467P

ZEM

S E C R E T KIMBO SECTION ONE OF THREE 2/0/VHN/R16-64 ST 22Ø

RECAP OF SIGINT OBSERVATIONS RELATING TO 2/4 AUGUST AND 18

SEPTEMBER GULF OF TONKIN NAVAL ENGAGEMENTS

THIS REPORT REVIEWS DRV NAVAL CORRESPONDENCE SINCE SHORTLY
BEFORE THE USS MORTON AND USS EDWARDS COMMENCED THEIR DESOTO
PATROL AND THROUGH 18113ØEDT. FOR PURPOSES OF COMPARISON AND/

# SECRET KIMBO

ලිදි

OR CONTRAST, A BRIEF RESUME OF DRV NAVAL COMMUNICATIONS WHICH PRECEDED THE 2 AND 4 AUGUST ATTACK ON THE USS MADDOX IS INCLUDED (SEE PART II). ADDITIONALLY, THE DISPOSITION OF DRV NAVAL VESSELS ON 17 SEP, AS CAN BE DETERMINED IN SIGINT, IS COVERED (SEE PART III).

PART ONE: DRV NAVAL COMMUNICATIONS, 16-18 SEP

DRV NAVAL COMMUNICATIONS FROM 161244Z THROUGH 181844Z
INDICATED NO EVIDENCE OF DRV PREPARATIONS TO LAUNCH AN ATTACK
AGAINST THE TWO U.S. DESTROYERS ON PATROL IN THE GULF OF TONKIN.

THE PATROL BY MORTON AND EDWARDS COMMENCED AT 162336Z. AT 170054Z VAN HOA (PORT WALLUT) ALERTED ALL STATIONS TO "SEVENTH FLEET" ACTIVITY AND INSTRUCTED THEM TO TAKE PRECAUTIONS AGAINST ENEMY ATTACKS. AT 170418Z TWO ENEMY DESTROYERS WERE REPORTED UNDER SURVEILLANCE AND FROM AT LEAST THIS TIME ONWARD DRV AUTHORITIES APPARENTLY KEPT CLOSE TRACK OF THE PATROL. OVER THE NEXT FEW HOURS NAVAL ELEMENTS AND PATROL BOATS WERE ALERTED TO THE PRESENCE AND MOVEMENTS OF THE PATROL AND TOLD TO TAKE PRECAUTIONARY MEASURES. REFERENCES TO "BATTLE PREPARATION" OR "BATTLE ORDERS" AND "CLASS ONE ((ALERT))" WERE NOTED, BUT IT IS PROBABLE THAT THESE REFERENCES REFLECT SIMPLY "BATTLE STATION" PROCEDURES.

TRACKING CONTINUED THROUGH THE NIGHT AND ON THE MORNING OF

18 SEPTEMBER AN UNIDENTIFIED VESSEL REPORTED VISUAL SIGHTING OF

DD 946 ((SIC: USS MORTON IS DD 948 AND DD 95Ø USS EDWARDS)).

AT 181Ø38Z "ALL STATIONS" WERE TOLD THAT THE ENEMY WAS "ADVANCING

TO PROVOKE" THE DRV AND ORDERED ACTIONS TO STRENGTHEN ALL AREAS AND

"AVOID AGAINST PROVOKING THEM." THE STATIONS WERE ALSO WARNED

AGAINST "RAIDER" ATTACKS AGAINST THE DRV COASTLINE TAKING AD-VANTAGE OF THE PRESENCE OF THE US SHIPS.

AT 181233Z THE US SHIPS REPORTED OPENING FIRE ON THREE ENEMY TARGETS WHICH HAD BEEN CLOSING IN ON THEM. (WHILE NO COMINT EVIDENCE OF THE PRESENCE OF THESE THREE BOATS IS AS YET AVAILABLE, IT IS PROBABLE THAT COMMUNICATION AMONG THESE BOATS WOULD HAVE BEEN CONDUCTED BY RADIO-TELEPHONE.

THE FIRST DRV REACTION TO THIS INCIDENT AVAILABLE AT THIS WRITING WAS TRANSMITTED "TO ALL STATIONS" AT 181719Z. IT STATES THAT "AT 193ØG (123ØZ) 2 US DESTROYERS ((WERE LOCATED)) 4Ø NM EAST OF HON MATT. IN THE GIANH RIVER WE HEARD GUN FIRE." THIS MESSAGE SPECULATES POSSIBLE ENEMY ACTIONS, SUCH AS ATTACKS ON "OUR MILITARY, POLITICAL AND ECONOMIC TARGETS, MAINLY NAVAL AND AIR DEFENSE," AND ORDERS PREPAREDNESS, ALERTNESS AND MAINTENANCE OF CLOSE COMMUNICATIONS AND REPORTING.

THE FOLLOWING IS A SELECTED CHRONOLOGY OF EVENTS AS

REFLECTED IN DRV NAVAL CORRESPONDENCE AVAILABLE THROUGH 181844Z.

161244Z VAN HOA (FORT WALLUT) TO SUB-UNITS 1, 2, 3 AND BOATS

122, 124, 13Ø, 132, 134, 144 AND 146 ORDERING EACH

TO SEND ONE MANY WHO HAD PERFORMED OUTSTANDINGLY IN

COMBAT TO RECEIVE "A FLAG" ON 18 SEP.

162236Z DESOTO COMMENCES PATROL

170054Z VAN HOA (PORT WALLUT), DRV NAVY BASE, ALLERTS ALL
STATIONS AND SHIPS TO FACE "SEVENTH FLEET IS ACTIVE"
AND COULD ENTER GULF AND PROVOKE THE DRV. ALL ELEMENTS
TO GUARD AGAINST POSSIBLE ENEMY ATTACK FROM AIR OR SEA
AND OTHER POSSIBLE PROVOCATIONS.

- 170204Z MESSAGE FROM BOAT TO GIANH RIVER REGION. ROUTINE
  "TODAY WE'RE TO STUDY ON BOARD SHIP."
- 170231Z T120 ORDERED TO RETURN TO PORT AT 181800G TO TAKE ON WATER.
- 170418Z MESSAGE REPORTED TWO ENEMY DESTROYERS UNDER
  OBSERVATION. SHADOWED ((TRACKED)) BY 520 UNTIL
  171550Z.
- 170420Z T146 ALERTED, TOLD TO CAMOUFLAGE, PREPARE FOR
- SECTION TWO OF THREE 2/0/VHN/T16-64

  POSSIBLE ATTACK, AWAIT FURTHER ORDERS.
- 170430Z TO SUB-UNIT 7. ROUTINE MESSAGE. HAVE THREE

  NAMED INDIVIDUALS PRESENT ON NIGHT OF 18 SEP.

  ARE TO REPORT ON 19 SEP FOR A "RECAPITULATION."
- 170526Z MESSAGES TO ALL STATIONS AND BOATS STATED THAT

  VINH SON RADAR CONTACT HAD BEEN MADE WITH THE

  TWO ((DESTROYERS)).
- 170604Z COMINT REFLECTS RADAR SURVEILLANCE OF DESOTO

  BY VINH SON (17-57 106-30E) RADAR STATION.
- 170640Z SUB-UNITS 6 AND 7 ALERTED. INFORMED OF THE TWO
  ENEMY DESTROYERS AND GIVEN LOCATION AS OR 1152G

  ((0452Z)). TOLD THAT "((1U)) NORTH HAS MANY SUPPORTING AIRCRAFT" SPECULATES THAT ENEMY MAY COORDINATE THIS OPERATION WITH ACTIVITIES IN LAOS,
  SHELLING OF THE COAST, OR SUPPORT OF ((SOUTH
  VIETNAMESE)) RAIDERS/BOATS TOLD TO BE ALERT,
  MAINTAIN COMMUNICATIONS.

170714Z BEN THUY NOTIFIED T259, T253 AND SUB-UNIT 2 THAT AT 171000G (170300Z) THERE WERE TWO DESTROYERS AT BEAR-ING OF 99 DEGREES, RANGE 28 NM, COURSE 390 DEGREES, SPEED 18 KNOTS. ALL SHIPS PLACED ON A CLASS ONE ALERT, TOLD TO COMMENCE PATROLS, GUARD AGAINST POSSIBLE ATTACK.

170722Z MESSAGE TO T259, T253 AND SUB-UNIT 2 GIVING LOCATION

DATA ON TWO DESTROYERS. ADDS THAT THERE IS ONE AIR
CRAFT CARRIER 90 MILES OFF DONG HOI.

170830Z SUB-UNIT SIX RECEIVED MESSAGE ASKING IF IT HAB

RECEIVED COMBAT ORDERS ((OR "ORDERS TO FIGHT")).

170920Z "TO ALL STATIONS," ADDRESSED TO T120, 134, 142,

170940

171004 227 GIVING LOCATIONS, ETC. ON THE TARGETS

171029

171038 ACCORDING TO VINH SON RADAR.

171126

170939 SIGNAL INSTRUCTIONS TO T134, 120, 142 CONCERNING

171039

171044 SUB-UNITS 1. 2 AND 3.

170945Z HON MATT (18-48 105-58) TRACKED DESOTO CONTINUOUSLY UNTIL 1135Z.

170955Z SUB-UNIT 7 ORDERED TO STOP AT XUAN ZUONG (18-44-105-44) FOR THE NIGHT

171046Z T227 INFORMED THAT CARGO SHIP DOAN KET WOULD TEST HER 20MM GUN(S) "THIS MORNING".

171213Z SUB-ELEMENT 2 RECEIVED QUERY: WHICH ENGINE ON T326 BROKE DOWN?

172115Z VINH SON TRACKING LOCATED TARGET(S) AT 18 DEGREES 33' 106 DEGREES 46'. COURSE 249.

172116Z- VINH SON CONTINUES TRACKING

172227Z

17233ØZ SINGLE TRACK OBSERVED (HON MATT?)

172338Z LOCATION REPORT ON TWO ENEMY DESTROYERS. TARGET LOST; SHADOWING (TRACKING) RESPONSIBILITY TURNED OVER TO 520.

18\$\psi\_247Z UNIDENTIFIED VESSEL REPORTS TO UNIDENTIFIED SHORE-BASED SHIPPING NET CONTROL THAT "CAN CLEARLY SEE NUMBER 946 AND 95\$\phi\$. PREPARING FOR BATTLE."

((USS EDWARDS IS DD 95\$\phi\$; MORTON IS DD 948. AT TIME OF INTERCEPT OF THIS MESSAGE DESOTO PASSED TWO FISHING VESSELS AT 2\$\phi\$\phi\$\phi\$ YARDS DISTANCE.

180255Z LOCATION OF THE TWO DESTROYERS REPORTED.

180418Z DRV CARGO SHIP "THONG NHAT" INFORMED HAIPHONG OF HEADING
OF ENEMY SHIP STATED UNITS PREPARED FOR COMBAT. (CONTAINED
IN MESSAGE OF ROUTINE REPORTING

NSA25X3

FORMAT CONCERNING CARGO OF THONG NHAT)

181Ø38Z ALERT TO ALL STATIONS WARNING THEM OF ENEMY ADVANCING TO PROVOKE THEM. STATIONS ORDERED TO STRENGTHEN THEIR AREAS, DISTINGUISH BETWEEN US AND SOUTH VIETNAMESE SHIPS AND AVOID PROVOKING THEM. ALSO WARNED AGAINST SOUTH VIETNAMESE SHIPS TAKING ADVANTAGE OF THE PRESENCE OF US SHIPS TO ATTACK THE ((DRV)) SHORE.

181233Z MORTON OPENS FIRE

181402Z TO SUB-UNIT 7 AND ALL STATIONS. ROUTINE PRE-FLIGHT MERCHANT SHIPPING MOVEMENTS INFORMATION.

181719Z 4-PART MESSAGE TO ALL STATIONS ADDRESSED TO 120,

181844Z (1U) 134,227. "AT 193ØG (123ØZ) 2 USS DESTROYERS 4Ø

NM EAST OF HON MATT. IN THE GIANH RIVER WE HEARD

GUNFIRE. SPECULATES AT POSSIBLE ENEMY ACTIONS SUCH AS

ATTACKS ON "OUR MILITARY, POLITICAL AND ECONOMIC TARGETS,

MAINLY NAVAL AND AIR DEFENSE." ORDERS PREPAREDNESS,

STRESSES NEED TO MAINTAIN COMMUNICATIONS, KEEP UP WITH

EVENTS AND REPORT THEM.

FINAL SECTION OF THREE 2/0/VHN/T16-64 ST 22Ø

PART TWO: DRV NAVAL COMMUNICATIONS PRECEDING DRV ATTACKS OF 2 AND 4 AUGUST ON THE USS MADDOX

THE FOLLOWING IS A RESUME OF DRV NAVAL ACTIVITIES OBSERVED IN SIGINT WHICH PRECEDED THE ATTACKS ON THE USS MADDOX ON Ø2 AND Ø4 AUGUST. THIS REPORT IS DIVIDED INTO TWO PARTS, Å AND B, TO COVER THE FIRST AND SECOND ATTACKS RESPECTIVELY.

- A. THE FIRST ATTACK, Ø2 AUGUST
- 1. BEGINNING AT Ø11Ø18Z AUG, DRV NAVAL AND RADAR FACILITIES BEGAN REPORTING ON POSITION OF WHAT APPEARED TO BE THE DESOTO PATROL. (2/G11/VHN/RØ1-64, Ø11635Z; AND 2/Q/VHN/R27-64, Ø12152Z).
- 2. AT Ø11627Z, A MESSAGE WAS SENT FROM BEN THUY NOTING THAT IT HAD BEEN "DECIDED" TO FIGHT THE ENEMY TONIGHT-WHEN YOU RECEIVE DIRECTING ORDER. "2/Q/VHF/R26-64, Ø11924Z)"

- 3. AT Ø11652Z, THE OBSERVATION POST AT HON ME ISLAND AND A PCM BOAT WERE INFORMED OF THE DESOTO PATROL'S POSITION. (2/Q/VHN/T27-64 Ø12152Z)
- 4. BETWEEN Ø12213Z AND Ø2ØØØ7Z, INTERCEPTED TRAFFIC INDICATING CONTINUING DRV REPORTING ON THE POSITION OF THE DESOTO PATROL. (2/Q/VHN/R28-64, Ø2Ø414Z).
- 5. AT \$2\$612Z, AN UNIDENTIFIED SHORE STATION ORDERED THE T-146 TO "TURN BACK TO THE PATH OF THE ENEMY TO ATTACK."

  (2/Q/VHN/R29-64, \$21232Z).
- 6. AT APPROXIMATELY \$2\$716Z, USN-27 ISSUED A CRITIC

  MESSAGE, BASED ON A DRV WHICH INDICATED THAT DRV

  CRAFT WERE ON CLOSE WITH THE "ENEMY" AND TO USE TORPEDOES.

NSA25X3

- 7. BETWEEN \$2\$3\$9\$Z AND \$2\$732Z, DRV NAVAL COMMUNICATIONS CONTINUED TO KEEP THE DESOTO UNDER CLOSE SURVEILLANCE.

  DURING THIS PERIOD, DRV NAVAL VESSELS WERE APPARENTLY

  GROUPING TO ATTACK. (2/Q/VHN/R29-64, \$21232Z).
- 8. AT \$2\$8\$7Z, THE MADDOX REPORTED SHE WAS UNDER ATTACK BY THREE DRV PT BOATS.

FOLLOWING THE ACTION ON Ø2 AUGUST, COMINT REFLECTED

THE NORTH VIETNAMESE ENGAGING PRIMARILY IN "MOP-UP" ACTIONS, PRINCIPALLY CONCERNED WITH LOCATING THEIR DAMAGED PT BOATS AND
TOWING THEM BACK TO PORTS. MEANWHILE, THEY CONTINUED TO
TRACK AND REPORT ON THE U.S. VESSELS IN THE GULF OF TONKIN.

- B. THE SECOND ATTACK, Ø4 AUGUST
- 1. Ø4Ø927Z: INTERCEPTED DRV NAVAL MESSAGES INDICATED
  FURTHER MILITARY ACTIONS AGAINST THE U.S. MIGHT BE CARRIED
  OUT. (USN-414T DTG Ø4114ØZ AUG).

- 2. AT Ø4114ØZ USM-626J REPORTED EVIDENCE OF "IMMINENT PLANS OF DRV NAVAL ACTION POSSIBLY AGAINST DESOTO MISSION."

  (2/G11/VHN/R11-64, Ø4114ØZ AUG).
- 3. AT Ø414ØØZ, THE TICONDEROGA REPORTED THAT THE MADDOX OPENED FIRE AGAINST A PT BOAT.

PART THREE: DISPOSITION OF DRV NAVAL FORCES AS EVIDENCED IN SIGINT ON 17 SPETEMBER

A STUDY OF ALL AVAILABLE MESSAGES INDICATES THE FOLLOWING DISPOSITION OF DRV NAVAL FORCES ON THE DAY (17 SEPTEMBER 1964) PRECEDING THE 18 SEPTEMBER ENGAGEMENT IN THE GULF OF TONKIN.

#### SOUTHERN FLEET:

AT 170955Z SUB-UNIT 7 WAS TO ANCHOR AT XUYAN DUONG (18-44/105-44). SUB-UNIT 7 IS TENTATIVELY HELD BY NSA AS CONSISTING OF UNIDENTIFIED TYPE VESSELS T253, T255, T257.

DURING 17 SEPTEMBER SUB-UNIT 6 WAS NOTED ON SOUTHERN FLEET COMMUNICATIONS AND HENCE PRESUMED TO BE IN SOUTHERN FLEET WATERS. SUB-UNIT 6 IS TENTATIVELY HELD TO CONSIST OF UNIDENTIFIED TYPE VESSELS T377 AND PROBABLY TWO OTHERS WHOSE VESSEL NUMBERS ARE UNKNOWN.

ALTHOUGH THE VESSELS COMPRISING SUB-UNITS 6 AND 7 ARE UNIDENTIFIED AS TO TYPE IT IS THOUGHT THAT THEY ARE PROBABLY SWATOWS.

#### NORTHERN FLEET:

THE FOLLOWING UNITS/VESSELS WERE OBSERVED ACTIVE ON DRV NORTHERN FLEET COMMUNICATIONS ON 17 SEPTEMBER AND HENCE THROUGHT TO BE IN NORTHERN FLEET WATERS:

SUB-UNIT 1, SUB-UNIT 2 AND SUB-UNIT 3, ALL OF WHICH ARE UNIDENTIFIED AS TO NUMBER OR TYPE OF VESSEL.

VESSEL T120 - UNIDENTIFIED AS TO TYPE

VESSEL T134 - PROBABLE SWATOW

VESSEL T142 - PROBABLE SWATOW

T227 - UNIDENTIFIED AS TO TYPE

# **SECRET**

ZKZK ZZ ZAD DE

ZKZK ZZ ZSL ZLA AOH HII DE

RUEPCR

DE RUEPCR 223 19/1917Z

Z 191916Z

FM JCS

INFO RUEPWW/WHITE HOUSE

RUEHCR/STATE DEPT

RUEPIA/CIA

RUEPCR/NSA

191412Z

FM CTU 77.6.6

TO RUHLHL/CINCPACFLT

RUECW/CNO

INFO RUATUL/BBKG/COMSEVENTHFLT

RUMFUI/U4KT/CTF 77

RUMFUN/H3WX/CTU 77.6

BT

#### SECRET

DESOTO (U)

- (A) CINCPACELT 19Ø234Z
- 1. THIS IS SECTION ONE THREE , A STATEMENT MAIN BATTERY OFFICER, USS MORTON (DD 948) SUBJ: SURFACE ENGAGEMENT, NIGHT OF 18 SEPTEMBER

AT CONDITION 3 WATCH. FIRST TARGET PICKED UP APPROXIMATELY 1940.

LOCKED ON AND TRACKING 1945. RANGE 7,000 YARDS. TARGET CLOSING

AT HIGH SPEEDS 1150000) DEES AT 20 KNOTS. 1950 GENERAL QUARTERS SET.

ONE ROUND FIRED ACROSS TARGET'S BOW. TARGET CONTINUED TO CLOSE

# **SECRET**

# SECRET

PAGE TWO RUMFUAO 701 SECRET

AT HIGH SPEED. 1921 COMMENCED RAPID CONTINUOUS FIRE. FIRST FEW ROUNDS NOTED TO BE SHORT OF TARGET. RECEIVED PLUS 500 YARDS SPOT FROM GUN CONTROL. SHOT THEN APPEARED TO BE DIRECTLY ON TARGET. AFTER SEVERAL ROUNDS APPEARED DIRECTLY ON TARGET, RANGED CEASED CLOSING AND TARGET DISAPPEARED FROM SCOPE. CEASED FIRING 2023. 2. TRACK SEVERAL TARGETS AT APPROXIMATELY 13.000 YARDS INTO 11.000 YARDS. AT THIS TIME TARGETS APPEARED TO SPLIT. ONE CLOSING, ONE STAYING AT APPROXIMATELY 11.000 YARDS. TRACK CLOSING TARGET INTO APPROXIMATELY 5,000 YARDS AT WHICH TIME TARGET OPENED IN RANGE, WHILE SECOND TARGET CLOSED AT HIGH RATE OF SPEED. THIS SEEMED TO BE THEIR DESIGNED METHOD OF ATTACK. EXPERIENCED DIFFICULTY IN TRACKING CLOSING TARGETS BECAUSE OF SMALL RADAR RETURN AND JAMMING. JAMMING WAS IN THE FORM OF RADAR INTERFERENCE, TO WIT: SINE WAVE EFFECTS ON B AND SWEEPS, SPIKE EFFECTS AND BLOT OUT EFFECTS ON A AND R SWEEP. ALL INCOMING TARGETS WERE TRACKED AND EITHER LOCKED ON GAITED. THROUGHOUT ENGAGEMENT ENCOUNTERED BLOT OUT EFFECTS ON ALL SWEEPS SIMILAR TO WEATHER OR JAMMING. UPON MANY OCCASIONS TRAGETS SEEMED TO HEAD FOR THESE AREAS OF COVER. CHANGING FREQUENCIES AND PULSE REPETITION RATE ELIMINATED MOST OF THE ELECTRONIC EFFECTS (JAMMING). TARGETS WERE TAKEN UNDER FIRE

PAGE THREE RUMFUA 701 SECRET

DURING THIS TIE TWICE. AT TIMES 2026 COMMENCED FIRING, 2027 CEASED FIRING: TIE 2032 COMMENCED FIRING, 2935 CEASED FIRING.

3. RECEIVED DESIGNATION OF TARGET AT 8,000 YARDS CLOSING AT HIGH SPEEDS, 22 KNOTS. 2039 TAKEN UNDER FIRE, SHOT APPEARED TO BE DIRECTLY

## **SECRET**

## -SECRET

ON TARGET IN RADAR SCOPE. TARGET OBSCURED BY SPLASHES AND DISAPPEARED FROM SCOPE. CEASED FIRING 2043 AT RANGE 4,000 YARDS.

- 4. RECEIVED DESIGNATION OF TARGET CLOSING HIGH SPEED. 2114 FIRED ROUND ACROSS ITS BOW. TARGET OBSERVED TO TURN AWAY AND OPEN RANGE.
- 5. RECEIVED DESIGNATION OF TARGET AT 15,000 YARDS. LOCKED ON AND OBSERVED TWO SMALL TARGETS. TARGET SPLIT, ONE MAINTAINING ITS RANGE, THE OTHER CLOSING. LOCKED ON CLOSING TARGET AT 11,000 YARDS. 2126 FIRED WARNING SHOT ACROSS THE BOW. TARGET CONTINUED TO CLOSE IF RANGE. TIME 2131 COMMENCED FIRING AT RANGE 9,000 YARDS. TARGET COMPLETELY OBSCURED BY SHOT. ESTIMATED 20 ROUNDS. NO TARGET VISIBLE ON SCOPE WHEN SHOT SPLASH CLEARED AWAY. CEASED FIRING 2132.
- 6. SEVERAL MORE TARGETS TRACKED BUT NOT TAKEN UNDER FIRE WHEN RAGE OPENING.

#### 7. NOTES:

- 1. HEAVY ELECTRONIC JAMMING OR INTERFERENCE NOTED DURING FIRST PART OF ENGAGEMENT.
- 2. TARGETS THROUGHOUT APPEARED EXTREMELY SMALL, VERY DIFFICULT TO LOCK ON AND TRACK.
- 3. ONE TARGET TRACKED AT PLUS 30 KNOTS, THE REST TRACKING APPROXIMATELY 20 TO 23.

0 191522Z ZYH
FM USN 27J
TO QUEBEC ONE/ALFA
/AFSSO CONAD
/AFSSO SAC
AFSSO TAC
PLUS USN 467P
COMNAVPHIL
YXDLXH/ALL CVA DETS WESTPAC
ZEM
S E C R E T KIMBO
2/Q1/VHN/R26-64 ST 22Ø SIGINT READINESS BRAVO, OUTBOARD, REPORT
NUMBER 5
HAVE INDICATION THAT ELEMENT DRV NAVAL FORCE SOUTHERN
FLEET AREA TO CHANGE FROM ALERT GRADE ONE TO GRADE THREE AT
1922ØØZ。



NSA25X3

CRITIC CRITIC CRITIC CRITIC CRITIC CRITIC CRITIC CRITIC CRITIC CRITIC

..

ZK ZK

ZCZC

ZYH

FM USN 27

TO DIRNSA

ZEM

SECRET KIMBO QUEBEC/GOLD

CRITIC-2-64

INTERCEPT RECEIVED 191513Z INDICATES DESOTO WILL BE ATTACKED

BY VHN ENTITIES TONIGHT. SPECIFIC TIME UNDETERMINED

CFT.

1199//115527Z SEPT DTG 191528Z

ZZ YEKAAH

DE YMZDAH 93B 19/1547Z SEP

ZKZK ZZ ZZZ DE

Z 191548Z ZYH

FM USN 27

TO DIRNSA

ZEM

#### SECRET KIMBO

SPECIAL TECHNICAL SUPPLEMENT TO CRITIC MESSAGE 2-64

GWIR 253, 259, PHAAN DOOIJ ((1GRU)). ((1GRU)) BAOS DOONG

TINHF HUONGS. NGAY S BAOS CAOS TANS PHONG KHOONG.

DEEM DANHS BIETTJ KICHS. TRACKS

VHNB 5050/97INJ DE JI2U/3684M/1513 DDA:

191513Z/USN-27:

NR 47 CK 35 1909 2120 BT

TO 253, 259, SUB UNIT ((1GRU)). ((1GRU)) ALERT CONDITION SIT-

UATION L IMMEDIATELY ((2CRG)) AIR DEFENSE NIGHT STRIKE

RAIDERS. TRACK.

#### (confidential HVCCO until filled)

NSA FORM N2288 REV AUG 63 (Supersedes N2288 REV JUN 61 to be used until exhausted)

# SECURITY CLASSIFICATION

COPY NR.

DRF

ADP В

B2

B21 B22

B23 B26

PØ5 NSASCO

DISTRIBUTION

ACTION PRECEDENCE IMMEDIATE

INFO PRECEDENCE NONE

SPECIAL HANDLING NONE

FROM DIRNSA

DATE:

19 SEPTEMBER 1964

JCS J3 (JRC CDR FITZWATER)

DIA/CIIC ATTN: COL GASPARD

SECRET KIMBO

B2Ø5/327

TO:

DESOTO SURVEILLANCE

REF: B2Ø5/323/64

1, THIS MESSAGE UPDATES INFO CONTAINED REFERENCE MESSAGE. 181233Z THE USS MORTON REPORTED OPENING FIRE ON THREE (LATER CORRECTED TO FIVE) ENEMY TARGETS WHICH WERE CLOSING IN ON HER. 181719Z -- A MESSAGE TO ALL STATIONS STATED QUOTE AT 193ØG (123ØZ) 2 US DESTROYERS ((WERE LOCATED)) 40 NM EAST OF HON MAT. IN THE GIANH RIVER WE HEARD GUN FIRE UNQUOTE. THE MSG CONSIDERS POSSIBLE ENEMY

ACTIONS SUCH AS ATTACKS ON MILITARY, POLITICAL AND ECONOMIC TARGETS, MAINLY NAVAL AND AIR DEFENSE. CALLS FOR ALERTNESS, PREPAREDNESS, AND CLOSE COMMUNICATIONS AND REPORTING.

190120Z - HAIPHONG INFORMED A CARGO VESSEL, DOAN KET, THAT QUOTE THE ENEMY WAS AT PRESENT STRONGLY ACTIVE, TO PREPARE FOR BATTLE AND NOT TO AWAIT ORDERS UNQUOTE. COMMENT: USN-27 (THE INTERCEPT SITE) STATED FELT THIS WAS A DEFENSIVE REACTION.

DRAFTER	RELEASING OFFICER	RELEASED AT (ZULU)	
	_	19154Ø <b>2</b>	
	5174s DELMAR C. LANG, LT COL, USAF	PAGE PAGES	
	CH B2Ø5, 5174s	1 0, 3	
		AGI NR.	
	P.L. 86-36		
		Ø9Ø16/19	
REFERS TO MESSAGE	SECURITY CLASSIFICATION	отс	
AGO		1916ØØZ	
AGI			
DTG	SECRET KIMBO		
SUSPENSE	OECKET KIMDO		

NSA FORM N2288 REV AUG 63 (Supersedes N2288 REV JUN 61 to be used until exhausted) COPY NR. SECURITY CLASSIFICATION ACTION PRECEDENCE SPECIAL HANDLING DISTRIBUTION FROM DATE: TO: 190309Z - A BADLY GARBLED MSG FM AN UNID MOBILE UNIT IN NORTHERN FLEET INFORMED HAIPHONG THAT THEY WERE PREPARING IMMEDIATELY. MSG MENTIONS INDIVIDUALS WHO, FROM INFO DERIVED FROM MSGS NOTED IN LATE NSA25X3 AUGUST, MAY REFER TO DRV NAVAL VESSEL COMMANDERS ACTIVE IN THE NORTHERN FLEET AREA. THE ABOVE MSGS ARE THE ONLY REFLECTIONS WHICH HAVE BEEN RECEIVED HERE RELATIVE TO THE GULF OF TONKIN INCIDENT. TO DATE, NONÉ OF THEM APPEAR TO BE OFFENSIVE IN NATURE. IN ADDITION, THERE HAVE BEEN CERTAIN REFLECTIONS OF ACTIVITY IN COMM FACILITIES DRAFTER RELEASING OFFICER RELEASED AT (ZULU) PAGE PAGES DOCUMENT MARKING OF

AGO
AGI
DTG
SUSPENSE

SECRET KIMBO

SECURITY CLASSIFICATION

AGI NR.

AGO NR.

Ø16/19

to be used until exhausted)	SE	SECURITY CLASSIFICATION	COPY NR.
ACTION PRECEDENCE	INFO PRECEDENCE		
FROM		DATE:	DISTRIBUTION
<b>70:</b>			
			NSA2
2. ADDITIONAL RELEV	ANT MESSACES AR	RE INCLUDED IN 2/0/VHN/R16-64,	
191138Z QUOTE RECAP	OF SIGINT OBSER	RVATIONS RELATING TO 2/4 AND 1	8
SEPTEMBER GULF OF TO	NKIN NAVAL ENGA	AGEMENTS UNQUOTE.	
M/R: Message undate	s info sent to	JCS and DTA on 18 September in	n
M/R: Message update response to PROD Req	s info sent to uirement NR 562	JCS and DIA on 18 September in 2-64.	n
	s info sent to uirement NR 562	JCS and DIA on 18 September in 2-64.	n e e e e e e e e e e e e e e e e e e e
	s info sent to uirement NR 562	JCS and DIA on 18 September in 2-64.	n
	s info sent to uirement NR 562	JCS and DIA on 18 September in 2-64.	n e e e e e e e e e e e e e e e e e e e
	s info sent to uirement NR 562	JCS and DIA on 18 September in	n e e e e e e e e e e e e e e e e e e e
	s info sent to uirement NR 562	JCS and DIA on 18 September in	n e e e e e e e e e e e e e e e e e e e
	s info sent to uirement NR 562	JCS and DIA on 18 September in	n e e e e e e e e e e e e e e e e e e e
	s info sent to uirement NR 562	JCS and DIA on 18 September in	n
	s info sent to uirement NR 562	JCS and DIA on 18 September in 2-64.	n e e e e e e e e e e e e e e e e e e e
	s info sent to uirement NR 562	JCS and DIA on 18 September in	n e e e e e e e e e e e e e e e e e e e
	s info sent to uirement NR 562	JCS and DIA on 18 September in 2-64.	n e e e e e e e e e e e e e e e e e e e
	s info sent to quirement NR 562	JCS and DIA on 18 September in	
response to PROD Req	s info sent to uirement NR 562	JCS and DIA on 18 September in 2-64.	RELEASED AT (ZULU)
response to PROD Req	s info sent to uirement NR 562	2-64.	RELEASED AT (ZULU)
response to PROD Req	s info sent to uirement NR 562	2-64.	RELEASED AT (2010)
response to PROD Req	s info sent to uirement NR 562	2-64.	RELEASED AT (ZULU)  2 PAGE PAGES
response to PROD Req	s info sent to uirement NR 562	2-64.	PAGE PAGES  3 OF 3
response to PROD Req	s info sent to uirement NR 562	2-64.	PAGE PAGES  3 OF 3  AGI NR.  4GO NR.
response to PROD Req	s info sent to uirement NR 562	2-64.	PAGE PAGES  3 OF 3  AGI NR.
DESPONSE TO PROD REQ	s info sent to puirement NR 562	RELEASING OFFICER	PAGE PAGES  3 OF 3  AGI NR.  4GO NR.
DRAFTER DOCUMENT MARKING	quirement NR 562	RELEASING OFFICER	PAGE PAGES  3 OF 3  AGI NR.  4GO NR.

DE YEKAAH 53Ø 19/1612Z SEP ZKZK OO AZS DE 0 1916Ø8Z ZYH NSA25X3 FM DIRNSA TO OSCAR/VICTOR XRAY ALL CVA NSG DETS WESTPAC ZEM S E C R E T KIMBO 2/0/CCN/R14-64 ST 160 FOLLOW-UP NR ONE TO DIRNSA 2/0/ R13-64 SPOT REPORT, DTG 190306Z THE TRANSMISSION OF THREE MESSAGES DURING A TWO-HOUR PERIOD VIS-A-VIS AN OCCASIONAL MAXIMUM OF TWO FOR AN ENTIRE DAY CONTINUES TO BE INEXPLICABLE. HOWEVER, THIS ACTIVITY IS NOT CONSIDERED SIGNIFICANT SINCE ALL AVAILABLE DATA DOES NOT REVEAL A RESUMPTION OF THIS ACTIVITY THROUGHOUT THE REMAINDER OF THE DAY, AND THE ROUTINE TRANSMISSION OF PRACTICE MESSAGES CONTINUES. FINALLY, IT IS PRESUMED THAT COMMUNICATIONS BETWEEN / WERE ESTABLISHED SINCE NO FURTHER INSTRUCTIONS WERE OBSERVED BEING TRANSMITTED BETWEEN FURTHER, THERE HAS BEEN NO MANIFESTA-TION OF UNUSUAL SHIP ACTIVITY IN THE AREA. SHIPS ARE BELIEVED TO BE ENGAGED IN ROUTINE PATROL AND COASTAL SURVEY OPERATIONS AND ARE SUFFICIENTLY DISPERSED WITH NO OSTENSIBLE CONCENTRATIONS OR EVIDENCE OF IMMINENT BUILDUPS.

CONSEQUENTLY, DATA CURRENTLY AVAILABLE FROM COMINT REVEALS NO APPARENT ASSOCIATIONS OF THE FOREGOING ACTIVITY WITH THE 18 SEPTEMBER INCIDENT INVOLVING THE USS MORTON AND USS EDWARDS.

ACCORDINGLY, THIS WILL BE A FINAL REPORT OF THIS ACTIVITY UNLESS FURTHER DEVELOPMENTS ARE OBSERVED WHICH HAVE ANY POTENTIAL SIGNIFICANCE.

KZK ZZ RNI DE

Z 1917Ø4Z ZYH

FM DIRNSA

TO OSCAR/VICTOR XRAY

ALL CVA NSG DETS WESTPAC

USN-467P

SECRET KIMBO 2/0/VHN/R17-64

NSA FOLLOW-UP TO USN-27 CRITIC NR 2-64:

A TRANSLATION ACCOMPLISHED AT NSA OF THE MESSAGE ON WHICH
THE USN-27 CRITIC REPORT WAS BASED INDICATES THAT THE MESSAGE
READS AS FOLLOWS: QUOTE FROM: (POSSIBLY) BEN THUY TO T253 AND
T259 AND SUB UNIT (ONE GROUP UNRECOVERED). (ONE GROUP UNRECOVERED)
ALERT CONDITION SITUATION ONE. BY DAY (POSSIBLY DISPERSE FOR)
AIR DEFENSE. BY NIGHT STRIKE THE RAIDERS. (SIGHED) TRACH UNQUOTE.
COMMENT: BEN THUY IS THE LOCATION OF THE HEADQUARTERS OF THE
SOUTHERN FLEET. THE VESSELS T253 AND T259 ARE TENTATIVELY THOUGHT
TO BE MOTOR TORPEDO BOATS. THE SIZE OF THE SUB-UNIT, IN TERMS OF
NUMBER OF VESSELS, IS UNKNOWN. IN LIGHT OF CONCERN PREVIOUSLY
EXPRESSED BY NORTH VIETNAMESE NAVAL AUTHORITIES OVER GUARDING
AGAINST THE SOUTH VIETNAMESE RAIDERS THE POSSIBILITY EXISTS THAT
THEIR CONCERN AS EXPRESSED IN THIS MESSAGE IS AS APT TO BE FOR
SOUTH VIETNAMESE VESSELS AS IT IS FOR THE U.S. DESTROYERS.

# TOP SECRET

191821Z

FM JCS

TO RUHPA/CINCPAC

INFO ZEN/CSA

ZEN/CNO

ZEN/CUSAF

RUECEM/XMX

RUHPB/CINCPACFLT

RUMSMA/COMUSMACV

RUATUL/COMSEVENTHFLT

RUEPCR/NSA

RUMFUI/CTF 77

RUMGUN/CTG 77.6

RUMFCR/CTU 77.6.6

RUMGCR/USS MORTON

RUMGCR/USS RICHARD & EDWARDS

RUEHCR/AMEMB SAIGON

RUEPIA/CIA

RUEPWW/WHITE HOUSE

RUEHCR/STATE DEPT

ZEN/SECDEF

TOPSECRET JCS 8869-64 JCS SENDS.

SUBJECT: DESOTO PATROL (U)

REFERENCE: A. JCS 8838 DTG 182358Z

1. DEFER DESOTO PATROL UNTIL FURTHER INSTRUCTED.



unciass	ified until filled)			-	
(Supersede	N2288 REV AUG 63 S N2288 REV JUN 61 until exheusted)	<u> </u>	FOP S	ECRET	COPY NR.
	recedence ŒDIATE	PRIORITY	E	SPECIAL HANDLING COMINT CHANNELS	
1111.	MOTATE:	1111011111		COMINI CHANNELE	DISTRIBUTION
FROM:	DIRNSA		DATE	: 19 SEPTEMBER 1964	ADN ADP
TO:	_USM-626_	USA-37	USN-27J	7	PØ5 D32
			USA->/	A. A. A. A. A. A. A. A. A. A. A. A. A. A	B
		The state of the s	USA-32		B2
			USM-626J	The state of the s	B21 B22
	USN-86	USN-27	USM-9	**************************************	B23
INFO:	USAFSS				B26
	CGUSASA		NSAPAC RE	EP VIETNAM (C)	NSASCC AFSS FM
ı			11 E H 12 E 1 7 E		ASALNGP
			CGUSASAPA	IC .	ADNSG
,	SUSLO (M)		PACSECTY		DRF
	HQ NSAPAC ASSTDIRNAVSECG	RII	DIRNAVSEC		NSA25X3
			22	, 4440	NSA25X6
	Notification of re of this acti		 h regard t	o DESOTO Patrol. SNO	0
					P.L. 86-36
DRAFTE	and the same of th		RELEASING	OFFICER	RELEASED AT (ZULU) 191945 2
	CH B2Ø51	/5174s		CH B2Ø51/5174s	PAGE PAGE
	ING				1 OF 1
					AGO NR.
REFERS	TO MESSAGE	<del></del>	SECURITY	CLASSIFICATION	Ø9Ø25/19
GO	N	HANDT.	<del>E VTA COMT</del>	NT CHANNELS ONLY	192ØØØZ
AGI DTG	O N	ì			
SUSPEN			IUT	SECRET	

# TOP SECRET

OO RUEKDA RUECW RUEPCR RUEPIA RUEAHQ

DE RUMFUN 52 20/0225Z

Z 0 200225Z

FM CTG SEVEN SEVEN PT SIX

TO RUATUL/COMSEVENTHFLT

RUXHIHL/CINCPACFLT

INFOR ELDA/JCS

RUECW/CNO

RUHLHQ/CINCPAC

RUMGUI/U4L5/CTF SEVEN SEVEN

RUEPCR/WHITE HOUSE

RUEPCR/STATE DEPT

RUEKDA/SEC DEF

RUEPIA/CIA

KEPCR/DIRNSA

RUMJIR/AMEMB SAIGON

RUMSMA/COMUSMACV

RUMFS/COMNAVPHIL

RUWPCR/AP3V/CTU SEVEN SEVEN PT SIX PT SIX

RUMSBJ/M3TC/CTU SEVEN ZERO PT TWO PT ONE

RUEAHQ/DIA

ВТ

#### TOPSECRET

TONKIN GULF DESOTO PATROL (S)

SITREP ELEVEN AND FINAL

- A. COMSEVENTHFLT 12Ø633Z
- B. MY 192135Z

# TOP SECRET

# TOP SECRET

- 1. IAW DIRECTIVES FROM HIGHER AUTHORITIES,
  DESOTO PATROL TERMINATED AND STRIKE
  POSTURE CANCELLED.
- 2. USS MORTON WITH COMDESCIV 52 EMBARKED/
  USSR EDWARDS ENROUTE JOIN TG 77.6. USS SABALO
  ORDERED WITHDRAW GULF OF TONKIN LIFEGUARD STA
  AND HONORED JOIN CTG 77.7.

PAGE TWO RUMXMMFUN 52 T O P S E C R E T

- 3. CTG 77.6 INS CONSTEL WITH MORTON/EDWARDS
  WILL PROCEED SUBIC FOLL TRANS YANKEE TEAM DUTY TO
  CTG 77.7 2Ø SEP IAW COMSEVENTHFLT 2ØØØ26Z.
  NOTAL.
- 4. THIS IS FINAL SITREP.

GP-1

2Ø12ØØZ		
AFSSO CONAD		
AFSSO SAC		
AFSSO TAC	P.L.	86-36
COMNAVPHIL	P.L.	
ALL CVA DETS WESTPAC	2	
ZEM		
THE PARTY MANAGEMENT		

SECRET KIMBO

2/Q1/VHN/R28-64 ST22Ø SIGINT READINESS BRAVO, OUTBOARD, REPORT NUMBER 7

MSG INTERCEPTED AT 200945Z STATES THAT SEVENTH FLEET STILL SOUTH OF DEMARCATION LINE AND THAT GOIN XON ISSUED ORDERS TO CARRY OUT GULF PATROL.

COMMENT: IDENTITY GION XON NOT KNOWN THIS STA. MSG ADDRESSED TO ALL STATIONS AND POSS REFERS TO ENTIRE GULF TONKIN.

/P.L. 86-36

# **SECRET KIMBO**

ZKZK OO NRL HHA NOL DE

ZKZK OO RNI DE
O 2Ø18Ø5Z ZYH
FM DIRNSA
TO OSCAR/VICTOR XRAY
USN-467P
ALL CVA NSG DET WESTPAC
SSO FORT RITCHIE
ADDEUR
ZEM
SECRET KIMBO 2/0/ R11-64 ST 175,220
SIGINT READINESS BRAVO OUTBOARD TERMINATED
IN VIEW OF THE POSTPONEMENT OF FURTHER PATROLLING BY
US SHIPS IN THE GULF OF TONKIN AND THE LACK OF EXTENSIVE
OR DRV REACTION, SIGINT READINESS BRAVO OUTBOARD IS HEREBY
TERMINATED. NORMAL REPORTING PROCEDURES HAVE BEEN RESUMED.

#### (confidential HVCCO until filled)

(Supersed	M N2288 REV AUG 63 le 5 N2288 REV JUN 61 d until exhausted)	TOP SECR	ET DINAR	COPY NR.
	PRECEDENCE	INFO PRECEDENCE	SPECIAL HANDLING	
	MEDIATE	PRICRITY	NONE	DISTRIBUTION
FROM:	THE APPROPRIES OF STREET	DAT	The and compare works	ADN
FRUM	DIRNSA	DAT	E: 2Ø SEPT 1964	ADP
TO:	пея ээ		T USA-68	PØ5
10:	USN-27		UDM = OO	PØ4
	USN-27J	***************************************		031
	USM-626			D32
		USM-626J		B
	I	USM-9 USA-57		B2
	<u> </u>	UDN-7		B21
INFO:	HQ NSAPAC	CHSA	SAPAC	B22 NSA25X3
INFO.	NSAPAC REP VIE		CTYRGN	B23
	WERKT BOY TELST VILLY		AVSECTRUPAC	B24
			DIRNAVSECGRUPAC	B26
				C3
	NOAPAC REP PHIA	UNCC	050	Pi
	USAFSS	<b>"</b>		AUSLO
	CGUSASA	ener	O (M)	NSASCC
	DIRNAVSECGRU	2002	O (FI)	ASALNGP
	DIMMASEOGIO			AFSS/FM
<del>г о Р</del>	SECRET DIN	AR	*	DRF
. 0 1	O E O II E I EXIVE	NSA25X	(6	
B2Ø5/3	831/64			
SRB OF	TBOARD TERMINAT	TON		
REF:	A. DIRNSA B2Ø5	/319-64, 171655Z SMCIN	B. DIRNSA B2Ø5/326/64	9
1 <b>9</b> 1ØØ5	z. in view of :	SUSPENSION OF DESOTO P.	ATROL AND LACK OF EXTEN	sive
	DRV REACTIONS,	SIGINT READINESS BRAV	O OUTBOARD DECLARED REF	
ALFA A	- AND EXTENDED REF	BRAVO HEREBY TERMINAT	ED. ACTION ADDEES WILL	
RESUME	E NORMAL REPORTI	NG POSTURE		
	· · · · · · · · · · · · · · · · · · ·		his and in the	
M/R; dis <b>c</b> us	sed with Chief,	SIGINT Readiness condi B2, ADP, and DIR. SN	tion. This action was 00 aware of this action	,
DRAFTE	I.R.	RELEASING	OFFICER	RELEASED AT (ZULU)
_	<del></del>			2Ø1745 <b>z</b>
	. B2Ø	51/5174s	CH B2Ø51/5174s	PAGE PAGES
_				1 of 1
		D. T. 06.36		AGI NR.
		P.L. 86-36		
				AGO NR.
<del></del>				Ø9ØØ7/2Ø
REFERS	TO MESSAGE	SECURITY	CLASSIFICATION	DTG
460				2Ø1819Z
AGI	a a market			
DTG	191ØØ5Z	TOP SEC	RET DINAR	
SUSPEN	ISE			I

#### 81

# TOP SECRET DINAR



ZKZK PP ZLA AOH HII NRL DE

P 230436Z

FM USN 27

TO DIRNSA

INFO CNO

HQ NSAPAC

CINCPAC

DIRNAVSECGRU

DIRNAVSECGRUPAC

ZFM

TOPSECRET DINAR SECTION ONE OF TWO

OTC USN 467P ORIGINATES

SIGINT SUPPORT TO DESOTO PATROL

- A. DIRNSA B2Ø5/328-64 DTG 19144ØZ
- B. DIRNSA B2Ø5/334-64 DTG 221629Z (PASEP)
- 1. REF ALFA NOT HELD USN 27 OF USN 467P FILES.
- 2. AS REQ REF BRAVO HEREWITH BY TOI/TOR DESOTO REFLECTIONS

REACTIONS AND POSS RELATED SIGINT INFO RECD ABOARD USS MORTON

PRIOR 181233Z:

TOI 170015Z MSG FM PORT WALLUT TO UNIDENTIFIED "//IN HERE!// DO NOT FIRE PROBABLY RELATED TO FIRING TRAINING. TOI 170238Z MSG FM PORT WALLUT TO T120 "NR 15. TO ALL STATIONS AND ALL SHIPS. ((GRM)) ARRIVE KHANG ((QRM)). RECOGNITION OF THE ENEMY BY HEADQUARTERS ((1GRG)) POSIBILITIES: ((2GRG)) ENTER ((2CRU)) PROVIDE ((XCM)) WITH FORCE THE SOUTHERN AREA ((4GRG)). ALL STATIONS WAIT ((2GRU)) TAKE PRECAUTIONS (AGAINST) THE ENEMY ATTACK (WHETHER) BY SEA OR AIR ((2GRG)) PROVOKE. TOR 170258Z USN 27 PASSED FOL MSG: "1. FOLLOWING GIST FURNISHED FYI: A. 170554Z/27: THE SEVENTH FLEET'S INTENTIONS NSA25X3 ARE POSSIBLY TO MOVE IN AND TO PROVOKE. ALL STATIONS ARE NOTIFIED THE ENEMY COURSE IS CLOSE TO SHORE PLANNING TO PROVOKE US. B. BASED ON CORRUPT TEXT -DE NGL2 ((PORT WALLUT))" TOI 170410Z USN 27J 2/Q1/VHN/R07-64. DTG 170315Z TOI 170411Z USN 27 2/Q/VHN/R99-64 DTG 170258Z TOI 170420Z FM PORT WALLUT TO UNIDENTIFIED "NR 18. (YOU) MUST WAIT ((2GRU)): PREPARE TO CAMOUFLAGE; THE ENEMY (WILL) POSSIBLY PROVOKE AND ATTACK US BY SEA (AND/OR) BY AIR: ((2GRU)) INSIDE THE 17TH AND 18TH OF SEP." TOR 17055Z USN 27J 2/Q1/VHN/R06-64, DTG 170120Z TOI 170528Z FM PORT WALLUT TO UNIDENTIFIED "NR ((SHIP BLKS)) ALL SHIPS RELAY STATION R2D ((2GRG)) ((2GRG)) OBSERVED AT 1020 HRS 2 DESTROYERS AT BEARING OF 99//SHIP BLSK//SPEED 18 KNOTS." TOR 170618Z USN 27J 2/Q1/VHN/R10-64 DTG 170515Z TOI 170725Z FM BEN THUY TO UNIDENTIFIED "//IN HERE// COAST; ALSO POSSIBLE ((22GRU)) TO RAID ((2GRU)). "K" ((XGRM)) GUARD ((3GRU)) REMAINING

COMMUNICATION WITH "K".

TOI 170745Z FM BEN THUY TO UNIDENTIFIED "ENEMY POSSIBLE ((2CRU) WITH ACTIVITY AT LAOS; POSSIBLE SHELL THE COAST LINE; ALSO COULD POSSIBLE ((2CRU)) RAID ((2CRU)). "A'S" DIRECTIVES ((2CRU)) MUST STRENGTHEN ((2CRU)); GUARD; MAINTAIN COMMUNICATIONS WITH "K". TOI 170810Z FM VINHSON TO BEN THUY "TO SUBUNIT 6 ((1CRU)) RECEIVED ORDERS TO POSTPONE THE BATTLE.

TOI 170919Z FM PORT WALLUT TO T231 "NR 22. TO ALL STATIONS, T120, 134, 142, T227. ((2GRU)) REPORTS 1430G AT A BEARING OF 45 DEGREES, RANGE 26HCM, COURSE 328 DEGREES, SPEED 15 KNOTS; 2 DESTROYERS THREATENING."

TOR 170938Z USN 27J 2/Q1/VHN/R13-64 DTG 170853Z TOR 171000Z WUN 27J 2/Q1/VHN/R08-64 DTG 170335Z

TOI 171045Z FM QORT WALLUT TO UNIDENTIFIED SHORE STATION NORTH FLEET "NR 2. TO T134, 120, 142. WITHIN THE RADIO NET, THE ORDER IN WHICH TO COME UP (IS AS FOLLOWS): SUB-UNIT ONE, THEN SUB-UNIT TWO, THEN SUB-UNIT 3 ((4GRU)) REPEATEDLY DISORDERLY BY NITE ((REMAINDER OF HLNT GRBLED)).

TOR 171253Z USN 27J 2/Q1/VHN/R12-64 DTG 17Ø83ØZ TOR 171845Z USN 27J PASSED FOL MSG

"1. MSG REPOERTED INTERCEPTED REF

ALFA (170810Z ENTRY) VERSION REF BRAVO INTERCEPTED THIS STA AT 170823Z.

2. REF BRAVO (171000Z ENTRY) USES QTE DINH UNQTE AS SIGNATURE.

SEARCH CONFIRMED IN VERSION REPORTED REF BRAVO QTE: TO

DETACHMENT 6 "(GARBLED)"

TOR 17191ØZ USN 27 2/Q/VHN/R1Ø1-64 DTG 17175ØZ TOR 172Ø12Z DIRNSA 2/O/VHN/R12-64 DTG 171652Z

TOR 180037Z USN 27J PASSED FOL MSG: "A. USN 467P SPOT INTEL ITEM 170845Z

B. USN 27J FOLLOW-UP NR Ø5 TO 2/Q1/VHN/2Ø7-64 DTG 17Ø853Z NOTAL

1. MSG REPORTED INTERCEPTED REF C. DIRNSA B2Ø5-318-64 DTG ALFA WAS VERSION REF BRAVO INTERCEPTED THIS STA AT 170832Z. 2. REF BRAVO USES QTE DINH UNQTE AS SIGNATURE. SEARCH CONFIRMED THIS PERSONALITY TO BE LINKED WITH SOUTHERN FLEET ACTIVITY IN THE PAST. BELIEVE USE OF QTE DINH UNQTE TO MEAN POSTPONE AS REPORTED REF ALFA INCORRECT IN THIS INSTANCE, DUE TO LOCATION IN SENTENCE STRUCTURE. 3. FOL IS USN 27J VERSION REPORTED REF BRAVO QTE: TO RECEIVED ORDERS ((POSS TO FIGHT)) DIN. ((U/I DETACHMENT PERSONALITY)) COMMENT: UNRECOVERED GRP BELIEVED TO MEAN QTE HAVE NOT YET UNCTE. NO RELATED ITEMS NOTED THIS STA." TOR 180217Z USN 27J 2/Q1/VHN/R11-64 DTG 170700Z TOR 180219Z USN 27 2/Q/VHN/R100-64 DTG 171110Z TOI 180247Z FM: U/I (ON SHIPPING/FISHING FREQ) TO. VOU2 (SHORE STA CONTROL):

"CAN SEE CLEARLY 946, 950. PREPARING FOR BATTLE. MET ANOTHER

//QRM// ABOUT 100 METERS AWAY CAN SEE CLEARLY NR 946, NR 950 PRESENTLY

PREPARING((GRBL)) PLEASE INFORM DISTRICT AND OO DISTRICT 22800."

NOTE: ANTENNA RIGGED FISHING CRAFT PASSED BY DESCTO (DISTANCE 2000

YARDS)).

#### TOPSECRET DINAR FINAL SECTION OF TWO

TOI 1803052 FM PORT WALLUT TO: U/I

NR YM GO 142, 134, 120, AT 1930L 18 SEP THE T142 RETURN TO
PORT ((2GRU)). T 1830G 19 SEP THE T132 (SWATOW) RETURN TO PORT
((2GRU)) TO ADMINISTER ((2GRU)) FIRING AND ((2GRU)) AFTERWARDS

RETURN TO BAI CHAY TO TAKE ON ((2CRU)) Ø33ØG 2Ø SEP ((2CRU))
ANCHORAGE AREA ((CEM)) CONTINUED

TOI 180324Z FM: PORT WALLUT TO: T146, T120

TO ((2GRG)) \$\phi955G; NR 28. TO T12\$\phi\$ TRANSMIT (TO) COMRADE KIM.

((GRG)) 17 SEP 2 DESTROYERS WERE OUT A SEE. AT \$\phi63\$\phiG\$ 18 SEP

(THE TWO DESTROYERS) WERE ((1GRG)) NAUTICAL MILES NORTHEAST OF HON MATT. T \$\phi83\$\phiG\$ (THE DESTROYERS) WERE 18 NAUTICAL MILES FROM HON MATT.

TOI 180329Z FM: PORT WALLUT TO: U/I

193ØG 18 SEP THE T142 (SWATOW) RETURN TO PORT ((2GRU)). A
183ØG 19 SEP T132 RETURN TO PORT ((2GRU)) TO ADMINISTER ((2GRU))
FIRING AND ((1GRU)) AFTERWARDS RETURN TO BAI CHAY TO TAKE ON
((2GRU)) ..3ØG 2Ø SEP RETURN TO ANCHORAGE AREA ((2GRU))

TOI 180435Z FM: U/I VES TO: CONTRO

PULLING IN NETS NOW THE ENEMY SHIPS ARE DOING ((GBLD)). AGAIN ALMOST ((1GRU)) HERE TO RELEASE //SHIP BLKS// FLY DOWN. IN ORDER TO PREPARE FOR BATTLE ((1GM)) RUN AND BE SEPARATED FROM THE NET ((GARBLED)) VIEWPOINT IN ORDER TO PULL IN THE NET URGENTLY//SHIP BLK// FLY DOWN. (I M) RETURNING TO THUONG RIVER, PRESENTLY AWAITING NEWS.

TIO 180435Z FM: CONTROL TO: U/I VES

(YOU) CONTINUE TILL 1630. THE NET WILL HAVE PLANS (OR STRITGEY)
AFTER ((1GRG)).

TOI 180445Z FM: U/I TO: U/I

NR 2. TO 49. COMRADE NHAN (IS) RETURNING (FOR) THE NETTING:
COMRADE CAN GO OVER TO THE BOAT (TO MEET) COMRADE NHAN. IN
TOI 18\062\0007Z MSG FM PORT WALLUT TO IDENTIFIED: NR 3\00090. TO T12\00090, T227
TRANSMIT TO COMRADE KIM. AT 1\0913G 2 DESTROYERS ARRIVED 3\00090 NM NORTHEAST

NSA25X3

OF LACH CHAO, HEADQUARTERS REMINDS ALL STATIONS TO REINFORCE (OR STRENGTHEN) THEIR DOMMINS AND EXECUTE EXACTLY THE DIRECTIVE NR 6Ø3 OF AUG 22, 1964. TOR 18Ø64ØZ USN 27 DTG 17112 Z TOR 180720Z USN 27 2/Q/VHN/R104-64 DTG 180656Z TOI 180813Z FM T120 TO PORT WALLUT: //IN HERE// SPEED TO ATTACK (OR AMBUS) IN THE BORDER ((2GRU)) HIGHEST DEGREE //QRM// ALREADY ((2GRU)) FIRM SITUATION. TOI 180817Z FM T120 TO PORT WALLUT: THE ENEMY IS CONTINUING TO PROVOKE ((2GRU)) HAVE ORDERS FOR ALL STATIONS. STRENGTHEN (YOUR) AREAS; DISTINGUISH AMERICAN SHIPS; SOUTHERN REGION. DO YOUR BEST TO AVOID PROVACATIONS: TO GRSP (ND) TO ADVOCATE K QJS NEW WAR. TAKE PRECAUTIONS (AGAINST) AN AIRCRAFT ATTACK, ALL STATIONS ((2GRU)) NANCE, DISPERSE (AND) CAMOUFLAGE; ALL PRESENT ((2GRU)) BATTLE (KIM IS NOW BOARD THE T120, WHICH EXPLAINS WHY A SWATOW CLASS PGM IS ISSUING ORDERS SUCH AS THESE) TOI 181002 FM PORT WALLUT TO UNIDENTIFIED: //IN HERE// STRENGTHEN THE AREAS: DISTINGUISH AMERICAN SHIPS: SOUTHERN AREA: DO YOUR BEST TO AVOID PROVOCATIONS; GRISP (AND) ADVOCATE K-1'S NEW WAR; TAKE PRECAUTIONS (AGAINST) AN ENEMY AIRCRAFT ATTACK ((2GRU)) CONT-INUED ALL STATIONS RISE FORWARD PREPARE EVERYONE TO BE READY. TAKE PRECAUTIONS (AGAINST) AN ATTACK WITHIN (OUR) LIMITS BY THE AMERICAN SHIPS IN THE SOUTHERN AREA. TOI 181145Z USN 27J 2/Q1/VHN/R15-64 DTG 18

57524

25**Ø**326Z

AGO NR.

NSA FORM N2288 REV AUG 63 (Supersedes N2288 REV JUN 61 to be used until exhausted)  ACTION PRECEDENCE ROUTINE		SECRET SECURITY CLASSIFICATION		COPY NR.	
		INFO PRECEDENCE	SPECIAL HANDLING		
		ROUTINE	) COM	MINT CHANNELS  DISTRIBUTION	
FROM:	USN-27	p.	ATE: 25 SEP 64	B B2	
TO:	DIRNAVSECGRU			B26 D32	
INFO.	DIRNAVSECGRUP.	AC		PØ4 PØ5	
				P2	NSA2
				ADP	
				T1 DRF	
	COMUSIDO			ADNSG	
	COMNAVFORJAPAI	V			
	COMSEVENTHFLT				
	CTF 72 CINCPACFLT			)	
	CNO				
	DIRNSA				
	ASST DIRNAVSE	CGRU			
9 F C	RET COMINT (	WANNET &			
SEPT D	DESOTO (C)	DIAMINA			
	INGPACFLT 23Ø4Ø6	SZ NOTAL			
1. US	SN 467P DEACTIVE	ATED 232359Z IAW REF	ALFA,		
				j	
123 NC	TE: DTG 23 <b>040</b> 6	5Z UNABLE TO LOCATE L	23.		
L23 NC	TE: DTG 23 <b>Ø</b> 4Ø6	SZ UNABLE TO LOCATE L	23.		
L23 NO			23.	RELEASED AT (ŽULU)	.
				RELEASED AT (ŽULU)	
ORAFTE	<b>R</b>			PAGE PA	GES
ORAFTE					

SECURITY CLASSIFICATION

SECRET

١,

HANDLE VIA COMENT CHANNELS ONLY

REFERS TO MESSAGE

AGO

AGI

DTG SUSPENSE