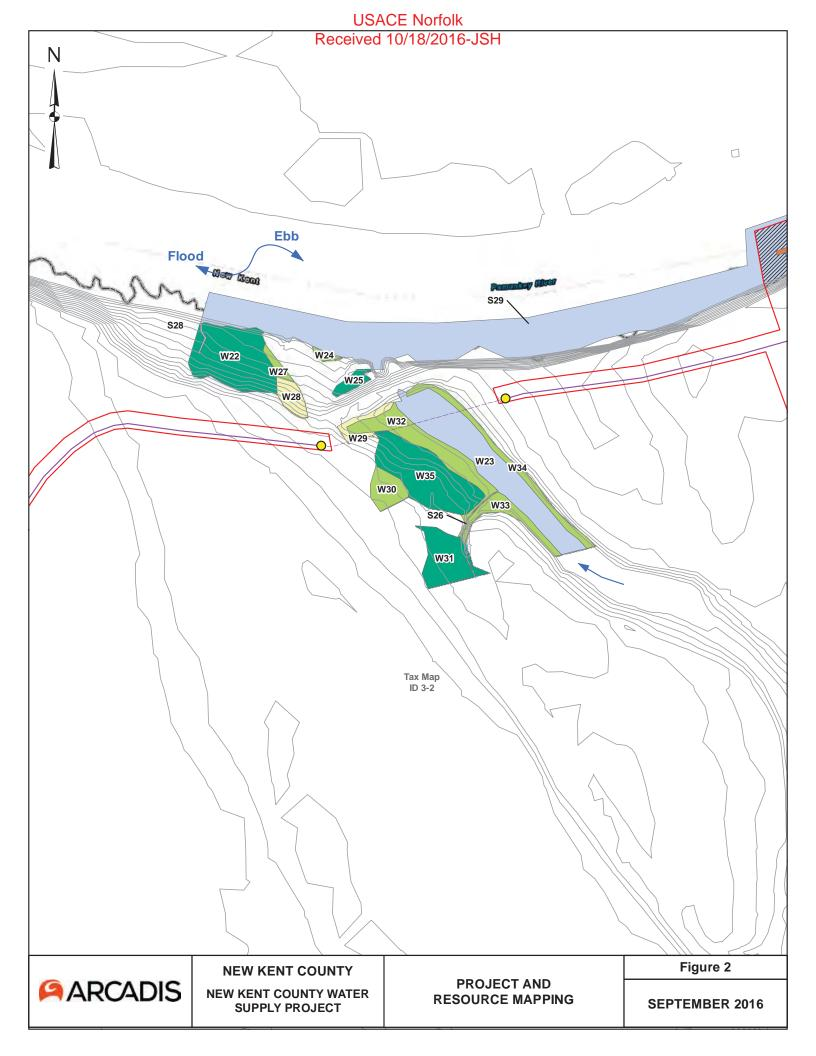
USACE Norfolk Received 10/18/2016-JSH Ν King William Now Kend Flood Ebb MHW Mapped Tax Map ID 3-2

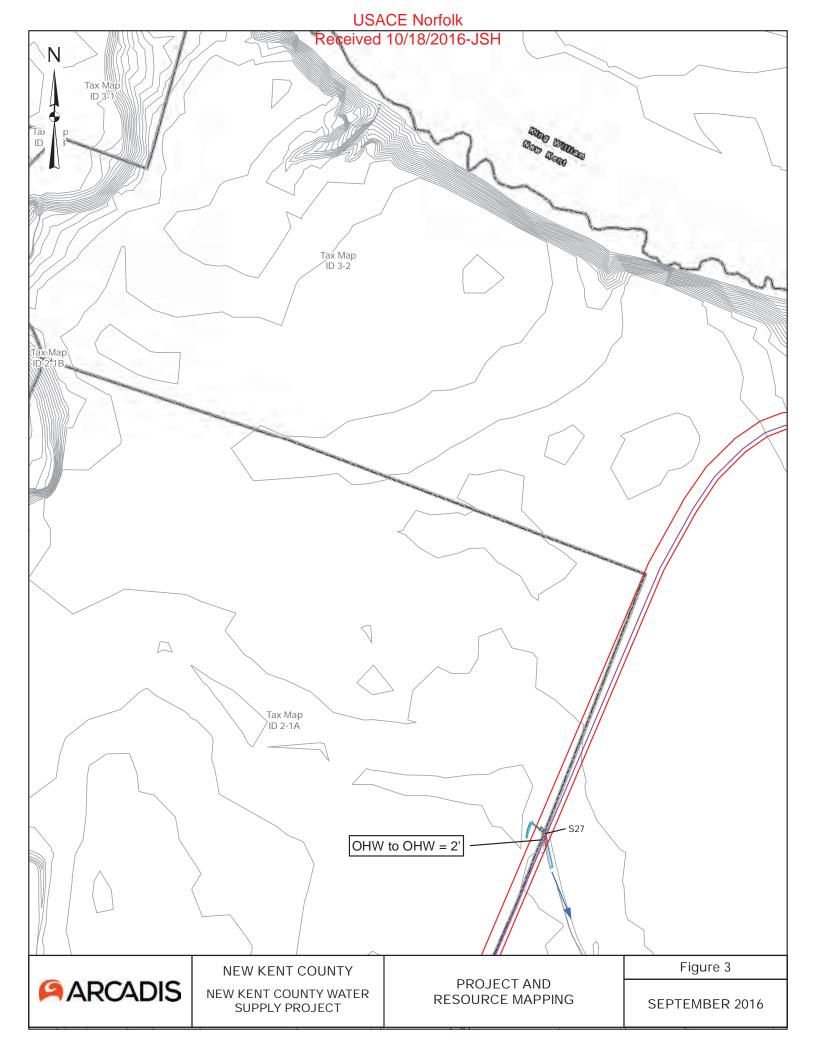


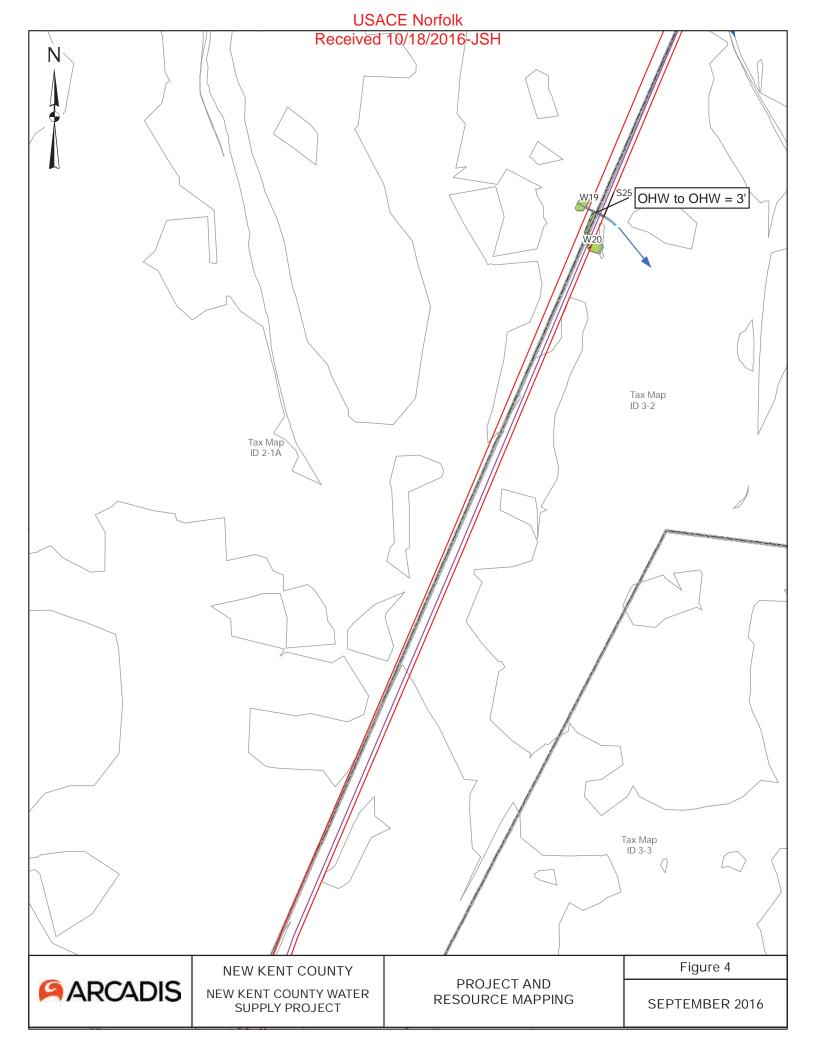
NEW KENT COUNTY
NEW KENT COUNTY WATER
SUPPLY PROJECT

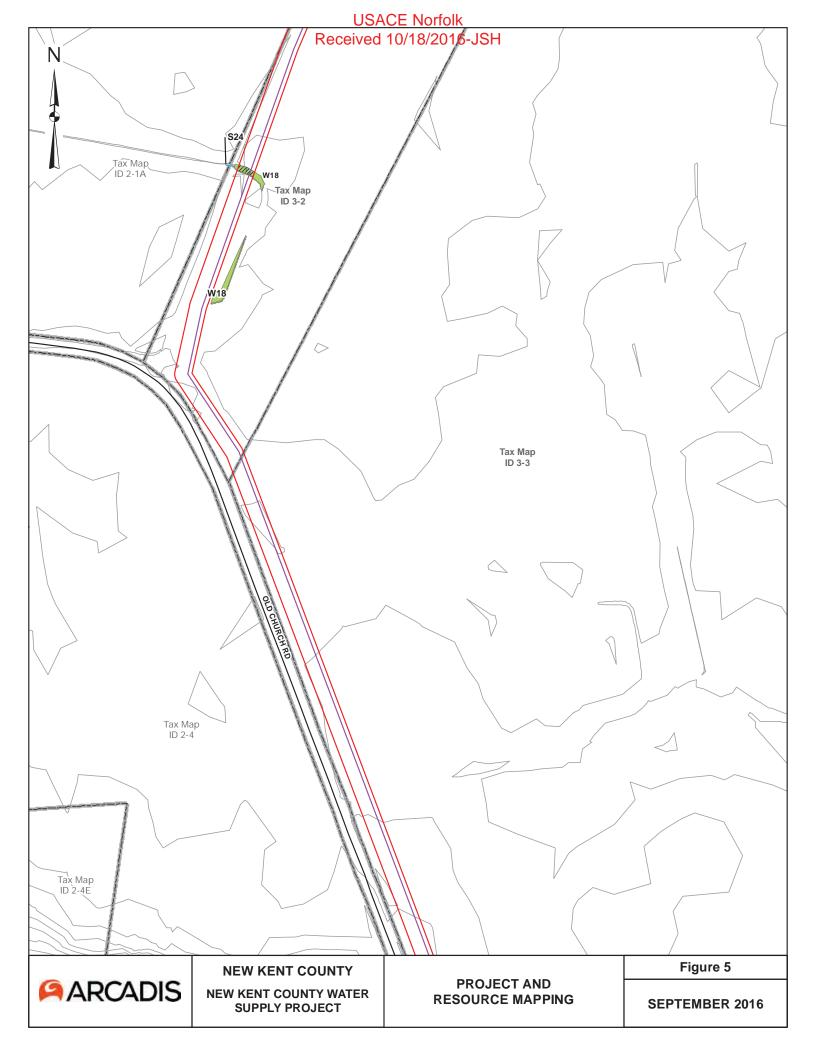
PROJECT AND RESOURCE MAPPING

Figure 1









USACE Norfolk eived 10/18/2016-JSH Tax Map ID 3-3 Tax Map Tax Map Tax Map ID-3-11A Tax Map Tax Map ID/2-4E< Tax Map ID 2-4E Tax Map ID 3-13 Figure 6 NEW KENT COUNTY **ARCADIS** PROJECT AND NEW KENT COUNTY WATER **RESOURCE MAPPING** SEPTEMBER 2016 SUPPLY PROJECT

USACE Norfolk Received 10/18/2016-JSH W14 OHW to OHW = 5' S20 Tax/Map ID/2-4A Tax Map ID 2-4B Tax Map ID 3-13 OHW to OHW = 2' Figure 7 **NEW KENT COUNTY ARCADIS** PROJECT AND NEW KENT COUNTY WATER **RESOURCE MAPPING** SEPTEMBER 2016 SUPPLY PROJECT

USACE Norfolk Received 10/18/2016-JSH iap ID 2-4 Tax Map ID 3-13 Tax Map Tax Máp ID 2-4B Tax Map ID-2-4D Tax Map



NEW KENT COUNTY

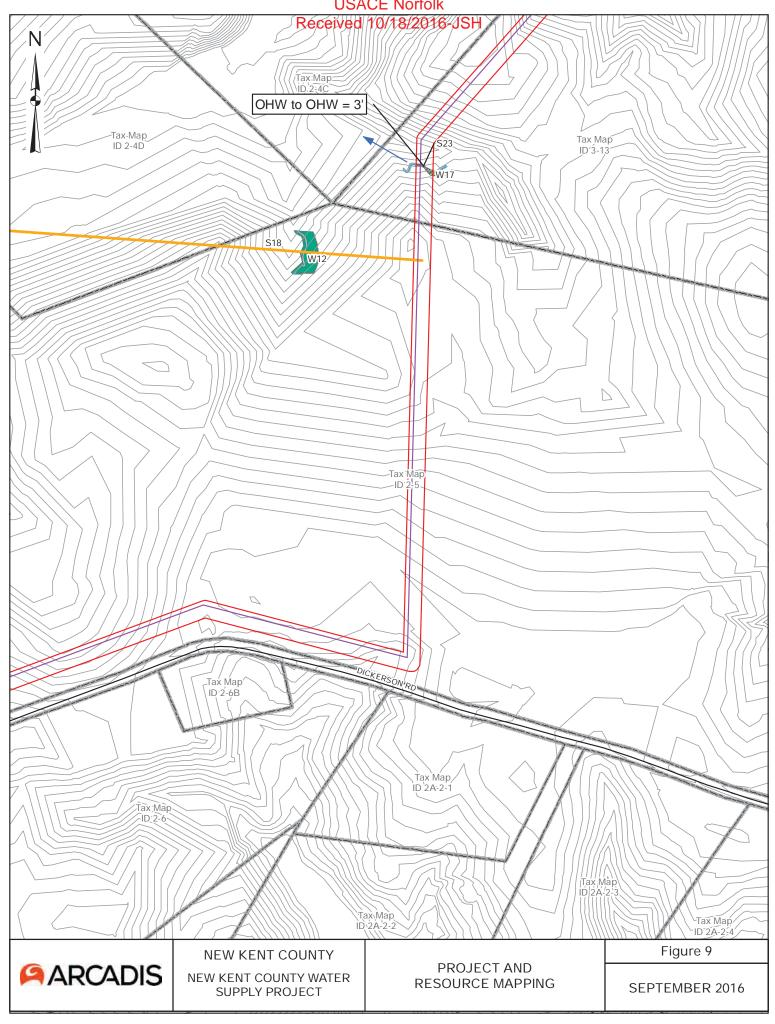
NEW KENT COUNTY WATER

SUPPLY PROJECT

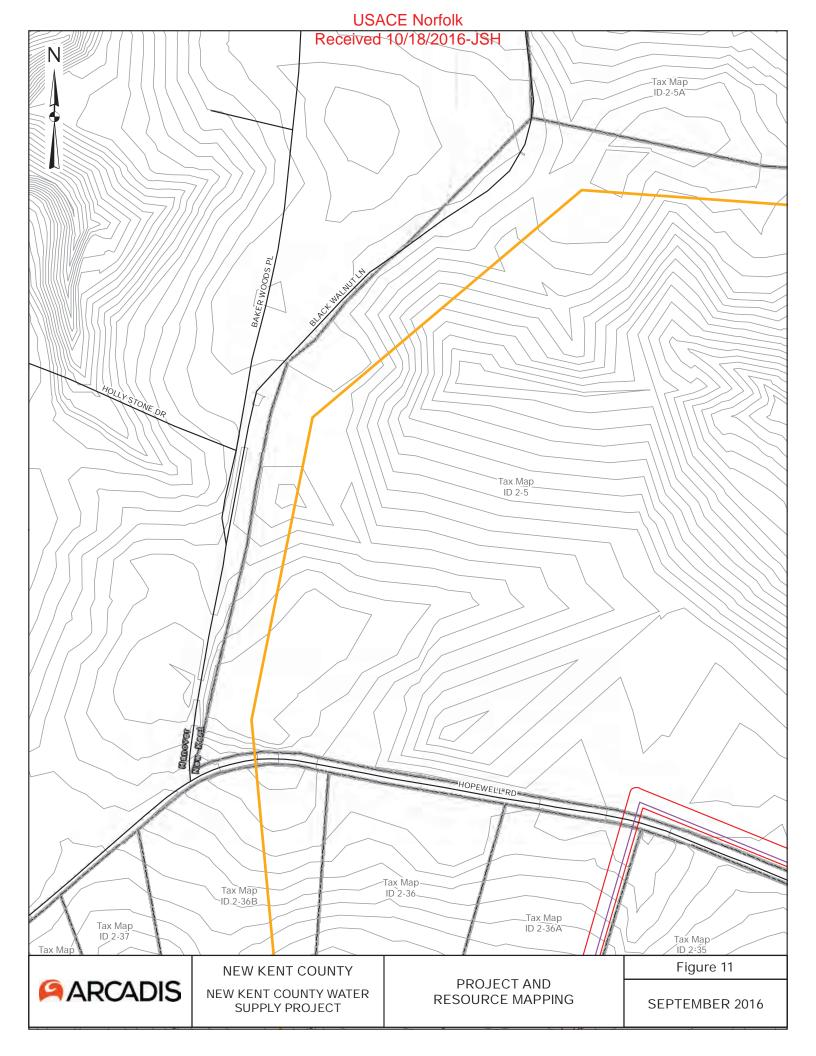
PROJECT AND RESOURCE MAPPING

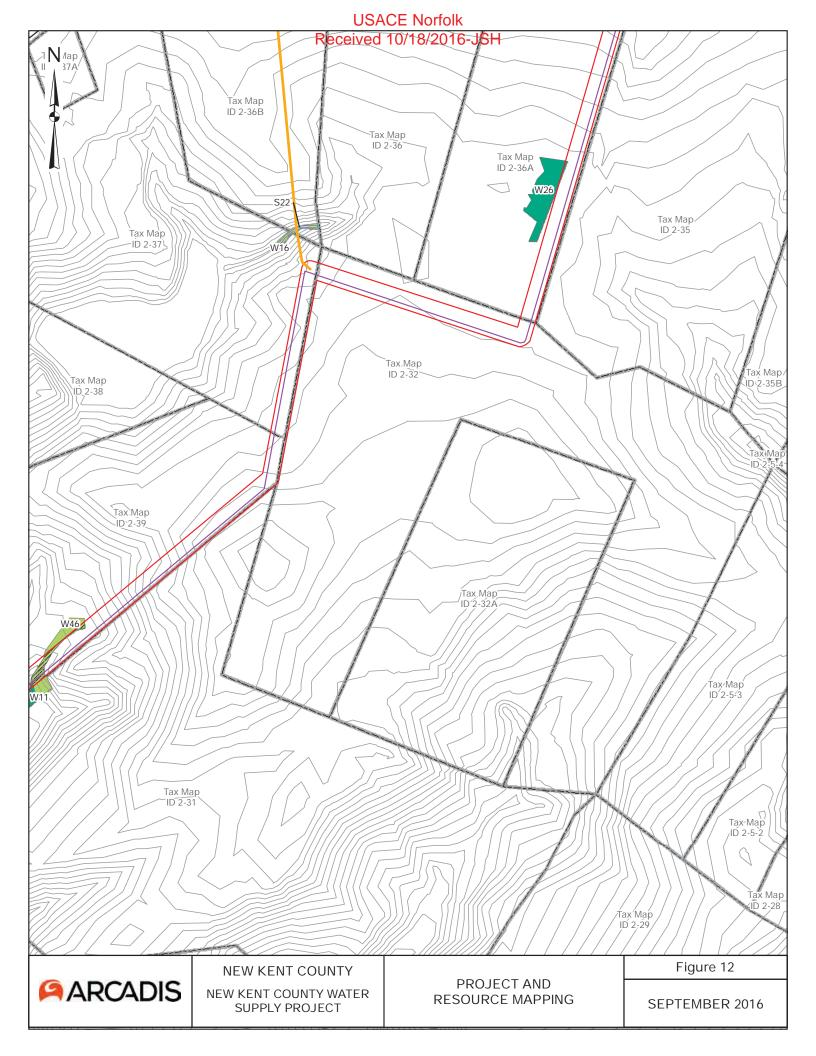
Figure 8

USACE Norfolk



USACE Norfolk Tax-Map ID 2-5A Tax Map W36 W13 Tax Map ID/2-5 HOPEWELL RD Tax-Map ID 2-6 Tax Map Figure 10 **NEW KENT COUNTY ARCADIS PROJECT AND NEW KENT COUNTY WATER RESOURCE MAPPING SEPTEMBER 2016 SUPPLY PROJECT**





USACE Norfolk Received 10/18/2016-JSH Tax Map ID 2-37A -HOPEWELL-RD-Map 43G Tax Map ID 2-42 Tax Map ID 2-37 /ID 2-41 Tax Map ID 2-41A Тах Мар ID 2-43F ID 2-38 Tax Map Тах Мар Tax Map ID.2-43C ID.2-43D Tax Map W46 Tax Map ID 2-39 OHW to OHW = 2'Tax Map ID 2-31 OHW to OHW = 3'Tax Map W10 OHW to OHW = 3'Figure 13 **NEW KENT COUNTY ARCADIS PROJECT AND NEW KENT COUNTY WATER RESOURCE MAPPING** SEPTEMBER 2016 SUPPLY PROJECT

USACE Norfolk Wig d 10/18/2016-JSH Tax Map ID -2-43E W10 OHW to OHW = 3'Tax Map/ Tax Map ID 2-43C Tax Map ID 2-43 Tax Map ID 2-43B Tax Map ID 9,72 Tax Map Tax Map ID 9-73 Figure 14 **NEW KENT COUNTY PROJECT AND**

ARCADIS

NEW KENT COUNTY WATER SUPPLY PROJECT

RESOURCE MAPPING

USACE Norfolk Received 10/18/2016-JSH Tax Map ID 2-44 Ťax Máp Tax Map ID₂-43A ID 2-44 Tax Map ID 2-43B Tax Map Tax Map ID, 2-45B Tax Map ID 2-45C Map ID 2-45E Tax Map ID 2-45D (ID 9-71 OHW to OHW = 4' Tax-Map Tax Map ID 9-72C Tax Map ID 9-72B Tax Map ID 9-11-1B Tax Map ID Tax Map ID 9-72D 9-11-1C Map ID 9-72A fax Map /ID 9-4B Tax Map ID 9-73G Tax Map ID 9-4A Táx/Máp ĮĎ,9-73 Tax Map ID,9-73E Tax Map Tax Map \ID_9-4 OHW to OHW = 2'Tax Map ID 9-5 OHW to OHW = 8'Tax Map Figure 15 **NEW KENT COUNTY PROJECT AND ARCADIS** NEW KENT COUNTY WATER **RESOURCE MAPPING** SEPTEMBER 2016 SUPPLY PROJECT

USACE Norfolk Received 10/18/2016-JS Tạx Mạp Tax-Map ID 9-6A Tax Map Tax Map ID 9-6. Tax Map -ID 9-1-6-Тах Мар ip 9-1-5 Гах:Мар ID 9-7 Tax Map ID 9-1-4 Tax Map Tax Map ID 9-1-3 \triangleleft Tax Map ID 9-1-2 Tax Map -ID-9-8A *COSBYMILLRD т́ах Мар Tàx·Map′ VID`9-8 / ID 9-1-1 Tax Map ID 9-8B Tax-Map ID 9-73A Tax Map ID 9-8C Tax Máp ID 9-74D Тах Мар ID 9-73C Táx Map -Tax Map ر <u>۱</u>۵٫9-9 ID 9-74B Tax Map/ ÍD 9-7,4 Å Tax Map (ID 9-75A Тах Мар ID 9-9B. -ID 9-74 Tax Map



NEW KENT COUNTY

NEW KENT COUNTY WATER
SUPPLY PROJECT

PROJECT AND RESOURCE MAPPING

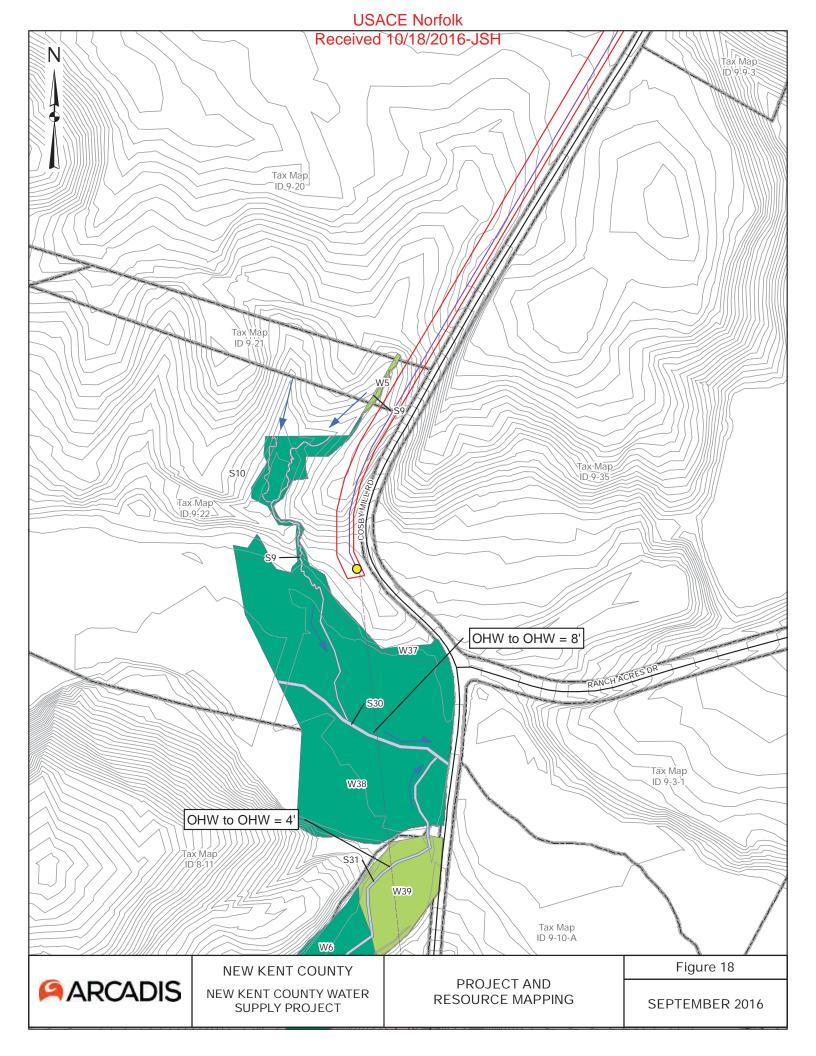
Figure 16

USACE Norfolk Received 10/18/2016-JSH Tax Map ID 9-75B Tax Map ID 9-9B Tax Map ID 9-11 Tax Map ID 9-9A Tax Map Tax Map ID 9-10 Tax 'Map' 'ID 9-9-1-Tax Map ID,9-20 Tax Map/ ID 9-9-3 Tax Map ID 9-35 Figure 17 **NEW KENT COUNTY**



NEW KENT COUNTY WATER SUPPLY PROJECT

PROJECT AND RESOURCE MAPPING

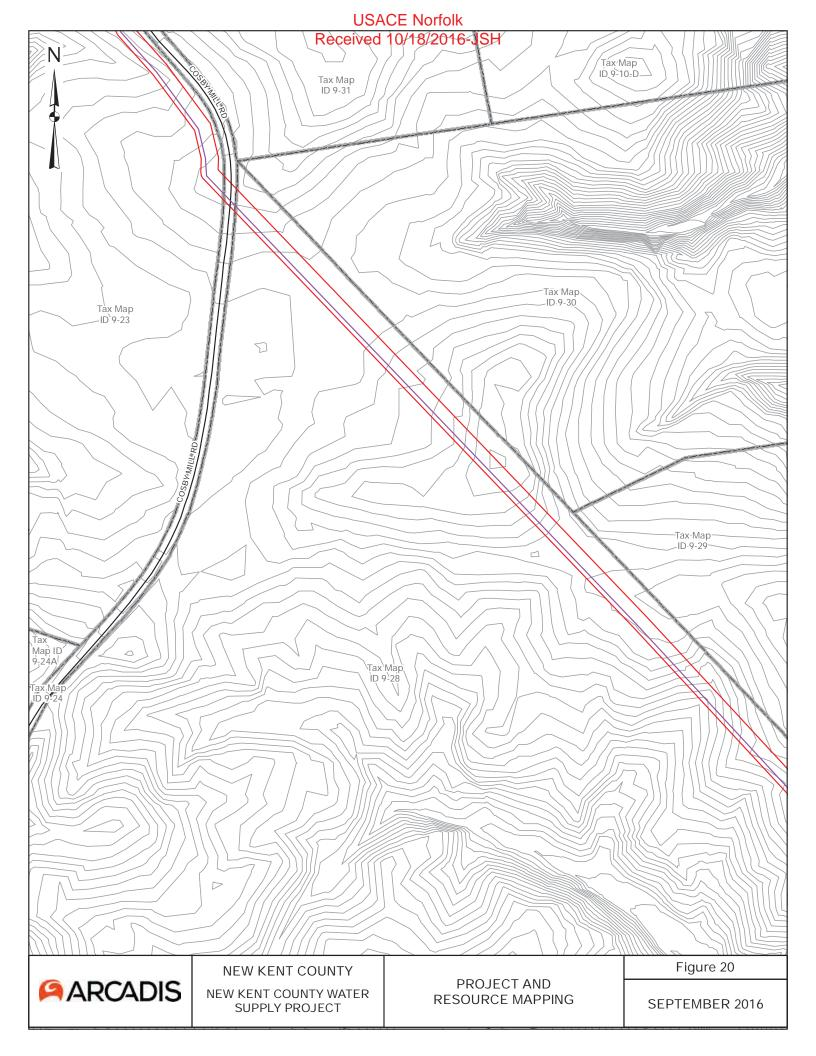


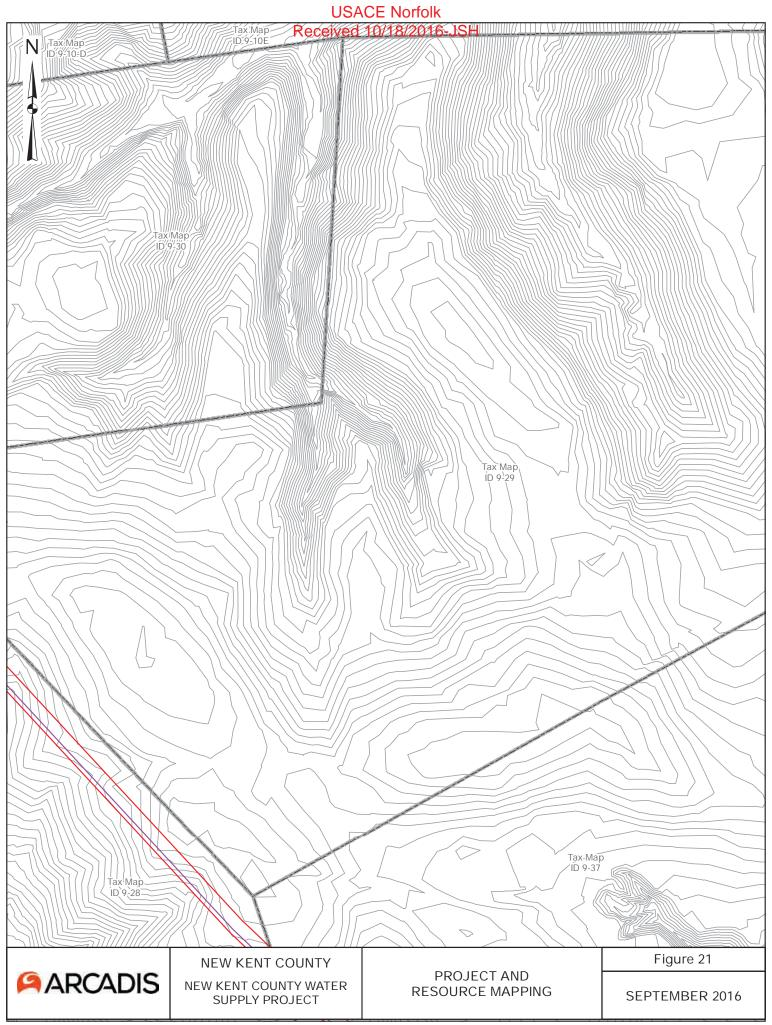
USACE Norfolk Received 10/18/4016-J\$H Tax Map ID 9-3-1 Tax Map ID 9-3-3 W6 Tax¹Map ID 9-3-4 Tax Map Tax Map ID 9-10-A _Tax Map--ID 9-10-B Tax Map ID Tax Map ID 9-10-C Tax Map ID 9-10-1A SKIVERS LN Tax Map Tax Map ID 9-10-D Tax Map \ID\9-31 Figure 19 **NEW KENT COUNTY** PROJECT AND

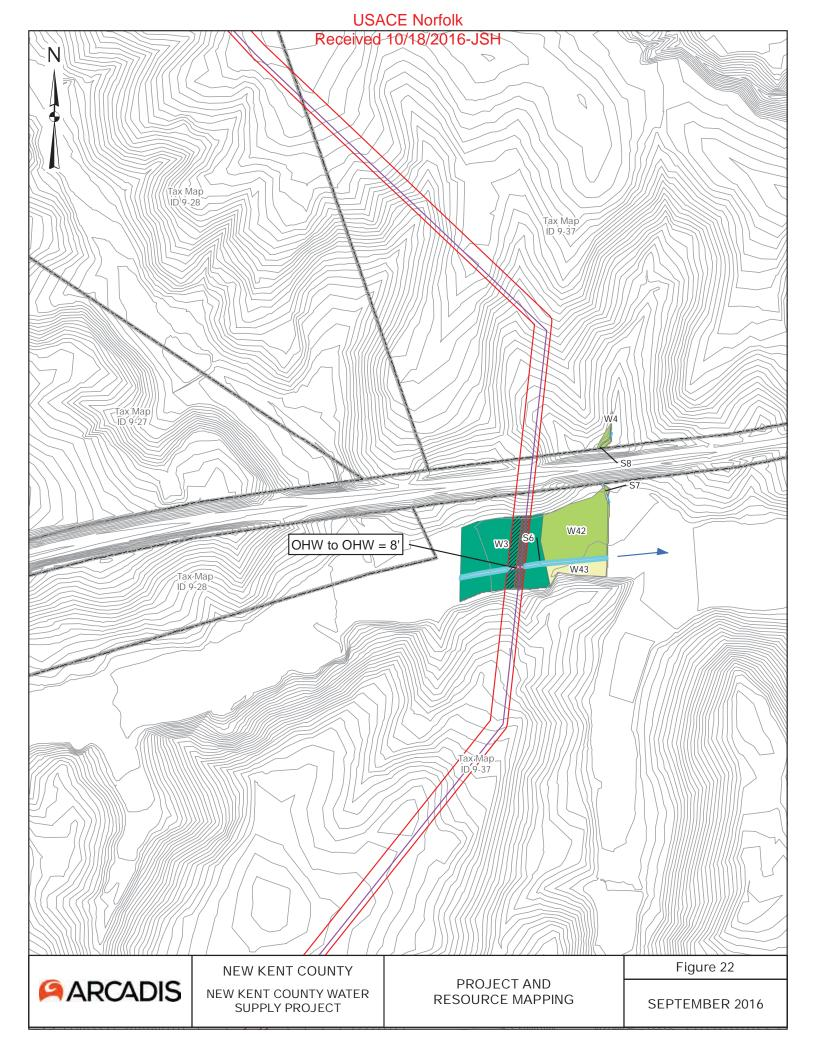


NEW KENT COUNTY WATER SUPPLY PROJECT

RESOURCE MAPPING







USACE Norfolk Received 10/18/2016-J/\$H/ Tax-Map 0 /Tax\Map ID/20-7C



NEW KENT COUNTY

NEW KENT COUNTY WATER

SUPPLY PROJECT

PROJECT AND RESOURCE MAPPING

Figure 23

USACE Norfolk -Tax Map. -ID.9-8-3 W40 W2 Tax Map ID 20-7C Tax Map ID 20-3 QUINTONIRD Tax Map Tax Map Figure 24 **NEW KENT COUNTY** ARCADIS PROJECT AND NEW KENT COUNTY WATER **RESOURCE MAPPING** SEPTEMBER 2016 SUPPLY PROJECT

